JULY 2017



Region 18 – State of Louisiana

Table of Contents

1.	769-775	/799-805 MHz Regional Plan for Region 18 (Louisiana)	
	1.1	Regional Chair	4
	1.2	Regional Vice-Chair	4
	1.3	Region 18 Description.	5
2.	Summar	ry of the Major Elements of Plan	
	2.1	Summary of the Major Elements of Plan	6
	2.2	Notification Process.	7
	2.3	Operations of the Regional Planning Committee	8
3.	Regiona	l Plan Administration	
	3.1	Region 18 Review Committee	9
	3.2	Procedure for Requesting Special Allotments	9
	3.3	Procedure for Frequency Coordination	12
	3.4	Allocation of Narrowband "General Use" Spectrum	12
	3.5	Low Power Channels	12
	3.6	Mobile Data	14
	3.7	Dispute Resolution – Intra-Regional	14
4.	Evaluati	on	
	4.1	Evaluation	15
5.	Coordin	ation with Adjacent Regions	
	5.1	Coordination with Adjacent Regions	16
	5.2	Dispute Resolution-Inter Regional	16
6.	System	Design/Efficiency Requirements	
	6.1	Interface Protection.	17
	6.2	Spectrum Efficiency Standards	16
	6.3	Orphaned Channels	18
	6.4	System Implementation	18
	6.5	Loading	19
		6.5.1 Loading Plan	19
		6.5.2 Loading Tables Voice Channels	19
		6.5.3 Traffic Loading Study Voice of Data Systems	19

7.	Interope	rability C	hannels	
	7.1	Introduc	tion	19
	7.2	Tactical	Channels	20
	7.3	Deploya	ble Systems	30
	7.4	Monitor	ing of Calling Channels	30
	7.5	Incident	Command System Standard	31
8	Future P	lanning		
	8.1	Database	e Maintenance	31
	8.2	Inter-Re	gional Dispute Resolution Procedure	31
	8.3	Amendn	nent Process	31
	8.4	Meeting	Announcement	31
A	pendices	3		
	App	endix A	Bylaws	34
	Appo	endix B	Region 18 Members Member List and Contact Information.	38
	App	endix C	Region 18 (Louisiana) Parishes	41
	App	endix D	Meetings: List of Attendees, Public Notices, and Proceedings	42
	Appo	endix E	700 MHz Interoperability Channel Nomenclature and Parameters	80
	Appendix F Appendix G		NCC 700 MHz Pre-Assignment Rules/Recommendations	83
			Region 18 - Louisiana Channel Allotments	98
	Appo	endix H	Inter-Regional Coordination Procedures and Dispute Resolution Agreements	112
	Appe	endix I	Channel Numbers and Channel Center Frequencies	
			Narrowband Segments of the 769-775 MHz and 799-805 MHz Bands	137

769-775/799-805 MHz Regional Plan for Region 18 (Louisiana)

This document is the Regional Plan for Region 18 (Louisiana) describing how the 769-775/799-805 MHz General Use frequencies will be allocated and implemented in the Region.

1.1 Regional Chair

Michael W. Musselman, Communications Officer St. George Fire Protection District 3773 Harding Blvd. Baton Rouge, LA 70807-5222

Phone: (225) 389-2057 Fax: (225) 389-2049

Email: mwmusselman@stgeorgefire.com

1.2 Regional Vice-Chair

William Vincent Lafayette Parish Communication District (Ret.) 300 Millcreek Rd. Lafayette, LA 70508

Phone: (337) 291-5060 Fax: (337) 291-5080

Email: billvincent@cox.net

Region 18 Description

1.1 Region 18 encompasses the entire state of Louisiana, consisting of 64 parishes. An alphabetical list of the individual parishes can be found listed in Appendix C.

Length x Width Louisiana is about 380 miles (612 kilometers) long and 130 miles

(209 kilometers) wide.

Geographic Center The geographic center of Louisiana is located in Avoyelles Parish,

3 miles (4.8 kilometers) SE of Marksville. Longitude: 92° 32.2'W

Latitude: 30° 58.1'N

Borders Louisiana is bordered by Arkansas on the north and the Gulf of

Mexico on the south. Mississippi borders Louisiana on the east and

Texas borders Louisiana on the west.

Total Area Louisiana covers 51,843 square miles (83,433 kilometers), making

it the 31st largest of the 50 states.

Land Area 43,566 square miles (70,112 kilometers) of Louisiana are land

areas.

Water Area 8,277 square miles (13,321 kilometers) of Louisiana are covered

by water.

Highest Point The highest point in Louisiana is Driskill Mountain at 535 feet

(163 meters) above sea level.

Lowest Point The lowest point in Louisiana is 8 feet (2.4 meters) below sea level

in New Orleans. This is the second lowest place in the country.

Mean Elevation The Mean Elevation of the state of Louisiana is only 100 feet (30.5)

meters) above sea level.

Major Rivers Atchafalaya River, Mississippi River, Ouachita River, Red River,

Sabine River

Major Lakes Calcasieu Lake, Catahoula Lake, Grand Lake, Lake Maurepas,

Lake Pontchartrain, Toledo Bend Reservoir, White Lake

Gulf of Mexico All coastal parishes jurisdiction includes out to three miles into the

Gulf of Mexico

Strategic Oil Reserves Louisiana is the site of several of the nation's strategic oil reserve

facilities

Louisiana Offshore Oil

Port (LOOP)

This national critical facility is in Lafourche Parish, Louisiana with

Operations in Galliano and the Gulf facility at Port Fourchon.

There are 834.94 miles (1343.7 kilometers) of "Primary" interstate highways and 57.72 miles (92.9 kilometers) of "Secondary" interstate highways (feeders or loops) for a total of 892.66 miles (1436.6 kilometers). These interstates pass through one or more major population areas listed below, with the exception of Terrebonne Parish.

The estimated population of Louisiana in 2014 is 4,649,676. http://quickfacts.census.gov/qfd/states/22000.html

864,445 or 18.6% of the State's population was in the Greater New Orleans area (Orleans, Jefferson, & St. Bernard parishes). 723,907 or 15.6% is in the Greater Baton Rouge area (East Baton Rouge, West Baton Rouge, Ascension, & Livingston parishes. 419,164 or 9% is north & east of the New Orleans & Baton Rouge areas (St. Tammany, Tangipahoa, & Washington parishes).

Rapides Parish, encompassing Alexandria, LA has a population of 132,488. Bossier Parish, encompassing Bossier City, LA has a population of 125,064. Caddo Parish, encompassing Shreveport, LA has a population of 252,603. Lafayette Parish, encompassing Lafayette, LA has a population of 235,644. Calcasieu Parish, encompassing Lake Charles, LA has a population of 197,204. Ouachita Parish, encompassing Monroe, LA has a population of 156,325. Terrebonne Parish, encompassing Houma, LA has a population of 113,328.

Louisiana is bordered to the west by Region 51 (Southeast Texas) and Region 40 (Northeast Texas), to the north by Region 4 (Arkansas), and to the east by Region 23 (Mississippi). The southern border of Louisiana is the Gulf of Mexico.

2.1 Summary of the Major Elements of the Plan

The major elements of this Plan follow the National Coordination Committee (NCC) guidelines. The major elements of this Plan are (1) the declaration that this is the Region 18 Plan, (2) that Region 18 encompasses the entire State of Louisiana, (3) the administration and operation of the Committee, (4) 700 MHz interoperability, (5) General Use spectrum management (6) allocation requests, (7) dispute resolution, (8) adjacent region coordination and (9) the appendices including channel allocations.

2.2 Notification Process

The 800 MHz NPSPAC Region 18 Chairperson, William R. Vincent acted as the 700 MHz Convener. A 700 MHz Regional Planning Committee meeting date was set for August 31, 2001. Notification to interested parties began sixty (60) days prior to the first meeting. Announcements indicating the date, time and location of the first meeting were sent by email to the FCC Wireless Telecommunications Bureau and, posted in the following industry periodicals: Association of Public Safety Communications Officials, Inc. magazine, Firehouse.com and the New Orleans *Times Picayune*. The Associations notified were as follows:

LA Association of Public-Safety Communications Officials Association of Public-Safety Communications Officials LA National Emergency Number Association Public Safety Wireless Network Forestry-Conservation Communications Association International Association of Chiefs of Police International Bridge Turnpike & Tunnel Association International Municipal Signal Association International Association of Fire Chiefs American National Red Cross American College of Emergency Physicians National Association of State EMS Directors Federal Emergency Management Agency US Conference of Mayors National Public Safety Telecommunications Council National Governors Association National Volunteer Fire Council Louisiana Public Safety Planning Advisory Committee Bureau of Indian Affairs 700 MHz Region 40 – Texas (Central & Northeast) 700 MHz Region 51 – Texas (East)

All subsequent meetings were sent to FCC and issued as a Public Notice. Meeting Notices were also sent to all attendees of the previous meetings as well as the Association of Public Safety Communications Officials for publication. Notices were also sent to all Native American Tribes within Louisiana and to non-governmental organizations involved in support of public safety. The meetings were publicized at meetings of the Louisiana Chapters of the Association of Public-Safety Communications Officials and the National Emergency Number Association.

2.3 Operations of the Regional Plan Committee

This committee will use *Simplified Parliamentary Procedures* to conduct meetings. This method allows for all members to have their voice heard. All decisions will be by clear consensus vote with each public safety agency in attendance having one (1) vote. Additional voting member considerations are listed in the Region 18 Bylaws, Appendix A. The meetings are open to all interested persons and public input time is provided for anyone to express a viewpoint or to have input to the regional planning process. Subcommittees may be formed as needed to work on specific issues. Any changes to the Regional Plan must be voted and approved by the full Regional Planning Committee. Participation in subcommittees is open to any member. The Chair of the Regional Planning Committee appoints each subcommittee Chair.

Regional Plan Administration

3.1 Region 18 Review Committee

Upon approval of this Plan by the FCC, a Region 18 Review Committee will be established as a subcommittee of the Region 18 Planning Committee from among its membership for the purposes of the initial review and processing of applications, for monitoring the implementation of those systems, for recommending modifications and amendments to the Plan, for performing any other duties assigned to it by the Plan, and for exercising general oversight of the Plan.

3.2 Procedure for Requesting Spectrum Allotments

A. Upon FCC approval of this Plan, Region 18 will announce to the Region that 700 MHz public safety channels are available in the Region and that channels have been assigned to pool allotments to parishes within the Region. All available methods will be used to notify public safety entities of channel availability in the Region. All requests will be considered on a first come, first served basis. Region 18 supports the National Coordination Committee Pre-Assignment Rules/Recommendations listed in Appendix F, and will use these guidelines as a template to determine if an application submitted to the Regional Planning Committee meets regional planning standards. applications must include a certification by the consulting engineer or other qualified person that the system will be engineered, built, and installed to operate within the parameters of the accompanying application, and that the application meets all requirements and is in compliance with the Region 18 Plan. It is recommended that applicants familiarize themselves with these requirements prior to submitting applications for Region 18 700 MHz public safety system implementation.

There shall be twelve filing windows per year corresponding to the calendar months. The first filing window shall be the first full calendar month after the date of FCC approval of this Plan. All applications received during the same calendar month shall be evaluated and prioritized together in accordance with the criteria outlined in Section 4.1.

In general and unless otherwise noted, the Region 18 Regional Planning Committee will adhere to the published National Coordination Committee Implementation Guidelines for 700 MHz Public Safety Regional Planning Committees.

B. When applying for new 700 MHz channels, the Regional Planning Committee encourages applicants to relinquish an amount of currently used spectrum ("give back channels") and make that spectrum again available for use within the region. This currently licensed spectrum may be in any public safety band. Agencies with existing licensed 800 MHz systems that are requesting 700 MHz channels for integrated 700/800 system expansion will not fall under this

requirement. In such a combined system however, all channels, 700 MHz and 800 MHz, will be considered in determining loading requirements. An agency may retain channels that are used for paging, telemetry, microwave or other functions wherein the 700 MHz spectrum does not meet the agency's need.

When an applicant submits a request for 700 MHz spectrum, a "Give Back Plan" should accompany the application. This Plan should show what frequencies would be vacated, a time line for the transition and what channels are being retained. If an existing channel is being retained for interoperability purposes, please identify that channel in the "Give Back Plan".

Frequency "give back" requirements shall hold true for regional systems where system constituents maintain discrete licenses for their own internal operations. In this case, constituent political subdivisions or agencies are required to participate in the "give back" plan. Should a political subdivision or agency act as host of a regional system, both the host agency and the constituent agencies must participate in the "give back" plan.

Frequencies used for non-voice critical infrastructure support functions [Supervisory Control and Data Acquisition (SCADA) systems] as well as frequencies that are used for interoperability with other regional, state or national agencies that rely on one certain frequency band for emergency operations, such as, but not limited to "Fire Mutual Aid (154.280 MHz) VFIRE21", or the "National Law Enforcement Emergency Channel (155.475 MHz) VLAW31" may be exempted as candidates for "give back". Frequencies used by an applicant for such purposes, as well as the specific use and a network/ system diagram, must be specified in supportive documentation supplied with the application to enable the consideration of any possible exemption.

Operational Fixed, or any frequency or radio sub-system used for fixed mode of operations to support the operation of another radio system shall be considered part of the give back along with the fundamental system being returned for reallocation. "Microwave" radio frequencies, or systems licensed within the "Microwave Public Safety Pool" (Radio Service Code "MW") shall be exempt from this requirement.

C. To request channels from Region 18, a complete printed application package with original signatures plus one complete application package copy must be submitted to: Chair, Louisiana Public Safety Planning Advisory Committee, 3773 Harding Blvd. Baton Rouge, LA 70807-5222. Applications will be considered received only at the time the printed original and printed copy is received. The applicant shall submit the application electronically to the CAPRAD database.

Exception to the requirement to submit the application to the CAPRAD database will be made by the Region if applicants have demonstrated a need for 700 MHz channels and cannot access the CAPRAD database.

The application must include:

- an FCC Form 601 or equivalent
- a description of the proposed system
- system implementation schedule
- loading plan
- a justification for the additional spectrum
- an interference prediction map using the current version of TIA/EIA TSB 88 guidelines
- maps showing all interference predicted in the proposed system
- documents indicating agency-funding commitments sufficient to fund the development of the proposed system(s)
- a list of 'give-back' channels if applicable.
- the certification required in 3.2 A.
- a statement notifying the Director of the Office of Homeland Security and Emergency Preparedness of the applicable parish(s) of the application.

With the submission of a showing proving, within the technical and administrative requirements of the Plan, that there are not sufficient state controlled frequencies (State License, and applicable interoperability allocations) for use or reuse to build out the State of Louisiana 700 Mhz. system within a particular parish, and that use of the system without infrastructure cost or user fees has been offered to local subscribers belonging to eligible entities with daily operations within that parish, the State of Louisiana shall be eligible to apply for and be licensed for frequencies under this Plan, under the same conditions and requirements applicable to all other eligible entities.

D. The Region 18 Review Committee will review the application and, if approved, submit it through the CAPRAD database, to the applicant's preferred FCC-certified frequency coordinator for processing. This process meets the requirements of Rule 90.176 (c).

The CAPRAD database will reflect the approved application and place the channels for the proposed system in "pre-license" status.

E. Allocation Disputes: An agency may protest a proposed system within 30 calendar days of the original distribution. Protests will only be considered if the allocation does not conform to plan criteria or objecting agency or the Chairperson can show harmful interference is likely based on the information submitted by the agency requesting the new allocation. If an agency with prelicensed/region approved co-channel or adjacent channel allocations objects to a proposed allocation due to concerns about potential interference, the objecting agency may request field tests be done to confirm or refute interference potential. The completion of these field tests will be required for Regional application approval. Coverage area service/interference contours of the proposed system(s) should meet values designated in Section 6.1 of this

document. Any costs associated with field tests or any other requirement to obtain Region 18 plan approval is the responsibility of the agency submitting application to Region 18.

The parties involved must resolve the allocation dispute and notify the Region Chair within 14 calendar days. If the parties involved cannot resolve the allocation dispute within that timeframe, then a special full Committee meeting will be scheduled to consider and vote on the protest. If approved, the application will be submitted through the CAPRAD database to the applicant's chosen FCC-certified frequency coordinator for processing.

Procedure for Frequency Coordination

3.3 Procedure for Frequency Coordination

Region 18 will adhere to the National Public Safety Telecommunications Council's (NPSTC) 700 MHz General Use channel sort as shown on the CAPRAD database for narrowband General Use channels. In the event that any parish frequency pool becomes inadequate, available channels from the pools(s) of adjoining parish(es) may be assigned if the technical requirements of this Plan and non-interference with other allocations within Region 18 and the adjoining regions can be maintained. Region 18 will participate in the CAPRAD database and keep the Regional Plan and current frequency allotment/allocation information on the database. If at any time a system is allocated channels within Region 18 and the system cannot be developed within the agreed upon guidelines (slow growth), the channels will be returned to the parish pool allotments they originated from and again be available to other agencies.

Allocation of Narrowband "General Use" Spectrum

3.4 Allocation of Narrowband "General Use" Spectrum

Region 18 will ensure that systems allocated 25 KHz channel blocks will utilize all of the channel and not "orphan" any portions of a system designated channel. (See Section 6.3)

Low Power Channels

3.5 Low Power Channels

A. The FCC in the 700 MHz band plan set aside channels 1 - 11 paired with 961 - 971 and 949 - 960 paired with 1909 - 1920 for low power use subject to Commission-approved Regional Planning Committee Regional Plans. Transmitter power must not exceed 2 watts (ERP).

This plan will allow aggregation of two 6.25 KHz channels for 12.5 kHz bandwidth. On scene temporary base and mobile relay stations are allowed (to the extent FCC rules allow) antenna height limit of 6.1 meter (20 feet)

AGL (Above Ground Level). However, users are encouraged to operate in simplex mode with the least practicable amount of power to reliably maintain communications whenever possible. Channels are intended for use in a wide variety of applications that may require digital modulation types as well. The use of EIA/ TIA-102, Project 25 Common Air Interface is required.

Simplex operations may occur on either the base or mobile channels. Users are cautioned to coordinate on scene use among all agencies involved, particularly when the use of repeaterized modes is possible at or in proximity to a common incident. Users should license multiple channels and be prepared to operate on alternate channels at any given operational area.

B. In the implementation of 700 MHz public safety spectrum throughout Region 18, there may be opportunities for increased channel reuse when developing radio systems for "campus" type operations. Examples of those who may capitalize on this opportunity include hospitals, stadiums, or places of public gathering, public universities, transit systems and ports. These channels do not enjoy the benefits of parishwide channels in that they are not cleared for usage over a wide area. In many instances, facilities require a smaller or more specific geographical coverage area than assumed in the initial channel packing plan and may be able to be reused more efficiently. These "campus" type systems also, in many cases, require in-building or confined space/ tunnel radio coverage or communications along a linear pathway, such as a maintenance or right of way. Public safety channels can be allotted to this type operation in a region and can lead to effective system development, along with increased spectral efficiency, if power levels and Area of Protection (AOP) of the area are taken into account in system planning. These parameters must be established appropriate to the area of coverage. In order to facilitate this effective method of system implementation, channels may be identified in certain areas of Region 18 that may be utilized in a smaller service area. These channels are not eligible to be utilized throughout the parish and the following criteria must be adhered to when requesting channels from Region 18 for operations of this type:

The 50dBu service contour of the proposed system must not exceed an area more than 2 miles from the proposed service area. When this 2-mile distance extends to an adjacent region, the applicant must obtain concurrence from the adjacent region. Reduced external antenna height, along with reduced ERP, directional antennae, distributed antenna systems, radiating "leaky coax," are all tools that should be utilized in the development of these type systems. Region 18 will ensure the development of these types of systems will in no way interfere with cochannel or adjacent channel users within Region 18 or Region 18's adjacent regions. The Chairperson, or a majority of the members of the region, has the authority to request and require engineering studies from the applicant that indicate no harmful interference will be introduced to

any co-channel or adjacent channel existing user prior to application approval. For 25 kHz co-channel assignments, the 50dBu service contour of the proposed stations will be allowed to extend beyond the defined service area for a distance no greater than 2 miles. An adjacent/alternate 25 kHz channel shall be allowed to have its 60 dB μ (50,50) contour touch, but not overlap the 40dB μ service (50,50) contour of an adjacent/alternate system being protected. Evaluations should be made in both directions to ensure compliance. The approval of systems utilizing parish low power channels are subject to approval of the Regional Planning Committee.

Data

3.6 Mobile Data

Spectrum may be assigned for mobile data use in accordance with the FCC regulations in effect at the time the application is received.

Dispute Resolution – Intra-Regional

3.7 Dispute Resolution – Intra-Regional

In the event an agency disputes the implementation of this plan, the agency must notify the Chair of the dispute in writing. This section does not apply to protests over new spectrum allocations. The Chair will attempt to resolve the dispute on an informal basis. If a party to the dispute employs the Chair, then the Vice-Chair will attempt resolution. In such cases, the Chair shall be deemed to have a conflict of interest and will be precluded from voting on such matters. If after 30 days the dispute is not resolved, the Chair (or Vice Chair) will appoint a Dispute Resolution Committee consisting of at least five members from Region 18. That committee will select a Chair to head the committee.

The Regional Plan Chair (or Vice Chair) will represent the Region in presentations to the Dispute Resolution Committee. The Committee will hear input from the disputing agency, any effected agencies, and the Region Chair or Vice-Chair. The Committee will then meet in executive session to prepare a recommendation to resolve the dispute. Should this recommendation not be acceptable to the disputing agency/agencies, the dispute and all written documentation from the dispute will be forwarded to the National Regional Planning Oversight Committee for review. As a last resort, the dispute will be forwarded to the Federal Communications Commission for final resolution.

4. Evaluation

4.1 In addition to assuring that every application meets the minimum requirements, each application will be evaluated and prioritized in accordance with a filing window concept in order to provide for evaluation of all applications for the available spectrum within the same time frame.

The application will be reviewed for completeness and compliance with the Plan. If it is not complete and/or does not comply with the Plan, the submitting person will be notified to correct, comply with requirements, provide any additional information required, etc., and to re-submit. Resubmitted applications do not retain their place in the processing line, and when received, will be considered as new applications.

There shall be twelve filing windows per year corresponding to the calendar months. The first filing window shall be the first full calendar month after the date of FCC approval of this Plan. All applications received during the same calendar month shall be evaluated and prioritized together in accordance with the following criteria:

In the event that spectrum allocation requests conflict and cannot all be accommodated, the following matrix will be used to determine priority for allotment. This matrix will only be used if two or more requests are received in the same filing window for the same channels. Otherwise, the first come first served procedure of Section 3.2 will be used.

- Priority is given to users fundamentally involved with the protection of Life and Property (15 points maximum)
- Priority is given to multi-agency systems that promote multi-agency, inter-discipline interoperable communications. These systems can be either a group of separate departments within a large agency or groups of agencies operating together under a large blanket agency, or a combination of both. (25 points maximum)
- Documentation of proposed funding to construct the system using these 700 MHz frequencies must be available and accompany the original spectrum request. (25 points maximum)
- The submission of some form of proof of financial commitment, accompanied by a RFP (Request for Proposal) outlining the design of the proposed system and detailing the development of the requested channels will be required to be submitted to the Regional Planning Committee prior to approval. (35 points maximum)

If there are more applicants than frequencies available for a given area, the above criteria will be used to grade each application. The application scoring the highest number of points will have priority.

Coordination with Adjacent Regions

5. 1 Coordination with Adjacent Regions

The regions adjacent to Region 18 are listed below:

Region 4, Arkansas

Region 23, Mississippi

Region 40, Texas (Central & Northeast)

Region 51, Texas – East

Region 18 has coordinated allotments with and received concurrence from all bordering Regions by providing copies of the Region 18 Plan (including channel allotments) to each adjacent Region by emailing a copy of the plan to the adjacent Region's Chairperson.

5. 2 Dispute Resolution Inter-Regional

Region 18 has negotiated inter-regional dispute resolution agreements with all four adjacent regions. Appendix H contains the signed Inter-Regional Dispute Resolution Agreements from each adjacent region.

System Design / Efficiency Requirements

Interference Protection

6.1 Interference Protection

The frequency allotment list will be based on an assumption that systems will be engineered on an interference limited basis, not a noise floor limited basis. Agencies are expected to design their systems for maximum signal levels within their coverage area and minimum levels in the coverage area of other co-channel users. Coverage area is normally the geographical boundaries of the agency(s) served plus a three to five mile area beyond.

Systems should be designed for minimum signal strength of 40 dB μ in the system coverage area while minimizing signal power out of the coverage area. TIA/EIA TSB88-B (or latest version) will be used to determine harmful interference assuming 40 dB μ , or greater, signal in all systems coverage areas. This may require patterned antennas and extra sites compared to a design that assumes noise floor limited coverage. Region 18 complies with National Coordination Committee recommendations listed in Appendix K of the Regional Planning Committee Guidelines published by the National Coordination Committee (NCC).

Spectrum Efficiency Standards

6.2 Spectrum Efficiency Standards

Initial allotments will be made on the basis of 25 kHz channels. To maximize spectrum utilization, prudent engineering practices and receivers of the highest quality must be used in all systems. Given a choice of radios to choose from in a given technology family, agencies should use the units with the best specifications. This Plan will not protect agencies from interference if their systems are under-constructed (ie; areas with the established service area having minimum signal strength below 40 dBu), or the systems utilize low quality receivers. The applicants implementation of prudent engineering practices will be encouraged by the Regional Planning Committee at all times.

Region 18 encourages small agencies to partner with other agencies in multiagency statewide or regional systems as they promote spectrum efficiency and both small and large agency capacity needs can be met. Loading criteria can also be achieved in multi-agency systems that will allow greater throughput for all agencies involved than that which could be achieved individually.

This Plan requires that entities with minimal requirements join together on a single system whenever feasible and that applicants participate cooperatively in larger, more efficient trunked systems whenever their needs can be met by such a system. Accordingly, applicants are encouraged to plan cooperative systems so as to minimize the total number of frequencies needed by all eligible public safety and special emergency entities in the area. Each applicant is required to submit complete justification for the system design and number of channels that they are requesting.

Entities desiring to operate in the 700 MHz public safety spectrum within Region 18 are encouraged to join the Louisiana 700 MHz P25 statewide system, or a regional system that is fully integrated into the Louisiana 700 MHz P25 statewide system (the system of systems concept). In any case, all subscriber units shall be fully interoperable in the Louisiana 700 MHz P25 statewide system in accordance with the State of Louisiana State Tactical Interoperability Communications Plan and the applicable regions' Tactical Interoperability Communications Plan.

The maximum number of channels that may be licensed to an applicant for conventional mode operation is six. Trunking is required for licensees requiring more that six 6.25 kHz; three 12.5 kHz channels; or two 25 kHz channels. Implementation of trunking is important not only to ensure that near-term use is accommodated, but also to provide for growth and to preserve opportunities for other potential users. Exceptions will be considered by the Region 18 Review Committee and then the FCC upon request. Exceptions will be considered by the Region 18 Review Committee only when a substantial showing is made that alternative technology would be at least as efficient as trunking or that trunking will not meet operational requirements. Exceptions will not be granted routinely however, and

convincing evidence why trunking is unacceptable must be presented in support of any request for exception.

6.3 Orphaned Channels

The narrowband pool allotments within Region 18 will have a channel bandwidth of 25 kHz. These 25 kHz allotments have been characterized as technology neutral and flexible enough to accommodate multiple technologies utilizing multiple bandwidths. If agencies choose a technology that requires less than 25 kHz channel bandwidth for their system, there is the potential for residual, orphaned channels of 6.25 kHz or 12.5 kHz bandwidth immediately adjacent to the assigned channel within a given parish area.

An orphaned channel may be used at another location within the parish area where it was originally approved, if it meets co and adjacent channel interference criteria. Region 18 will utilize "parish areas" as guidelines for channel implementation with the area of Region 18. The definition of "parish area" in this plan is the geographical/political boundaries of a given parish, plus a distance of up to 10 miles outside of the parish.

If the channel, or a portion of a channel, is being moved into a "parish area" that is within 30 miles of an adjacent Region, Region 18 will receive concurrence from the affected Region. By extending the "parish area" by a designated distance, it is anticipated this will increase the possibility that orphaned channel remainders will still be able to be utilized within the "parish area", and reduce the potential for channel remainders to be forced to lay dormant. These movements will be documented on the CAPRAD database.

When in the best interest of public safety communications and efficient spectrum use within the Region, the Region 18 Review Committee shall have the authority to move orphaned channel allotments, and/or co-/adjacent-channel allotments affected by the movement of orphan channels, within its "parish areas", which are defined above. This is to retain spectrum efficiency and/or minimize co-channel or adjacent channel interference between existing allotments within the Region utilizing disparate bandwidths and technologies.

System Implementation

6.4 System Implementation

All applicants are required to submit a system implementation schedule as a part of their application package.

Implementation of systems will adhere to guidelines in FCC rules. An Agency may file a request with the Regional Chairperson for an extension of time to implement. The request should include all details describing why the agency has not implemented and a new implementation schedule. If necessary, the Regional Chairperson will call a special meeting to determine if

the allotment should be extended or if the agency should reapply to the committee for another allotment.

6.5 Loading

6.5.1 All applicants are required to submit a detailed loading plan as a part of their application package.

6.5.2 Loading Tables Voice Channels

EMER	GENCY	NON-EMERGENCY		
CHANNELS	UNITS/CHANNEL	CHANNELS	UNITS/CHANNEL	
1 - 5	70	1 - 5	80	
6 - 10	75	6 - 10	90	
11 - 15	80	11 - 15	105	
16 - 20	85	16 - 20	120	

Agencies requesting additional frequencies must show loading of 100 percent or greater on their existing system. Should a demand for frequencies exist after assignable frequencies become exhausted, any system having frequencies assigned under this Plan four or more years previously and not loaded to at least seventy percent will lose operating authority on several frequencies to bring the system into compliance with the 70 percent loading standard. Frequencies lost in this manner will be reallocated to other agencies to help satisfy the demand for additional frequencies.

6.5.3 Traffic Loading Study Voice or Data Systems

Justification for adding frequencies, or retaining existing frequencies, may be provided by a traffic loading study instead of loading by number of transmitters per channel. It will be the responsibility of the requesting agency to provide a verifiable study showing sufficient airtime usage to merit additional frequencies. A showing of airtime usage, excluding telephone interconnect air time, during the peak busy hour greater than 70 percent per channel on three consecutive days will be required to satisfy loading criteria.

Interoperability Channels

7. Interoperability Channels

7.1 Introduction

The ability for agencies to effectively respond to mutual aid requests directly depends on their ability to communicate with each other. Louisiana is subject to many natural disasters and contains regions and facilities which may be susceptible to a man-made disaster or weapons of mass destruction attack.

Mutual aid should be encouraged among agencies. This Plan seeks to facilitate the communications necessary for effective mutual aid.

The administration of the 700 MHz interoperability channels is the responsibility of the State of Louisiana Governor's Office of Homeland Security and Emergency Preparedness (GOHSEP). If at any time both the State and the Region 18 Planning Committee agree to do so, then the Region 18 Planning Committee may assume this role and notify the FCC in writing of the change in administrative duties. See the NCC/NPSTC List of 700 MHz Interoperability Channels in Appendix E.

7.2 Tactical Channels

All mobile and portable units operating under this Plan and utilizing 700 MHz channels must be programmed for the interoperability channels as specified in the State of Louisiana GOHSEP Interoperable Channels and Talkgroups Policy as follows:

All 700 MHz radio subscriber units operating under the Louisiana State license or licensed under the Region 18 Plan are required to have the following 700 MHz. and 800 MHz. talkgroups/channels programmed:

To provide interoperability with public safety units from throughout the State and Nation, all such 700 MHz. subscriber radios shall be equipped to operate on all of the NPSPAC 800 MHz conventional mutual aid channels in analog mode as follows:

NATIONWIDE 800 MHz. BAND PUBLIC SAFETY INTEROPERABILITY CHANNELS

DESIGNATOR (POST- REBANDING)	DESIGNATOR (PRE- REBANDING)	USE	MOBILE/PORTABLE TRANSMIT FREQUENCY	MOBILE/PORTABLE RECEIVE FREQUENCY	CTCSS (TONE SQUELCH) FREQUENCY
8CALL90	ICALL	CALLING, ESTABLISHING CONTACT ONLY IN REPEATER NETWORKS	821.0125 MHz.	866.0125 MHz.	156.7 Hz.
8TAC91	ITAC1	TACTICAL REPEATER	821.5125 MHz.	866.5125 MHz.	156.7 Hz.
8TAC92	ITAC2	TACTICAL REPEATER	822.0125 MHz.	867.0125 MHz.	156.7 Hz.
8TAC93	ITAC3	TACTICAL REPEATER	822.5125 MHz.	867.5125 MHz.	156.7 Hz.
8TAC94	ITAC4	TACTICAL REPEATER	823.0125 MHz.	868.0125 MHz.	156.7 Hz.
8CALL90D	ICALLD	CALLING, ESTABLISHING CONTACT ONLY IN SIMPLEX NETWORKS	866.0125 MHz.	866.0125 MHz.	156.7 Hz.
8TAC91D	ITAC1D	TACTICAL SIMPLEX	866.5125 MHz.	866.5125 MHz.	156.7 Hz.
8TAC92D	ITAC2D	TACTICAL SIMPLEX	867.0125 MHz.	867.0125 MHz.	156.7 Hz.
8TAC93D	ITAC3D	TACTICAL SIMPLEX	867.5125 MHz.	867.5125 MHz.	156.7 Hz.
8TAC94D	ITAC4D	TACTICAL SIMPLEX	868.0125 MHz.	868.0125 MHz.	156.7 Hz.

NOTE: POST-REBANDING FREQUENCIES ARE 15 MHz. LOWER THAN THOSE SHOWN.

All such 700 MHz. subscriber radios shall be equipped with the following talkgroups for operation in the statewide P25 700 MHz system:

```
*STATE-1
```

- *STATE-2
- *STATE-3
- *STATE-4
- *INTEROP-1
- *INTEROP-2
- *INTEROP-3
- *INTEROP-4
- *INTEROP-5
- *INTEROP-6
- *INTEROP-7
- *INTEROP-8
- *INTEROR O
- *INTEROP-9
- *INTEROP-10
- *R1-COORDCALL
- *R1-COORDTK-1
- *R1-COORDTK-2
- *R1-BOLO (LAW ENFORCEMENT RADIOS ONLY)
- *R1-TACTICAL (LAW ENFORCEMENT RADIOS ONLY)
- *R2-COORDCALL
- *R2-COORDTK-1
- *R2-COORDTK-2
- *R2-BOLO (LAW ENFORCEMENT RADIOS ONLY)
- *R2-TACTICAL (LAW ENFORCEMENT RADIOS ONLY)
- *R3-COORDCALL
- *R3-COORDTK-1
- *R3-COORDTK-2
- *R3-BOLO (LAW ENFORCEMENT RADIOS ONLY)
- *R3-TACTICAL (LAW ENFORCEMENT RADIOS ONLY)
- *R4-COORDCALL
- *R4-COORDTK-1
- *R4-COORDTK-2
- *R4-BOLO (LAW ENFORCEMENT RADIOS ONLY)
- *R4-TACTICAL (LAW ENFORCEMENT RADIOS ONLY)
- *R5-COORDCALL
- *R5-COORDTK-1
- *R5-COORDTK-2
- *R5-BOLO (LAW ENFORCEMENT RADIOS ONLY)
- *R5-TACTICAL (LAW ENFORCEMENT RADIOS ONLY)
- *R6-COORDCALL
- *R6-COORDTK-1
- *R6-COORDTK-2
- *R6-BOLO (LAW ENFORCEMENT RADIOS ONLY)
- *R6-TACTICAL (LAW ENFORCEMENT RADIOS ONLY)
- *R7-COORDCALL
- *R7-COORDTK-1

- *R7-COORDTK-2
- *R7-BOLO (LAW ENFORCEMENT RADIOS ONLY)
- *R7-TACTICAL (LAW ENFORCEMENT RADIOS ONLY)
- *R8-COORDCALL
- *R8-COORDTK-1
- *R8-COORDTK-2
- *R8-BOLO (LAW ENFORCEMENT RADIOS ONLY)
- *R8-TACTICAL (LAW ENFORCEMENT RADIOS ONLY)
- *R9-COORDCALL
- *R9-COORDTK-1
- *R9-COORDTK-2
- *R9-BOLO (LAW ENFORCEMENT RADIOS ONLY)
- *R9-TACTICAL (LAW ENFORCEMENT RADIOS ONLY)

In addition, all such 700 MHz. subscriber radios of agencies based in Region 1 only shall be equipped with the following talkgroups for operation in the statewide P25 700 MHz. system:

- *JEFFERSON 1
- *JEFFERSON 2
- *JEFFERSON 3
- *JEFFERSON 4
- *ORLEANS 1
- *ORLEANS 2
- *ORLEANS 3
- *ORLEANS 4
- *PLAQUEMINES 1
- *PLAQUEMINES 2
- *PLAQUEMINES 3
- *PLAQUEMINES 4
- *ST. BERNARD 1
- *ST. BERNARD 2
- *ST. BERNARD 3
- *ST. BERNARD 4

Those of agencies based in Region 2 only shall have:

- *ASCENSION 1
- *ASCENSION 2
- *ASCENSION 3
- *ASCENSION 4
- *EAST BATON ROUGE 1
- *EAST BATON ROUGE 2
- *EAST BATON ROUGE 3
- *EAST BATON ROUGE 4
- *EAST FELICIANA 1
- *EAST FELICIANA 2
- *EAST FELICIANA 3
- *EAST FELICIANA 4
- *IBERVILLE 1
- *IBERVILLE 2
- *IBERVILLE 3
- *IBERVILLE 4

```
*LIVINGSTON – 1
```

- *LIVINGSTON 2
- *LIVINGSTON 3
- *LIVINGSTON 4
- *POINTE COUPEE 1
- *POINTE COUPEE 2
- *POINTE COUPEE 3
- *POINTE COUPEE 4
- *WEST BATON ROUGE 1
- *WEST BATON ROUGE 2
- *WEST BATON ROUGE 3
- *WEST BATON ROUGE 4
- *WEST FELICIANA 1
- *WEST FELICIANA 2
- *WEST FELICIANA 3
- *WEST FELICIANA 4

Those of agencies based in Region 3 only shall have:

- *ASSUMPTION 1
- *ASSUMPTION 2
- *ASSUMPTION 3
- *ASSUMPTION 4
- *LAFOURCHE 1
- *LAFOURCHE 2
- *LAFOURCHE 3
- *LAFOURCHE 4
- *ST. CHARLES 1
- *ST. CHARLES 2
- *ST. CHARLES 3
- *ST. CHARLES 4
- *ST. JAMES 1
- *ST. JAMES -2
- *ST. JAMES -3
- *ST. JAMES -4
- *ST. JOHN THE BAPTIST 1
- *ST. JOHN THE BAPTIST 2
- *ST. JOHN THE BAPTIST 3
- *ST. JOHN THE BAPTIST 4
- *TERREBONNE 1
- *TERREBONNE 2
- *TERREBONNE 3
- *TERREBONNE 4

Those of agencies based in Region 4 only shall have:

- *ACADIA 1
- *ACADIA 2
- *ACADIA 3
- *ACADIA 4
- *EVANGELINE 1
- *EVANGELINE 2
- *EVANGELINE 3

```
*EVANGELINE – 4
```

- *IBERIA 1
- *IBERIA 2
- *IBERIA 3
- *IBERIA 4
- *LAFAYETTE 1
- *LAFAYETTE 2
- *LAFAYETTE 3
- *LAFAYETTE 4
- *ST. LANDRY 1
- *ST. LANDRY 2
- *ST. LANDRY 3
- *ST. LANDRY 4
- *ST. MARTIN 1
- *ST. MARTIN 2
- *ST. MARTIN 3
- *ST. MARTIN 4
- *ST. MARY 1
- *ST. MARY 2
- *ST. MARY 3
- *ST. MARY 4
- *VERMILION 1
- *VERMILION 2
- *VERMILION 3
- *VERMILION 4

Those of agencies based in Region 5 only shall have:

- *ALLEN 1
- *ALLEN 2
- *ALLEN 3
- *ALLEN 4
- *BEAUREGARD 1
- *BEAUREGARD 2
- *BEAUREGARD 3
- *BEAUREGARD 4
- *CALCASIEU 1
- *CALCASIEU 2
- *CALCASIEU 3
- *CALCASIEU-4
- *CAMERON 1
- *CAMERON 2
- *CAMERON 3
- *CAMERON 4
- *JEFFERSON DAVIS 1
- *JEFFERSON DAVIS 2
- *JEFFERSON DAVIS 3
- *JEFFERSON DAVIS 4

Those of agencies based in Region 6 only shall have:

- *AVOYELLES 1
- *AVOYELLES 2

- *AVOYELLES 3
- *AVOYELLES 4
- *CATAHOULA 1
- *CATAHOULA 2
- *CATAHOULA 3
- *CATAHOULA 4
- *CONCORDIA 1
- *CONCORDIA 2
- *CONCORDIA 3
- *CONCORDIA 4
- *GRANT 1
- *GRANT 2
- *GRANT 3
- *GRANT 4
- *LA SALLE 1
- *LA SALLE 2
- *LA SALLE 3
- *LA SALLE 4
- *NATCHITCOHES 1
- *NATCHITCOHES 2
- *NATCHITCOHES 3
- *NATCHITCOHES 4
- *RAPIDES 1
- *RAPIDES 2
- *RAPIDES 3
- *RAPIDES 4
- *SABINE 1
- *SABINE 2
- *SABINE 3
- *SABINE 4
- *VERNON 1
- *VERNON 2
- *VERNON 3
- *VERNON-4
- *WINN 1
- *WINN 2
- *WINN 3
- *WINN 4

Those of agencies based in Region 7 only shall have:

- *BIENVILLE 1
- *BIENVILLE 2
- *BIENVILLE 3
- *BIENVILLE 4
- *BOSSIER 1
- *BOSSIER 2
- *BOSSIER 3
- *BOSSIER 4
- *CADDO 1
- *CADDO 2

- *CADDO 3
- *CADDO 4
- *CLAIBORNE 1
- *CLAIBORNE 2
- *CLAIBORNE 3
- *CLAIBORNE 4
- *DE SOTO 1
- *DE SOTO 2
- *DE SOTO -3
- *DE SOTO 4
- *RED RIVER 1
- *RED RIVER 2
- *RED RIVER 3
- *RED RIVER 4
- *WEBSTER 1
- *WEBSTER 2
- *WEBSTER 3
- *WEBSTER 4

Those of agencies based in Region 8 only shall have:

- *CALDWELL 1
- *CALDWELL 2
- *CALDWELL 3
- *CALDWELL 4
- *EAST CARROLL 1
- *EAST CARROLL 2
- *EAST CARROLL 3
- *EAST CARROLL 4
- *FRANKLIN 1
- *FRANKLIN 2
- *FRANKLIN 3
- *FRANKLIN 4
- *JACKSON 1
- *JACKSON 2
- *JACKSON 3
- *JACKSON 4
- *LINCOLN 1
- *LINCOLN 2
- *LINCOLN 3
- *LINCOLN 4
- *MADISON 1
- *MADISON 2
- *MADISON 3
- *MADISON 4
- *MOREHOUSE 1
- *MOREHOUSE 2
- *MOREHOUSE 3
- *MOREHOUSE 4
- *OUACHITA 1
- *OUACHITA 2

```
*OUACHITA – 3
*OUACHITA – 4
*RICHLAND - 1
*RICHLAND - 2
*RICHLAND – 3
*RICHLAND – 4
*TENSAS - 1
*TENSAS – 2
*TENSAS – 3
*TENSAS - 4
*UNION – 1
*UNION - 2
*UNION – 3
*UNION – 4
*WEST CARROLL - 1
*WEST CARROLL – 2
*WEST CARROLL – 3
*WEST CARROLL – 4
Those of agencies based in Region 9 only shall have:
*ST. HELENA – 1
*ST. HELENA – 2
*ST. HELENA – 3
*ST. HELENA - 4
*ST. TAMMANY – 1
*ST. TAMMANY – 2
*ST. TAMMANY – 3
*ST. TAMMANY – 4
*TANGIPAHOA – 1
*TANGIPAHOA – 2
*TANGIPAHOA – 3
*TANGIPAHOA – 4
*WASHINGTON – 1
*WASHINGTON – 2
*WASHINGTON – 3
```

*WASHINGTON – 4

FCC rules require that all such 700 MHz subscriber radios shall be capable of being programmed to operate on all of the following channels, and the Region 18 Planning Committee recommends that all such 700 MHz subscriber radios be programmed with the following channels for operation in both the repeater mode and the direct (talkaround) mode using P25 digital modulation with a NAC of \$293. These channels operate outside of any trunked system so they can be used in the direct mode for short range radio to radio communication anywhere, or if the trunked system is down. The common name, not the original NCC name, should be used:

FREQ / FCC BASE, MOBILE, OR ODICINAL CO					
(SUBSCRIBER LOAD)		FIXED (REPEATER OR	ELIGIBILITY / PRIMARY USE	ORIGINAL	COMMON
RECEIVE	TRANSMIT	CONTROL)	,	NCC NAME	NAME
CHANNEL	· · · · · · · · · · · · · · · · · · ·				
769.24375	799.24375	Mobile-Fixed	Calling Channel	7CAL59	7CALL50
703.24373	SIMPLEX	Base-Fixed-Mobile	· ·		7CALL50D
769.14375	799.14375	Mobile-Fixed	General Public Safety Service	7TAC58	7TAC51
	SIMPLEX	Base-Fixed-Mobile	Canada Dublia Safatu Camina	77.4.662	7TAC51D
769.64375	799.64375	Mobile-Fixed	General Public Safety Service	7TAC62	7TAC52
	SIMPLEX 800.14375	Base-Fixed-Mobile Mobile-Fixed	General Public Safety Service	7TAC66	7TAC52D 7TAC53
770.14375	SIMPLEX	Base-Fixed-Mobile	General Fublic Safety Service	71AC00	7TAC53D
	800.64375	Mobile-Fixed	General Public Safety Service	7TAC70	7TAC54
770.64375	SIMPLEX	Base-Fixed-Mobile	,	7 11 107 0	7TAC54D
769.74375	799.74375	Mobile-Fixed	General Public Safety Service	7TAC63	7TAC55
709.74373	SIMPLEX	Base-Fixed-Mobile	General Public Safety Service		7TAC55D
770.24375	800.24375	Mobile-Fixed	General Public Safety Service	7TAC67	7TAC56
	SIMPLEX	Base-Fixed-Mobile			7TAC56D
770.99375	800.99375	Mobile-Fixed	Other Public Service	7TAC73	7GTAC57
	SIMPLEX	Base-Fixed-Mobile Mobile-Fixed	Mobile Repeater (MO3 Use	7840073	7GTAC57D
770.89375	800.89375 SIMPLEX	Base-Fixed-Mobile	Primary)	7MOB72	7MOB59 7MOB59D
	800.39375	Mobile-Fixed		7LAW68	7NOB39D 7LAW61
770.39375	SIMPLEX	Base-Fixed-Mobile	Law Enforcement	, , , , , , , , , , , , , , , , , , , ,	7LAW61D
770 40275	800.49375	Mobile-Fixed	Law Editarian	7LAW69	7LAW62
770.49375	SIMPLEX	Base-Fixed-Mobile	Law Enforcement		7LAW62D
769.89375	799.89375	Mobile-Fixed	Fire	7FIR64	7FIRE63
705.85575	SIMPLEX	Base-Fixed-Mobile	1116		7FIRE63D
769.99375	799.99375	Mobile-Fixed	Fire	7FIR65	7FIRE64
	SIMPLEX	Base-Fixed-Mobile	-		7FIRE64D
769.39375	799.39375	Mobile-Fixed	EMS	7MED60	7MED65
	SIMPLEX	Base-Fixed-Mobile Mobile-Fixed		7514661	7MED65D
769.49375	799.49375 SIMPLEX	Base-Fixed-Mobile	EMS	7EMS61	7MED66 7MED66D
	800.74375	Mobile-Fixed		7DAT71	7DATA69
770.74375	SIMPLEX	Base-Fixed-Mobile	Mobile Data	75/11/1	7DATA69D
773.25625	803.25625	Mobile-Fixed	Calling Channel	7CAL75	7CALL70
773.23023	SIMPLEX	Base-Fixed-Mobile	· ·		7CAL70D
773.10625	803.10625	Mobile-Fixed	General Public Safety Service	7TAC74	7TAC71
773.10023	SIMPLEX	Base-Fixed-Mobile			7TAC71D
773.60625	803.60625	Mobile-Fixed	General Public Safety Service	7TAC78	7TAC72
	SIMPLEX	Base-Fixed-Mobile	General Public Safety Service	77.4.002	7TAC72D
774.10625	804.10625 SIMPLEX	Mobile-Fixed Base-Fixed-Mobile	General Public Safety Service	7TAC82	7TAC73 7TAC73D
	804.60625	Mobile-Fixed	General Public Safety Service	7TAC86	7TAC73D
774.60625	SIMPLEX	Base-Fixed-Mobile	and saidly service	, , , , , , , , , , , , , , , , , , , ,	7TAC74D
772 75625	803.75625	Mobile-Fixed	Consul Dublic Cofety Cons	7TAC79	7TAC75
773.75625	SIMPLEX	Base-Fixed-Mobile	General Public Safety Service		7TAC75D
774.25625	804.25625	Mobile-Fixed	General Public Safety Service	7TAC83	7TAC76
,, , ,,,,,,,,,	SIMPLEX	Base-Fixed-Mobile	General Public Safety Service		7TAC76D
774.85625	804.85625	Mobile-Fixed	Other Public Service	7TAC89	7GTAC77
	SIMPLEX	Base-Fixed-Mobile		78.405.55	7GTAC77D
774.50625	804.50625	Mobile-Fixed	Mobile Repeater (MO3 Use	7MOB88	7MOB79
	SIMPLEX	Base-Fixed-Mobile Mobile-Fixed	Primary)	71 010/04	7MOB79D
774.00625	804.00625 SIMPLEX	Base-Fixed-Mobile	Law Enforcement	7LAW84	7LAW81 7LAW81D
	804.35625	Mobile-Fixed	_	7LAW85	7LAW81D
774.35625	SIMPLEX	Base-Fixed-Mobile	Law Enforcement	, _, ,,,,,,,	7LAW82D
772 50625	803.50625	Mobile-Fixed	Fine	7FIR80	7FIRE83
773.50625	SIMPLEX	Base-Fixed-Mobile	Fire		7FIRE83D
773.85625	803.85625	Mobile-Fixed	Fire	7FIR81	7FIRE84
113.03023	SIMPLEX	Base-Fixed-Mobile	ille		7FIRE84D
773.00625	803.00625	Mobile-Fixed	EMS	7EMS76	7MED86
	SIMPLEX	Base-Fixed-Mobile			7MED86D
773.35625	803.35625	Mobile-Fixed	EMS	7EMS77	7MED87
	SIMPLEX	Base-Fixed-Mobile		70 4 70 7	7MED87D
774.75625	804.75625 SIMPLEX	Mobile-Fixed Base-Fixed-Mobile	Mobile Data	7DAT87	7DATA89 7DATA89D
	J.IVII LLA	Base I IACA MIODIR	l .	<u> </u>	, 5, 11, 10, 10

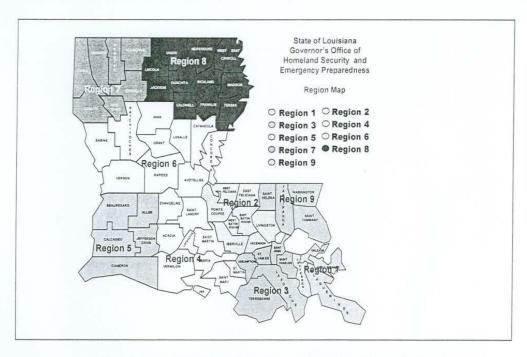


Figure 2.1.2-1: State of Louisiana Homeland Security Regions

The following table provides a list of the regions within the state and lists the jurisdictions included in each region:

Region 1	Region 2	Region 3
 Jefferson Parish Orleans Parish Plaquemines Parish Saint Bernard Parish 	Ascension Parish East Baton Rouge Parish West Baton Rouge Parish East Feliciana Parish West Feliciana Parish Iberville Parish Livingston Parish Point Coupee Parish	Assumption Parish Lafourche Parish Saint Charles Parish Saint James Parish Saint John Parish Terrebonne Parish

Louisiana's State Communications Interoperability Plan

Table 2.1.2: Regions/Jurisdictions

Tensas ParishUnion Parish

7.3 Deployable Systems

In this Plan, Region 18 strongly supports use of deployable systems, both conventional and trunked. Deployable systems are prepackaged systems that can deploy by ground or air to an incident to provide additional coverage and capacity on designated 700 MHz interoperability channels and/or agency specific channels. This will minimize the expense of installing extensive fixed infrastructure in areas while still providing mission critical functionalities as the Region recognizes the difficulty of providing complete coverage in all areas due to financial, demographic and geographical constraints.

Agencies should have conventional deployable systems capable of being tuned to any of the GOHSEP designated/NCC recommended interoperability tactical channels. Those agencies that are part of a multi-agency trunked system and commonly provide mutual aid to each other are encouraged to have trunked deployable systems that operate on the tactical talkgroups designated by GOHSEP for this use. GOHSEP will develop the operational details for deploying these systems.

7.4 Monitoring of Calling Channels

700 MHz licensees will be responsible for monitoring interoperable calling channels. GOHSEP may develop operational guidelines for this function.

7.5 Incident Command System Standard

Region 18 supports the NCC recommendations regarding the National Incident Management System (NIMS) and Incident Command System (ICS).

8. Future Planning

8.1 Database Maintenance

The CAPRAD pre-coordination database has developed channel allotments in each parish area within Louisiana using criteria such as current population, census data, height above average terrain (HAAT) and public safety use curves to provide spectrally efficient frequency allotments. Region 18 will continue to use the CAPRAD database.

8.2 Inter-Regional Dispute Resolution Process

In the event that a dispute arises between Region 18 and an adjacent region or regions regarding spectrum allocations or implementation which cannot be resolved within 60 days, the parties to the dispute will request a hearing by the National Plan Oversight Committee. (see Appendix H).

8.3 Amendment Process

Amendments to the Region 18 Plan will be made at Region 18 meetings. All amendments will be voted on and passed or rejected by a simple majority vote. The Chair or his designee will make the appropriate changes to the Plan and notify the adjacent regions for their concurrence. Following the adjacent Regions concurrence process, the Plan amendments will be filed by the Chair with the FCC for approval.

8.4 Meeting Announcements

Announcements of meetings of the Region 18 Planning Committee will be made per the Region 18 bylaws. Region 18 will utilize public notices issued by the FCC, email to all members, verbal announcements at meetings and/or appropriate publications.

Certification

I hereby certify that all Region 18 Planning Committee meetings, including subcommittee or executive committee meetings were open to the public.

William R. Vincent, Sr, Chair (Inception till 2009)

Kenneth Hughes (2009 - March 27, 2013)

Paul L. Miller (March 27, 2013 – July 15, 2015)

Michael W. Musselman (July 16, 2015 – present) Region 18

Appendices

Appendix A **Bylaws** Appendix B **Region 18 Members Member List and Contact Information** Appendix C Region 18 (Louisiana) Parishes Meetings: List of Attendees, Public Notices, and Proceedings Appendix D 700 MHz Interoperability Channel Nomenclature and Appendix E **Parameters** Appendix F NCC 700 MHz Pre-Assignment Rules / Recommendations Appendix G **Region 18 Channel Allotments** Appendix H **Inter-Regional Coordination Procedures and Dispute Resolution Agreements** Appendix I **Channel Numbers and Channel Center Frequencies** Narrowband Segments of the 769-775 MHz and 799-805 MHz **Bands**

APPENDIX A

THE BYLAWS OF THE REGION 18 700 MHz REGIONAL PLANNING COMMITTEE

NAME & PURPOSE

1.1 Name and purpose. The name of this Region shall be the Region 18 700 Mhz Regional Planning Committee. Its primary purpose is to foster cooperation, planning, development of regional plans and the implementation of these plans in the 700 MHz Public Safety Band.

MEMBERS

For purposes of this Article, the term "member", unless otherwise specified, refers to both voting and non-voting members.

2.1 Number, Election and Qualification. The Regional Committee shall have two classes of members, "voting members" and "non-voting members." New members may be added at annual, special, or regular meetings.

Voting members. Voting members shall consist of one representative from any single agency engaged in public safety which is eligible to hold a license under 47 CFR 90.523 or 47 CFR 2.103 except that a single agency shall be allowed no more than one vote for each distinct eligibility category within the agency's organization or political jurisdiction. In voting on any issue, the individual must identify himself/herself and the agency and eligibility category which he or she represents. Voting members may not vote on issues involving their entity or in which they have a commercial interest.

Non-Voting members. Non-voting members are all others interested in furthering the goals of public safety communications

- 2.2 Tenure. In general, each member shall hold membership from the date of acceptance until resignation or removal.
- 2.3 Powers and Rights. In addition to such powers and rights as are vested in them by law, or these bylaws, the members shall have such other powers and rights as the membership may determine.
- 2.4 Suspension and Removal. A member may be suspended or removed with cause by vote of a majority of members after reasonable notice and opportunity to be heard.
- 2.5 Resignation. A member may resign by delivering written notice to the Chairman of the Regional Committee or to a meeting of the members.
- 2.6 Meetings. Meetings of the members may be held at any time and at any place within Region 18 and/or by meetings teleconference (audio and/or video).

Meetings of the members may be called by the Chairman or by the Vice-Chairman, or in case of death, absence, incapacity, by any other officer or, upon written application of two or more members.

2.7 Call and Notice.

- A. Meetings. Reasonable notice of the time and place of meetings of the members shall be given to each member. Such notice need not specify the purposes of a meeting, unless otherwise required by law or these bylaws or unless there is to be considered at the meeting (i) amendments to these bylaws, or (ii) removal or suspension of a member who is an officer.
- B. Reasonable and sufficient notice. Except as otherwise expressly provided, it shall be reasonable and sufficient notice to a member to send notice by mail at least five days, or by e-mail/facsimile at least three days before the meeting, addressed to such member at his or her usual last known business address, or, to give notice to such member in person or by telephone at least three days before the meeting.
- 2.9 Quorum. At any meeting of the members, at least one (1) of the officers elected and a minimum of at least three (3) voting members shall constitute a quorum. Any meeting may be adjourned to such date or dates not more than ninety days after the first session of the meeting by a majority of the votes cast upon the question, whether or not a quorum is present, and the meeting may be held as adjourned without further notice.
- 2.10 Action by Vote. Each voting member, representing a particular agency (one vote per agency) shall have one vote; non-voting members have no right to vote. When a quorum is present at any meeting, a majority of the votes properly cast by voting members present shall decide any question, including election to any office, unless otherwise provided by law or these bylaws.
- 2.11 Action by Writing. Any action required or permitted to be taken at any meeting of the members may be taken without a meeting if all members entitled to vote on the matter consent to the action in writing and the written consents are filed with the records of the meetings of the members. Such consents shall be treated for all purposes as a vote at a meeting.
- 2.12 Proxies. Voting members may vote either in person or by written proxy dated not more than one month before the meeting named therein, which proxies shall be filed before being noted with the Secretary or other person responsible for recording the proceedings of the meeting. Unless otherwise specifically limited by their terms, such proxies shall entitle the holders thereof to vote at any adjournment of the meeting. The proxy shall terminate after the final adjournment of such meeting.

OFFICERS AND AGENTS

3.1 Number and qualification. The officers of the Regional Committee shall be a Chairman, and may include a Vice Chairman, a Treasurer, and a Secretary if any, as

the voting members may determine. All officers must be voting members of the Regional Committee.

- 3.2 Election. The officers shall be elected by the voting members at the first meeting and, thereafter, at any meeting of the members.
- 3.3 Tenure. The officers shall hold office for a term of two years, or in each case until he or she sooner dies, resigns, is removed, or becomes disqualified.
- 3.4 Chairman and Vice-Chairman. The Chairman shall be the chief executive officer of the Regional Committee and, subject to the control of the voting members, shall have general charge and supervision of the affairs of the Regional Committee including the authority to represent the Regional Committee by approving, disapproving, and otherwise acting upon any business of the Regional Committee. The Chairman shall preside at all meetings of the Regional Committee. The Chairman may define standing or ad hoc committees to conduct Region business as needed.

The Vice-Chairman, if any, shall have such duties and powers as the voting members shall determine. The Vice-Chairman shall have and may exercise all the powers and the duties of the Chairman during the absence of the Chairman or in the event of his or her inability to act.

- 3.5 Treasurer. The Treasurer, if any, shall be the chief financial officer and the chief accounting officer of the Regional Committee. The Treasurer shall be in charge of its financial affairs, funds, and valuable papers and shall keep full and accurate records thereof.
- 3.6 Secretary. The Secretary, if any, shall record and maintain records of all proceedings of the members in a file or series of files kept for that purpose, which file or files shall be kept within the Region and shall be open at all reasonable times to the inspection of any member. Such file or files shall also contain records of all meetings and the original, or attested copies, of bylaws and names of all members and the address (including e-mail addresses, if available) of each. If the Secretary is absent from any meeting of members, a temporary secretary chosen at the meeting shall exercise the duties of the Secretary at the meeting.
- 3.7 Suspension or Removal. An officer may be suspended with cause by vote of a majority of the voting members.
- 3.8 Resignation. An officer may resign by delivering written notice to the Chairman, Vice-Chairman, Treasurer, or Secretary of the Regional Committee, or to a meeting of the members. Such resignation shall be effective upon receipt (unless specified to be effective at some other time), and acceptance thereof shall not be necessary to make it effective unless it so states.
- 3.9 Vacancies. If the office of any officer becomes vacant, the voting members may elect a successor. Each such successor shall hold office until his or her successor is

elected and qualified, or in each case until he or she sooner dies, resigns, is removed, or become disqualified

AMENDMENTS

4.1 These bylaws may be altered, amended or replaced in whole or in part by vote. The voting members may by a two-thirds vote, alter, amend, or repeal any bylaws adopted by the Regional Committee members.

DISSOLUTION

5.1 This Regional Committee may be dissolved by the consent of two-thirds plus one of the members in good standing at a special meeting called for such purpose. The FCC shall be notified.

RULES OF PROCEDURES

6.1 The Conduct of Regional Meetings including debate and voting shall be governed by *Simple Parliamentary Procedure*, Martha Nall, published by the University of Kentucky, College of Agriculture, Cooperative Extension Service, Publication #IP-15, Copyright 2000.

APPENDIX B

Region 18 700 MHz Planning Committee Members

					STA		
NAME		AGENCY	ADDRESS	CITY	TE	ZIP	PHONE
Anderson	Byron	Lafourche Sheriff	805 Crescent Av.	Lockport	LA	70374	985-532-4326
Armand	Cary	St. Charles Sheriff's Office	PO Box 426	Hahnville	LA	70057	985-960-2084
		E.B.R. Communication					
Armand	Tammy	District	3773 Harding Blvd.	Baton Rouge	LA	70807	225-389-2057
Babin	Patrick	Terrebonne Parish	PO Box 2768	Houma	LA	70361	985-783-0208
Becnel	Joann	Jefferson Parish Telecomm.	5698 Belle Terre Rd.	Marrero	LA	70072	504-349-5302
Beckendorf	Eddy	St. Charles Sheriff's Office	PO Box 426	Hahnville	LA	70057	985-783-2970
Belaire	Barbara	St. Martin Parish 911	PO Box 247	St. Martinville	LA	70582	337-394-3071
Bergeron	Brenda	Lafayette Police Department	900 E University Ave	Lafayette	LA	70501	337-291-8649
Blanchard	Johnny	IPSO	PO Box 231	Plaquemine	LA	70764	225-687-5100
Bolinger	Chuck	Franklin FD/St. Mary 911	512 First St.	Franklin	LA	70038	337-828-6328
Booth	Joey	LSP/LERC	PO Box 66614	Baton Rouge	LA	70896	225-925-6067
Borchers	Charles	St. Bernard Sheriff's Office	9000 W. St. Bernard	Chalmette	LA	70043	504-278-7628
Boudreaux	Pat	Terrebonne Parish	PO Box 2768	Houma	LA	70361	985-868-5050
Bourgeois	Lorn	Jefferson Parish SO	PO Box 327	Gretna	LA	70054	504-349-7454
U			9000 W Street Bernard				
Bowen	Bret	St. Bernard Sheriff's Office	Hwy Site 1	Chalmette	LA	70043	504-278-7742
		Plaguemines Parish Sheriff's	<u> </u>			-	
Bowers	Curtis	Office	8344 Hwy. 23	Belle Chasse	LA	70037	504-812-9305
		St. Tammany Parish Sheriff's	,				1
Boyet	Michael	Office	PO Box 1120	Covington	LA	70433	985-875-5197
Breland	Bill	West Monroe PD	2301 N 7th Street	West Monroe	LA	71291	318-396-2722
Broussard	Robert	Calcasieu 911	911 Hodges Street	Lake Charles	LA	70601	337-439-0811
Callahan	Gene	Terrebonne Parish	PO Box 2768	Houma	LA	70361	985-868-5050
Callahan	Joyce	St. Mary Parish 911	1200 David Dr. Bldg. B	Morgan City	LA	70380	985-385-3385
Callariari	Julyce	St. Mary Farish 911	8001 Independence	Worgan Oily	LA	70300	300-300-3303
Carolina	Reginald	Office of Technology Services	Blvd.	Baton Rouge	LA	70806	225-925-6036
	Martha	Caddo Parish 911	1144 Texas Ave.	Shreveport	LA	71101	318-675-2222
Carter	Martia		1144 Texas Ave.	Snieveport	LA	71101	310-0/3-2222
Cortor	\\/;II;o	Shreveport Fire	262 N. Common	Chrayanart		71101	240 675 2200
Carter	Willis	Department	263 N. Common	Shreveport	LA	71101	318-675-2200
Caruso	Peter	New Orleans PD	701 Rosedale	New Orleans	LA	70124	504-483-2550
0	Observation	Ascension Parish Sheriff	000 O sailt lass a Dhail	0		70707	005 004 0040
Cassard	Chuck	Dept.	828 South Irma Blvd.	Gonzales	LA	70737	225-621-8312
Coleman	Jim	WPCD E-911	805 Pearl Street	Franklin	LA		985-839-5625
		Lafayette Parish Sheriff's					
Daly	Wanda	Office	316 West Main St.	Lafayette	LA	70501	337-236-3972
Davidson	Tom	Tangipahoa Parish SO	15475 Club Deluxe Road	Hammond	LA	70404	985-902-2007
_		Broussard Police					
Decou	Brannon	Department	414 E. Main Street	Broussard	LA	70518	337-837-6259
Deroche	Eric	St. James 911	P O Box 106	Convent	LA	70723	225-562-2346
Diaz	Todd	LaFourche SO	805 Crescent Av.	Lockport	LA	70374	985-532-4323
		Lafourche Parish Sheriff's					
Dill	Bud	Office	200 Canal Blvd.	Thibodaux	LA	70301	985-449-4420
Dufour	Larry	Lafayette Fire Department	300 E Vermilion	Lafayette	LA	70501	337-291-8715
Edge	Wes	Caddo Parish 911	1144 Texas Ave.	Shreveport	LA	71101	318-675-2222
Edwards	Sharlot	W.B.R. Parish 911	PO Box 757	Port Allen	LA	70767	225-346-1577
Ferrara	Paul	Jefferson Parish 911	5698 Belle Terre Rd.	Marrero	LA	70072	504-349-5300
Fos	Mark	East Jefferson Levee District	203 Plauche Court	Harahan	LA	70123	504-703-0077
Frederic	Vernon	E.B.R. SO	13016 Gurney Rd.	Baton Rouge	LA	70818	225-389-5084
Frick	Tom	La. Dept. of Public Safety	265 S. Foster Dr.	Baton Rouge	LA	70806	225-925-3711
Gilliam	Faye	Iberville Parish Council 911	PO Box 324	Plaguemine	LA	70764	225-687-5140
Giroir	Billie	West Feliciana Parish SO	4789 Prosperity	St. Francisville	LA	70775	225-784-3123
	Woody	St. Tammany Parish 911	PO Box 628	Covington	LA	70434	985-898-4911
Glover	vvoody	Jt. Tallinally Falls 11	118 City Park	Jovington		70704	300-030-4311
Glover		1		Na Odaana	LA	70119	504-671-3964
	Stanhan	New Orleans DD 011	Δναριια				1 704-01 1-0304
Gordon	Stephen	New Orleans PD 911	Avenue	New Orleans			
Gordon Gremillion	Dick	Calcasieu Parish OEP	PO Drawer 3287	Lake Charles	LA	70601	337-437-3512
Gordon Gremillion Gros	Dick Keith	Calcasieu Parish OEP LaFourche SO	PO Drawer 3287 805 Crescent Av.	Lake Charles Lockport	LA LA	70601 70374	337-437-3512 985-532-4323
Glover Gordon Gremillion Gros Glaud	Dick	Calcasieu Parish OEP	PO Drawer 3287	Lake Charles	LA	70601	337-437-3512

			Rd.				
			704 Mayflower Street,				
Hamilton	David	Baton Rouge City Police	Baton Rouge PD HQ	Baton Rouge	LA	70802	225-389-5221
	l	0.500	D 0 D 44005	.		70804-	005 040 0550
Harper Hebert	Ulinda	SIEC Support Staff Acadia Parish OHSEP	P.O. Box 44335 PO Box A	Baton Rouge	LA LA	43335 70527	225-342-2753 337-783-4357
Hicks	Lee John	Caddo Parish 911	1144 Texas Ave.	Crowley Shreveport	LA	71101	318-675-2222
TIICKS	JOHN	E.B.R. Communication	1144 TEXAS AVE.	Sillevepoit	LA	70807-	310-073-2222
Matthew	Hobson	District	3773 Harding Blvd.	Baton Rouge	LA	5222	225-389-2911
Holley	James R.	La. Dept. of Public Safety	265 S. Foster Dr.	Baton Rouge	LA	70806	225-925-3711
				Lake			
Hopkins	Debra	East Carroll Parish 911/SO	405 Morgan	Providence	LA		318-559-1911
		Jefferson Parish Sheriff's	1233 Westbank Exp, Ste.	l			
Hughes	Ken	Office	406	Harvey	LA	70058	504-363-5577
Hymel	Francis Stuart	St. James OEP E.B.R. Parish SO	PO Box 106 13016 Gurney Rd.	Convent Baton Rouge	LA LA	70723 70818	225-562-2310
Johnson Jones	Frank	East Feliciana OHSEP	PO Box 1638	Clinton	LA	70722	225-389-5184 225-683-1014
Jones	Vanessa	West Feliciana Parish SO	PO Drawer 1844	St. Francisville	LA	70775	225-784-3151
Kemp	Steven	E.B.R. SO	13016 Gurney Rd.	Baton Rouge	LA	70773	225-389-5000
King	Phil	New Orleans Comm. District	301 Broad St.	New Orleans	LA	70119	504-826-1200
Ladnier	Ralph	Baton Rouge 911	3773 Harding Blvd.	Baton Rouge	LA	70807	225-389-2911
	'	St. Martin SO & St. Martin					
Landry	Larry	OHSEP	4870 Maine Hwy	St. Martinville	LA	70582	337-394-2812
Latiolais	Kory	St. Martin Parish 911	PO Box 247	St. Martinville	LA	70582	337-394-2551
	1	Lafayette Parish	DO D. COCCO			70500	007.004.5000
Lavergne	Linda	Communication District	PO Box 82236	Lafayette	LA	70598	337-291-5060
Lahratan	Art	Lafayette Parish Sheriff's Office	316 West Main St.	Lafayette	LA	70501	337-236-5617
Lebreton	AIL	Office	PO Box 426 (15045 La	Lalayelle	LA	70057-	337-230-3017
Lee	Wayne	St. Charles Sheriff's Office	Hwy 18)	Hahnville	LA	0426	985-783-6237
200	VVayiic	Ot. Ondres offering office	118 City Park	Tidilityiio	L/ (0420	000 100 0201
Levy	Tom	NOFD	Avenue	New Orleans	LA	70119	504-571-3943
Lott	Craig	Ouachita 911	PO Box 1010	West Monroe	LA	71292	318-387-2593
Love	Gerald	Jefferson Parish 911	5698 Belle Terre Rd.	Marrero	LA	70072	504-349-5327
Luker	David	E.B.R. SO	13016 Gurney Rd.	Baton Rouge	LA	70818	225-389-5184
Mackenroth	Teddy	Plaquemines Parish Gov't	108 Ave G	Belle Chasse	LA	70037	504-297-5466
Martin	Robin	Calcasieu Parish 911	911 Hodges Street	Lake Charles	LA	70601	337-439-9911
McFadden	Vernon	DPS	8001 Independence	Baton Rouge	LA	70806	225-925-6316
McGuire	Richard	Calcasieu Parish 911	PO Box 49 265 S. Foster Dr.	Lake Charles Baton Rouge	LA LA	70601 70806	337-439-0811 225-925-6393
Meche	Thommy B.	La. Dept. of Public Safety E.B.R. Communication	200 S. FOSIEI DI.	Balon Rouge	LA	70000	220-920-0393
Messer	Bobbie	District	3773 Harding Blvd.	Baton Rouge	LA	70807	225-389-2911
Messer	Glen	W. Feliciana SO	PO Box 2727	St. Francisville	LA	70775	225-784-3136
Miller	Lloyd	Lake Charles FD	PO Box 1703	Lake Charles	LA	70601	337-491-1360
		Avoyelles Parish Sheriff					
Milligan	Donald	Department	272 Industrial Blvd.	Mansura	LA	71350	318-259-9739
						70804-	
Mills	Christopher	SIEC-Baton Rouge	1800 3rd Street	Baton Rouge	LA	43335	256-282-9818
Mooro	Robert	Quachita Parich FD	1000 New Natchitoches	Most Massas	1.4	71292-	318-366-4800
Moore Moreau	Jude	Ouachita Parish FD St. Landry Parish 911	Rd. 1065 Hwy. 749 St. C	West Monroe Opelousas	LA LA	6140 70570	337-948-9079
MICHEAU	Juue	Lafayette Parish Sheriff's	1000 HWy. 140 St. C	Opeiousas	LA	10310	331-3 1 0-3013
Mouton	Todd	Office	Post Office Drawer 3508	Lafayette	LA	70502	337-236-3971
-			704 Mayflower	,	1		
Murphy	Mike	Baton Rouge PD	Street	Baton Rouge	LA	70802	225-389-5221
Musselman	Mike	St. George FD	3773 Harding Blvd.	Baton Rouge	LA	70807	225-389-2057
		Terrebonne Parish		l	l		
O'Bryan	Bobbie	Communication	500 Hondruas St.	Houma	LA	70360	985-873-6371
Opperman	Patrick	EBR Sheriff	13016 Gurney Rd.	Baton Rouge	LA	70818	225-389-5184
Pagart	Gavin	East Jefferson Levee District	203 Plauche Court 8001 Independence	Harahan	LA	70123	504-733-0077
Peck	Julio	La. Dept. of Public Safety	Blvd	Baton Rouge	LA	70806	225-936-6036
Perry	Brian	East Feliciana OHSEP	3845 Hwy 19	Baton Rouge	LA	70730	225-933-6297
Peterson	Rick	Lafayette Police Department	900 E University Ave	Lafayette	LA	70501	337-291-8600
Raborn	Wendell	Coushatta Indian Tribe	1940 C C Bel Rd.	Kinder	LA	70648	337-584-2261
Rathburn	Jerry	St. Bernard Sheriff's Office	PO Box 168	Chalmette	LA	70374	504-278-7676
Reeves	Tonya	CPSO	1144 Texas Ave.	Shreveport	LA	71101	318-675-2240
Ridgel	Tim	Tangipahoa Parish SO	PO Box 727	Amite	LA	70422	985-345-6150
		Lafayette Parish Sheriff's					
Robichaux	Ron	Lafayette Parish Sheriff's Office	315 W Main Street	Lafayette	LA	70502	337-232-9211

Rogers	Glenn	Calcasieu Parish OEP	PO Drawer 3287	Lake Charles	LA	70601	337-437-3512
		New Orleans Police					
Sauter	Michael	Department	715 S. Broad St.	New Orleans	LA	70119	504-382-2707
Schexnayder	Stacey	St. Martin Parish 911	400 St. Martin Street	St. Martinville	LA	70582	337-394-2800
-		Region 3 SIEC Rep./Houma					
Scott	Daniel J.	FD .	600 Wood St.	Houma	LA	70360	985-873-6390
			8001 Independence				
Selvaratnam	Jeya	La. Dept. of Public Safety	Blvd	Baton Rouge	LA	70815	225-925-6036
Sigur	Michael	City of Kenner PD	500 Veterans Blvd.	Kenner	LA	70062	504-712-2250
		Louisiana Department of					
Silverman	Richard	Environmental Quality	PO Box 4304	Baton Rouge	LA	70821	225-219-3315
Stubbs	Olin	OHSEP East Feliciana	PO Box 1638	Clinton	LA	70722	985-892-7348
Summers	Anthony	W.B.R. OHSEP/911	PO Box 757	Port Allen	LA	70767	225-346-1577
	j		57277 Royce				
Thomas	Joanna	WPCD E-911	Thomas				985-839-5625
	Andre						
Toujas, Jr.	(Andy)	Jefferson Parish Telecom	5698 Belle Terre Rd.	Marrero	LA	70072	504-349-5306
Treadaway	Jim	N.O.P.D.	715 Broad St.	New Orleans	LA	70119	504-826-1488
Varnado	Jack	St. Tammany Parish 911	PO Box 628	Covington	LA	70434	985-898-4911
Vincent	Bill	Laf. Parish Comm. District	PO Box 82236	Lafayette	LA	70598	337-291-5060
		E.B.R. Communication				70807-	
Wales	Joyce	District	3773 Harding Blvd.	Baton Rouge	LA	5222	225-389-2911
Walsdorf	Jon	St. Charles Sheriff's Office	PO Box 426	Hahnville	LA	70057	985-783-0207
Wiley-		Rapides Parish 911-OHSEP-					
Gremillion	Sonya	Reg 6	4216 Ellis Street	Alexandria	LA	71302	318-445-0186
Williamson	Billy	Iberville Parish SO	PO Box 231	Plaquemine	LA	70764	225-776-4111

APPENDIX C

List of parishes within Region 18

Acadia St. Helena Allen St. James

Ascension St. John the Baptist

Assumption St. Landry Avoyelles St. Martin Beauregard St. Mary Bienville St. Tammany Tangipahoa **Bossier** Caddo Tensas Terrebonne Calcasieu Caldwell Union Cameron Vermilion Catahoula Vernon Claiborne Washington Webster Concordia

West Baton Rouge **DeSoto** East Baton Rouge West Carroll East Carroll West Feliciana

East Feliciana Winn

Evangeline Franklin Grant Iberia Iberville Jackson Jefferson

Jefferson Davis

Lafayette Lafourche LaSalle Lincoln Livingston Madison Morehouse Natchitoches Orleans Ouachita

Plaquemines Pointe Coupee

Rapides Red River Richland Sabine St. Bernard

St. Charles

APPENDIX D

List of Meetings and Attendees:

August 31, 2001 - New Orleans, LA

Attendees: Ken Hughes, Jefferson Parish Sheriff's Office; Lorn Bourgeois, JPSO; Bruce Develle, MS Benbow & Associates; Richard McDonald, Motorola; Jason Dufour, Iberville Parish Council; Faye Gilliam Iberville Parish Council 911; Mike Musselman, St. George FD — Baton Rouge/APCO AFC; Duane Johnson, New Orleans Police Department; Dennis Blackwell, Motorola; Bobbie Messer, East Baton Rouge 911; Glen Messer, West Feliciana Sheriff's Office; Julio Peck, DPS; Jeya Selvaratnam DPS; JoAnn Becnel, Jeff Parish Telecomm.; Leo Holzenthal, MS Benbow & Associates; Bill Vincent, Lafayette Parish Communication District; Lou Alesich, Motorola; Sharlot Edwards, West Baton-Rouge 911; Anthony Summers, West Baton-Rouge 911; Gerald Love, Jefferson Parish 911; Paul Ferrara, Jefferson Parish 911, Chief Chuck Bourgeois, Franklin Fire/St. Mary 911; Joyce Callahan, St. Mary 911; Michael Sigur, Kenner Police; Stuart Johnson, E. Baton Rouge Sheriff's Office; Dick Gremillion, Calcasieu Parish OEP; Robin Martin Calcasieu 911; Lloyd Miller, Lake Charles Fire Department; Perry Vincent, LA Radio Comm, Inc.

May 15, 2002 - Covington, LA

Attendees: Bill Vincent, Lafayette Parish Communication District; Stuart Johnson, East Baton Rouge Sheriff's Office; Jeya Selvaratnam DPS/LA; Tom Frick, DPS/LA; Mike Musselman, St. George Fire Dept.; Rick Williams, STSO; Anthony Summers, West Baton Rouge OEP/911; Nick Tusa, Tusa Consulting; Charlie Bohan, M/A Com

January 14, 2004 Baton Rouge, LA

Attendees: Bette Rinehart, Motorola; Robin Martin, Calcasieu 911; Richard McGuire, Calcasieu 911; Perry Vincent, LA Radio; David House, DH Marketing; Lloyd Miller, Lake Charles Fire Dept.; Dick Gremillion, Calcasieu OHSEP; Todd Diaz, Lafourche Sheriff's Office; Keith Gros, Lafourche Sheriff's Office; Glenn Rogers, Calcasieu OHSEP; Allen Gallagher, Hamilton Comm; Dale Landry, EMCO; Lou Alesich Motorola; Nick Tusa, Tusa Consulting; Gil Stock, Jr., Tusa Consulting; Stan Unruh, Motorola; James R. Holley, LA DPS; Mike Musselman, St. George FD/APCO; Jude Moreau, St. Landry Parish 911; Garrett Polo, MS Benbow & Associates; Richard McDonald, Motorola; Cyndi Wolfe, Motorola; Gerald Love, Jeff Parish; Ken Hughes, JPSO; JoAnn Becnel, J.P. Tele.; Pete Caruso, NO FD; Jim Treadway, NO PD, Jeya Selvaratnam, LA DPS; Rengith Thomas, MS Benbow & Associates; Vernon Frederic, East Baton Rouge Sheriff's Office; Steven Kemp, East Baton Rouge Sheriff's Office, Vernon McFadden, LA DPS; Bill Vincent, Lafayette Parish Communication District

March 18, 2004 - Baton Rouge, LA

Attendees: Stuart Johnson, East Baton Rouge Sheriff's Office; Steven Kemp, East Baton Rouge Sheriff's Office; Richard McGuire, Calcasieu 911; Lloyd Miller, Lake Charles Fire; Mike Boyet, St. Tammany Sheriff's Office; Richard Williams, St. Tammany Sheriff's Office; Charles Simoneaux, Mandeville PD; Lou Alesich, Motorola; John Hicks, Caddo Parish 911; Dale Landry, EMCO; Tom Frick, DPS; Vernon McFadden, DPS; Perry Vincent, Louisiana Radio Comm.; Gerald Love, Jeff Parish Communication

District; JoAnn Becnel, Jeff Parish Communication District; Rengith Thomas, MS Benbow & Associates; David House, DH Marketing; Wayne Narcisse, DPS; Glen Rogers, Calcasieu OHSEP; Scott Talbot, Service Communications; Cully Templeton, Service Communications; Jeya Selvaratnam, LA DPA; David DiPalma, EMCO; Stan Unruh, Motorola; Mike Musselman, St. George FD/APCO; Dennis Blackwell, Motorola; Anthony Summers, West Baton Rouge Parish; Matt Anderson, EVS; Bill Vincent, Lafayette Parish Communication District

April 27, 2006 - Baton Rouge, LA

Lt. Todd Mouton, Lafavette Sheriff's Office; Julio Peck, LSP; Jeya Selvaratnam, LSP; Richard McGuire, Calcasieu Parish; Robin Martin, Calcasieu Parish; Michael Boyet, St. Tammany SO; Rick Williams, M/A Com; Dyle Cloy, Tri-Parish; Donald Milligan, Avoyelles 911; Rhett Westerman, Deep South Communications; John Hicks, Caddo Parish 911; Jon Walsdorf, St. Charles Sheriff's Office; Wayne Lee, St. Charles Sheriff's Office; Ken Hughes, JPSO; Gerald Love, Jeff Parish 911; Cary Armand, St. Charles Sheriff's Office; Curtis Bowers, Plaquemines Parish Sheriff; Ray Iyer, Motorola; Tom Davidson, Tangipahoa SO; Dale Landry, EMCO; Lou Alesich, Motorola; Anthony Summers, WBR Homeland Security/911; Bill Rains, EF Johnson; Dennis Blackwell, Motorola; Arman Anding, Motorola; Garrett Polo, MS Benbow; Cecile Henry, MS Benbow; Chuck Cassard, Ascension SO; Billy Williamson, Iberville SO; Mike Murphy, Baton Rouge PD; Robert Hale, LSU Police; Lee Hebert, Acadia Parish OHSEP; Steve McElroy; Data Radio Corp; Todd Diaz, Lafourche SO; Bud Dill, Lafourche SO; Bobbie Messer, EBR Communication District; Bette Rinehart, Motorola; Bill Vincent, Lafayette Parish Communication District; Mike Musselman, St. George FD/APCO

January 17, 2007 - Many, LA

Attendees: Dal Taylor, Webster Parish E911; RV Martin, Calcasieu 911; Ronnie Cotton, Livingston 911; Billy Adams, Bossier Parish 911; Tracey Hilburn, Bossier Parish 911; Fred McAnn, Bossier 911; Katie Zeringue, Lafourche 911; Theresa Webre, Lafourche 911; Dan Gilber, OPCD; Debra Hopkins, East Carroll 911; Jack Varnado, St. Tammany Parish; Don Smith, Bienville 911; Diane Townsend, Port Allen PD; Tammy Armand, EBR 911; Martha Carter, Caddo Parish 911; Sonya Wiley-Gremillion, Rapides Parish 911; Rebecca Williams, Shreveport SPD 911; Ralph Ladnier, EBRP; Dennis Darouse, Tangipahoa 911; Woody Glover, St. Tammany 911; Anthony Summer, WBR OHSEP 911; Bobbie O'Bryan, Terrebonne 911; Keith Davidson, Pointe Coupee; Rhett Westerman, Deep South Communications; Bill Breland, West Monroe PD; Jim Polk, St. Charles Parish OEP; Jim Coleman, Washington Parish E911; Joann Thomas, Washington Parish E911; James Anderson, Iberia Parish E-911; Michael Murphy, Baton Rouge PD; Perry Vincent, LA Radio Communication, Inc.; Chuck Cassard, Ascension Parish Sheriff Dept.; Cody Melancon, Ascension Parish SO; Bobbie Messer, EBR EMS & 911; Mike Musselman, St. George Fire Dept; Bill Vincent, Lafayette Parish Communication District

July 25, 2007 - Monroe, LA

Attendees: Vernon Frederic, EBRSO – Baton Rouge; David Luker, EBR Sheriff; Bette Rinehart, Motorola; Mike Musselman, St. George Fire Department; Michael Sigur, City of Kenner PD; Curtis Bowers, Plaquemines Parish SO; Ralph Ladnier, East Baton Rouge Parish; Vernon McFadden, DPS; Chuck Cassard, Ascension Sheriff Department; Robert Hale, LSU Police; Steve McElroy, Dataradio Comp; Mike Boyet, St. Tammany Sheriff

Office; Anthony Summers, WBR OHSEP/911; Michael Sauter, New Orleans Police Department; Martha Carter, Caddo Parish 911, Paul L. Ferrara Jr, Jefferson Parish Telecommunications; Andre (Andy) V. Toujas, Jr., Jefferson Parish Telecom; JoAnn Becnel, Jefferson Parish Telecom; Wes Edge, Caddo Parish 911; Jack Varnado, St. Tammany Parish 911, Christian Mills, SIEC- Baton Rouge; Ulinda Harper, SIEC Support Staff; Woody Glover, St. Tammany Parish 911; Willis Carter, Shreveport Fire Dept.; Barbara Belaire, St. Martin Parish 911; Kory Latiolais, St. Martin Parish 911; Allen Muse, AT&T Mobility; Bill Vincent, Lafayette Parish Communication District

September 19, 2007 - Kenner, LA

Bill Vincent, Lafayette OHSEP/9-1-1; Bette Rinehart, Motorola; Mike Murphy, Baton Rouge PD/SIEC Region 2; Ken Hughes, JPSO; Michael Sigur, Kenner PD; John Francis, MS Benbow; Curtis Bowers, Plaquemine Parish SO; Vernon Frederic, East Baton Rouge Sheriff's Office; David Luker, East Baton Rouge Sheriff's Office; Ronnie Ledet, MS Benbow and Associates; Christopher A. Mills, SIEC; Johnathon A. Walsdorf, St. Charles Sheriff Office; Armaan Anding, Motorola; Cary Armand, St. Charles Sheriff; Eddy Beckendorf, St. Charles Parish Sheriff's Office; Lou Alesich, Motorola; Rick Carter, Motorola; Richard McDonald, Motorola; David Hamilton, Baton Rouge City Police; Gerald Love, Jefferson Parish 911; Bret Bowen, St. Bernard Sheriff's Office; Jerry Rathburn, St. Bernard Sheriff's Office.

October 24, 2007 – Springfield, LA

Attendees: Bill Vincent, LPCD; Linda Lavergne, LPCD; Andre Toujas, Jr., Jeff Parish 911; Joann Becnel, Jeff Parish 911; Jerry Rathburn, St. Bernard SO; Rick Williams, Tyco Electronics; Michael Boyet, St. Tammany SO; Eddy Beckendorf, St. Charles SO/911; Tonya Reeves, CPSO; Bill Breland, West Monroe PD; Michael Musselman, St. George FD; Stephen J. Gordon, New Orleans PD; Charles Borchers, St. Bernard SO; Bret Bowen, St. Bernard SO; Sharlot Edwards, WBR 911/OHSEP; Anthony Summers, WBR Parish; Craig Lott, Ouachita 911; Bobbie Messer, EBR 911; Francis Hymel, St. James OEP; Gerald Love, Jefferson Parish 911; Patrick Opperman, EBR Sheriff; Bobbie Messer, EBR 911; Kory Latiolais, St. Martin 911; Stacey Schexnayder, St. Martin 911; Joanny Thomas, WPCD E-911; Jim Coleman, WPCD E-911; Robert Broussard, Calcasieu 911; Richard McGuire, Calcasieu 911; Lloyd Miller, Lake Charles Fire; Tom Levy, NOFD.

November 14, 2007 – Baton Rouge, LA

Attendees: Bette Rinehart, Motorola; Michael Boyt, St. Tammany SO; Rick Williams, M/A Com; Curtis Bowers, Plaquemines Parish SO; Ken Hughes, Jefferson Parish SO; Michael Murphy, Baton Rouge PD Region 2; Jerry Rathburn, St. Bernard SO; Gerald Love, Jefferson Parish CD; Andre V. Toujas, Jr., Jefferson Parish Office of Telecommunications; Andrea V. Toujas, Jr., Jefferson Parish Office of Telecommunications; Mike Musselman, St. George Fire Dept.; Charles Borchers, St. Bernard SO.

January 24, 2008 – Lafayette, LA

Attendees: Bill Vincent, Lafayette Parish Communication District; Olin Stubbs, OHSEP East Feliciana; Anthony Summers, West Baton Rouge OHSEP/911; JoAnn Becnel, J.P. Telecom; Paul Ferrara, J.P. Telecom; Andy Toujas, J.P. Telecom; Jude A. Moreau, St. Landry 911; Rick Carter, Motorola; Perry Vincent, LA Radio Comm.; Tom Levy,

NOFD; Bobbie Messer, EBR EMS; Mike Murphy, Baton Rouge PD; Brian Perry, East Feliciana OHSEP; Frank K. Jones, East Feliciana OHSEP; Julio Peck, DPS; Teddy Mackenroth, Plaquemines Parish Government; Curtis Bowers, Plaquemines Parish Sheriff; Bette Rinehart, Motorola; Lou Alesich, Motorola; Michael Boyet, St. Tammany S.O.; Steve McElroy, Dataradio Corp.; Stephen Gordon, New Orleans PD 911; Leo Holzenthal, Jr., MS Benbow & Associates; Michael Sauter, New Orleans Police Department; Michael Sigur, City of Kenner PD; Sonya Wiley-Gremillion, Rapides Parish 911-OHSEP-Reg. 6; Ken Hughes, Jefferson Parish Sheriff's Office; Jonathon Walsdorf, St. Charles Sheriff Office; Brian Anderson, Lafourche Sheriff; Todd Diaz; Lafourche Parish Sheriff's Office; Jerry Rathburn, St. Bernard S.O.; Larry Landry, St. Landry S.O. & OHSEP; Chuck Cassard, Ascension Sheriff; Jonny Blanchard, IPSO; WS Williamson, IPSO; Patrick B. Opperman, EBRSO; Eddy Beckendorf, St .Charles Parish Sheriff's Office; Cary Armand, St. Charles Sheriff's Office; Art Lebreton, Lafayette Parish Sheriff's Office; Wanda Daly, Lafayette Parish Sheriff's Office; Len Ford, Motorola; Brannon Decou, Broussard Police; Daniel J. Scott, Region 3 SIEC Rep/Houma Fire Dept.; Bobbie O'Bryan, Terrebonne Parish Communication Houma PD; Michael Musselman, St. George Fire Dept.; Wes Edge, Caddo 911.

July 16, 2015 – Baton Rouge, LA

Attendees: Stephen Gordon, Orleans Parish Comm. District; JaCorey Glaude, Calcasieu 911; Robert Moore, Ouachita Parish Fire Dept; Reginald Carolina, Louisiana OTS; Joyce Wales, E.B.R.P. Communications District; Ralph Ladnier, West Feliciana Parish S.O., Julio Peck, Louisiana OTS/DPS; Perry Vincent, Louisiana Radio Communications; Tammy Armand, E.B.R.P. Communications District; Francis Hymel, St. James OEP/911; Anthony Summers, W.B.R. Homeland Security and 911; Matt Hobson, E.B.R.P. Communications District; Richard McGuire, Calcasieu 911; William Vincent, Lafayette Parish Communication District (Retired); Michael Musselman, St. George Fire Dept.

July 13, 2017 – Gonzales, LA

Attendees: Michael Musselman, St. George Fire Department; William Vincent, Lafayette Parish Communication District (Retired).

Meeting Notices:

August 31, 2001 – New Orleans, LA

PUBLIC NOTICE

LOUISIANA PUBLIC SAFETY PLANNING COMMITTEE (REGION 18) ANNOUNCES FIRST MEETING

In accordance with provisions contained in The Development of Operational, Technical and Spectrum Requirements for Meeting Federal, State and Local Public Safety Agency Communications Requirements for Priority Access Service, *First Report and Order* and *Third Notice of Proposed Rulemaking*, WT Docket No. 96-86, 14 FCC Rcd 152, 190 ¶ 77, the FCC has adopted a regional planning approach to spectrum management for specific channels through-out the 700 MHz band.

By this notice, the Region 18 (Louisiana) 700 MHz Public Safety Planning Committee announces that its first meeting will be held on August 31, 2001 at 10:00 a.m. at the New Orleans Marriott Hotel, Galerie 1, 555 Canal Street, New Orleans, Louisiana. The purpose of the meeting is to begin the formation of a coordinated regional plan for Region 18, Louisiana.

All parties having Public Safety interests within Region 18 are encouraged to attend. For further information, please contact:

William Vincent, Convener Region 18, 700 MHz Public Safety Planning Committee Lafayette Parish Communication District P.O. Box 82236 Lafayette, Louisiana 70598 (337) 291-5060 lfteoc@att.net

REGION 18 700 MHz PUBLIC SAFETY PLANNING COMMITTEE

MEETING NOTICE

The next meeting will be held at 10:00 a.m. on Wednesday, May 15th in the Oak Room at the Marriott Courtyard in Covington. The address is 101 Northpark Blvd. and the phone number is (985) 871-0244.

This meeting will be a vendor presentation by M/A-Com Wireless Systems.

No business will be conducted.

Federal Communications Commission 445 12th St., S.W. Washington, D.C. 20554

DA 03-3913 December 11, 2003

WIRELESS TELECOMMUNICATIONS BUREAU ACTION

REGION 18 (LOUISIANA) 700 MHz PUBLIC SAFETY PLANNING COMMITTEE ANNOUNCES NEXT MEETING

The Region 18 (Louisiana) 700 MHz Public Safety Planning Committee announces that its next meeting will be held on January 14, 2004 at 10:30 a.m. at the Louisiana State Police Training Academy, Building A, 7901 Independence Boulevard, Baton Rouge, Louisiana.

The agenda for this meeting will include sub-committee planning time for the newly formed 4.9 GHz band, Implementation, Technical, and Interoperability sub-committees.

The Region 18 (Louisiana) 700 MHz Public Safety Planning Committee is open to the public. All eligible public safety providers whose sole purpose or principal purpose is to protect the safety of life, health, or property in Region 18 would utilize these frequencies. It is essential that not only public safety, but all government, Native American Tribal, and non-governmental organizations eligible under Section 90.523 of the Commission's Rules be represented in order to ensure that each agency's future spectrum needs are considered in the allocation process. Administrators who are not oriented in the communications field should delegate someone with this knowledge to attend, participate and represent your agency's needs.

All interested parties wishing to participate in the planning for the use of new public safety spectrum in the 700 MHz band, or the newly allocated 4.9 GHz band within Region 18 are encouraged to attend. For further information, please contact:

William R. Vincent, Sr. Chairman Region 18, 700 MHz Public Safety Planning Committee Louisiana Public Safety Planning Advisory Committee P.O. Box 82236 Lafayette, Louisiana 70598

PH: (337) 291-5060 FAX: 337-291-5080 Email: <u>lfteoc@att.net</u>

-FCC -

Federal Communications Commission 445 12th St., S.W. Washington, D.C. 20554

DA 04-276 February 5, 2004

WIRELESS TELECOMMUNICATIONS BUREAU ACTION

REGION 18 (LOUISIANA) 700 MHz PUBLIC SAFETY PLANNING COMMITTEE ANNOUNCES NEXT MEETING

The Region 18 (Louisiana) 700 MHz Public Safety Planning Committee announces that its next meeting will be held on Thursday, March 18, 2004 at 10:30 a.m. at the Louisiana State Police Data Center, 8001 Independence Boulevard, Baton Rouge, Louisiana.

The agenda for this meeting includes:

- 1. Discussion and development of first draft of Region 18 700 MHz Plan, and
- 2. Schedule next meeting.

The Region 18 (Louisiana) 700 MHz Public Safety Planning Committee is open to the public. All eligible public safety providers whose sole purpose or principal purpose is to protect the safety of life, health, or property in Region 18 would utilize these frequencies. It is essential that not only public safety, but all government, Native American Tribal, and non-governmental organizations eligible under Section 90.523 of the Commission's Rules be represented in order to ensure that each agency's future spectrum needs are considered in the allocation process. Administrators who are not oriented in the communications field should delegate someone with this knowledge to attend, participate and represent your agency's needs.

All interested parties wishing to participate in the planning for the use of new public safety spectrum in the 700 MHz band, or the newly allocated 4.9 GHz band within Region 18 are encouraged to attend. For further information, please contact:

William R. Vincent, Sr. Chairman Region 18, 700 MHz Public Safety Planning Committee Louisiana Public Safety Planning Advisory Committee P.O. Box 82236 Lafayette, Louisiana 70598

Lafayette, Louisiana 70598 PH: (337) 291-5060

FAX: 337-291-5080 Email: lfteoc@att.net

-FCC-

Federal Communications Commission 445 12th St., S.W. Washington, D.C. 20554

DA 06-578 March 14, 2006

WIRELESS TELECOMMUNICATIONS BUREAU ACTION

REGION 18 (LOUISIANA) 700 MHz PUBLIC SAFETY REGIONAL PLANNING COMMITTEE TO HOLD MEETING

The Region 18 (Louisiana) 700 MHz Public Safety Regional Planning Committee will hold its next meeting on Thursday, April 27, 2006 at 10:30 a.m. at the Advanced Traffic Management Emergency Operations Center (ATM/EOC) building, 3773 Harding Blvd., Baton Rouge, Louisiana. The purpose of the meeting is to review and discuss the draft 700 MHz plan.

All Region 18 (Louisiana) 700 MHz Public Safety Region Planning Committee meetings are open to the public. All eligible public safety providers whose sole purpose or principal purpose is to protect the safety of life, health, or property in Region 18 would utilize these frequencies. It is essential that not only public safety, but all government, Native American Tribal, and non-governmental organizations eligible under Section 90.523 of the Commission's Rules be represented in order to ensure that each agency's future spectrum needs are considered in the allocation process. Administrators who are not conversant with telecommunications technology should ensure that their respective agencies are represented by suitably conversant staff.

All interested parties wishing to participate in the planning for the use of new public safety spectrum in the 700 MHz band are encouraged to attend. For further information about the meeting, please contact:

William R. Vincent, Sr. Chairman Region 18, 700 MHz Public Safety Planning Committee Louisiana Public Safety Planning Advisory Committee P.O. Box 82236

Lafayette, Louisiana 70598

PH: (337) 291-5060 FAX: (337) 291-5080 Email: <u>lfteoc@att.net</u>

Federal Communications Commission 445 12th St., S.W. Washington, D.C. 20554

> DA 06-2457 December 1, 2006

PUBLIC SAFETY AND HOMELAND SECURITY BUREAU ACTION

REGION 18 (LOUISIANA) 700 MHz PUBLIC SAFETY REGIONAL PLANNING COMMITTEE TO HOLD 700 MHz PUBLIC SAFETY REGIONAL PLANNING MEETING

The Region 18 (Louisiana) 700 MHz Public Safety Regional Planning Committee will hold its next meeting on Wednesday, January 17, 2007, at 4:30 p.m. at the Cypress Bend Resort in The Learning Center, 2000 Cypress Bend Parkway, Many, Louisiana. The purpose of this meeting is to review and discuss the draft 700 MHz plan.

The Region 18 700 MHz Public Safety Regional Planning Committee is open to the public. All eligible public safety providers whose sole or principal purpose is to protect the safety of life, health, or property in Region 18 may utilize these frequencies. It is essential that public safety agencies in all areas of government including state, municipality, county, and Native American Tribal, and non-governmental organizations eligible under Section 90.523 of the Commission's Rules, be represented in order to ensure that each agency's future spectrum needs are considered in the allocation process. Administrators who are not oriented in the communications field should delegate someone with this knowledge to attend, participate and represent their agency's needs.

All interested parties wishing to participate in the planning for the use of public safety spectrum in the 700 MHz band within Region 18 should plan to attend. For further information, please contact:

William R. Vincent, Sr. Chairman
Region 18, 700 MHz Public Safety Regional Planning Committee
Louisiana Public Safety Planning Advisory Committee
P.O. Box 82236
Lafayette, Louisiana 70598
(337) 291-5060
Ifteoc@att.net

-FCC-

Federal Communications Commission 445 12th St., S.W. Washington, D.C. 20554

DA 07-2335 June 5, 2007

PUBLIC SAFETY AND HOMELAND SECURITY BUREAU ACTION

REGION 18 (LOUISIANA) PUBLIC SAFETY REGIONAL PLANNING COMMITTEE TO HOLD 700 MHz REGIONAL PUBLIC SAFETY PLANNING MEETING

The Region 18 (Louisiana) Public Safety Regional Planning Committee will hold its next meeting on Wednesday, July 25, 2007, beginning at 9:00 a.m., at the Atrium Hotel and Conference Center, 2001 Louisville Avenue, Monroe, Louisiana. The purpose of this meeting is to adopt the by-laws of the 700 MHz Region 18 Planning Committee, and to review and approve the latest draft of the 700 MHz Region 18 plan.

The Region 18 700 MHz Public Safety Regional Planning Committee meeting is open to the public. All eligible public safety providers whose sole or principal purpose is to protect the safety of life, health, or property in Region 18 may utilize these frequencies. It is essential that public safety agencies in all areas of government, including state, municipality, county, and Native American Tribal, and non-governmental organizations eligible under Section 90.523 of the Commission's rules, be represented in order to ensure that each agency's future spectrum needs are considered in the allocation process. Administrators who are not oriented in the communications field should delegate someone with this knowledge to attend, participate, and represent their agency's needs.

All interested parties wishing to participate in planning for the use of public safety spectrum in the 700 MHz band within Region 18 should plan to attend. For further information, please contact:

William R. Vincent, Sr. Chairman
Region 18 700 MHz Public Safety Regional Planning Committee
Louisiana Public Safety Planning Advisory Committee
P.O. Box 82236
Lafayette, Louisiana 70598
(337) 291-5060
eoc@lafayettegov.net

September 19, 2007 – Kenner, LA; October 24, 2007 – Springfield, LA; November 14, 2007 – Baton Rouge, LA

PUBLIC NOTICE

Federal Communications Commission 445 12th St., S.W. Washington, D.C. 20554 DA 07-3625

August 15, 2007

PUBLIC SAFETY AND HOMELAND SECURITY BUREAU ACTION

REGION 18 (LOUISIANA) PUBLIC SAFETY REGIONAL PLANNING COMMITTEE TO HOLD 700 MHz REGIONAL PUBLIC SAFETY PLANNING MEETINGS

The Region 18 (Louisiana) 700 MHz Public Safety Regional Planning Committee will hold its next meetings as follows:

Wednesday, September 19, 2007, beginning at 10:00 a.m., at the Kenner Police Department Auditorium, 500 Veterans Drive, Kenner, Louisiana

Wednesday, October 24, 2007, beginning at 9:00 a.m., at the Carter Plantation, 23475 Carter Trace, Springfield, Louisiana

Wednesday, November 14, 2007, beginning at 10:00 a.m., at the State Claiborne Building, 1-155 North Dakota Room, 1201 North 3rd Street, Baton Rouge, Louisiana

The purpose of the meetings will be to review, discuss, and approve the latest draft of the 700 MHz Region 18 plan.

The Region 18 700 MHz Public Safety Regional Planning Committee meeting is open to the public. All eligible public safety providers whose sole or principal purpose is to protect the safety of life, health, or property in Region 18 may utilize these frequencies. It is essential that public safety agencies in all areas of government, including state, municipality, county, and Native American Tribal, and non-governmental organizations eligible under Section 90.523 of the Commission's rules, be represented in order to ensure that each agency's future spectrum needs are considered in the allocation process. Administrators who are not oriented in the communications field should delegate someone with this knowledge to attend, participate, and represent their agency's needs.

All interested parties wishing to participate in planning for the use of public safety spectrum in the 700 MHz band within Region 18 should plan to attend. For further information, please contact:

William R. Vincent, Sr. Chairman
Region 18 700 MHz Public Safety Regional Planning Committee
Louisiana Public Safety Planning Advisory Committee
P.O. Box 82236
Lafayette, Louisiana 70598
(337) 291-5060
eoc@lafayettegov.net

-FCC-

Federal Communications Commission 445 12th St., S.W. Washington, D.C. 20554

DA 07-4928 December 10, 2007

PUBLIC SAFETY AND HOMELAND SECURITY BUREAU ACTION

REGION 18 (LOUISIANA) PUBLIC SAFETY REGIONAL PLANNING COMMITTEE TO HOLD 700 MHz REGIONAL PUBLIC SAFETY PLANNING MEETING

The Region 18 (Louisiana) Public Safety Regional Planning Committee will hold its next meeting on Thursday, January 24, 2008, beginning at 1:30 p.m. at the City Council Briefing Room, 705 W. University Avenue, Lafayette, Louisiana. The purpose of this meeting is to approve the final draft of the 700 MHz Region 18 plan.

The Region 18 700 MHz Public Safety Regional Planning Committee meeting is open to the public. All eligible public safety providers whose sole or principal purpose is to protect the safety of life, health, or property in Region 18 may utilize these frequencies. It is essential that public safety agencies in all areas of government, including state, municipality, county, and Native American Tribal, and non-governmental organizations eligible under Section 90.523 of the Commission's rules, be represented in order to ensure that each agency's future spectrum needs are considered in the allocation process. Administrators who are not oriented in the communications field should delegate someone with this knowledge to attend, participate, and represent their agency's needs.

All interested parties wishing to participate in planning for the use of public safety spectrum in the 700 MHz band within Region 18 should plan to attend. For further information, please contact:

William R. Vincent, Sr. Chairman Region 18 700 MHz Public Safety Regional Planning Committee Louisiana Public Safety Planning Advisory Committee P.O. Box 82236 Lafayette, Louisiana 70598 (337) 291-5060 eoc@lafayettegov.net PUBLIC NOTICE Federal Communications Commission 445 12th St., S.W. Washington, D.C. 20554

DA 15- 756

June 26, 2015

PUBLIC SAFETY AND HOMELAND SECURITY BUREAU ANNOUNCES REGION 18 (LOUISIANA) PUBLIC SAFETY REGIONAL PLANNING COMMITTEE TO HOLD 700 MHZ REGIONAL PUBLIC SAFETY PLANNING MEETING

WT Docket 02-378

The Region 18 (Louisiana) 700 MHz Public Safety Regional Planning Committee (Region 18 700 MHz RPC) will hold a planning meeting on Thursday, July 16, 2015. Beginning at 1:30 p.m., the Region 18 700 MHz RPC will convene at the Holiday Inn, 4848 Constitution Avenue, Baton Rouge, Louisiana 70808.

The purpose of this meeting is to review, discuss, and approve FCC required changes to the Region 18 700 MHz plan. The Region 18 700 MHz RPC will also nominate and elect new officers at this meeting.

The Region 18 700 MHz RPC meeting is open to the public. All eligible public safety providers whose sole or principal purpose is to protect the safety of life, health, or property in Region 18 may utilize these frequencies. It is essential that public safety agencies in all areas of government including state, municipality, county, and Native American Tribal, and non-governmental organizations eligible under Section 90.523 of the Commission's Rules, be represented in order to ensure that each agency's future spectrum needs are considered in the allocation process. Administrators who are not oriented in the communications field should delegate someone with this knowledge to attend, participate and represent their agency's needs.

All interested parties wishing to participate in the planning for the use of public safety spectrum in the 700 MHz band within Region 18 should plan to attend. For further information, please contact:

Paul L. Miller, Chairman
Region 18, 700 MHz Public Safety Regional Planning Committee
Louisiana Public Safety Planning Advisory Committee
901 Lakeshore Drive, Suite 200
Lake Charles, Louisiana 70601
(337) 721-3800
plmiller@cppj.net

-FCC-

Federal Communications Commission 445 12th St., S.W. Washington, D.C. 20554

News Media Information 202 / 418-0500 Internet: http://www.fcc.gov TTY: 1-888-835-5322

> DA 17-572 June 12, 2017

PUBLIC SAFETY AND HOMELAND SECURITY BUREAU ANNOUNCES REGION 18 (LOUISIANA) REGIONAL PLANNING COMMITTEE TO HOLD 700 MHZ MEETING

WT Docket 02-378

The Region 18 (Louisiana) 700 MHz Regional Planning Committee (Region 18 700 MHz RPC) will hold a meeting on Thursday, July 13, 2017. Beginning at 1:00 p.m., the Region 18 700 MHz RPC will convene at the Sno's Seafood and Steakhouse, 13131 Airline Hwy., Gonzales, Louisiana 70737.

The purpose of the meeting will be to elect officers for the next two years. The Region 18 700 MHz RPC meeting is in conjunction with the quarterly meeting of the Louisiana Chapters of the Association of Public-Safety Communications Officials-International, Inc., and the National Emergency Number Association.

The Region 18 700 MHz RPC meeting is open to the public. All eligible public safety providers whose sole or principal purpose is to protect the safety of life, health, or property in Region 18 may utilize these frequencies.

It is essential that public safety agencies in all areas of government, including state, municipality, county, and Native American Tribal, and nongovernmental organizations eligible under Section 90.523 of the Commission's rules, 47 CFR § 90.523, be represented in order to ensure that each agency's future spectrum needs are considered. Administrators who are not oriented in the communications field should delegate someone with this knowledge to attend, participate, and represent their agency's needs.

All interested parties wishing to participate in planning for the use of public safety spectrum in the 700 MHz band within Region 18 should plan to attend. For further information, please contact:

Michael W. Musselman, Chairperson Region 18 700 MHz Public Safety Regional Planning Committee 14100 Airline Hwy. Baton Rouge, Louisiana 70817 (225) 454-6550 mwmusselman@StGeorgefire.com

-FCC-

Region 18 Meeting Proceedings:

August 31, 2001 - New Orleans, LA

PROCEEDINGS OF THE LOUISIANA (REGION 18) REGIONAL PLANNING COMMITTEE (RPC) AUGUST 31, 2001 NEW ORLEANS, LOUISIANA

The Convenor, William Vincent called the meeting to order at 10:00 a.m. at the New Orleans Marriott Hotel and welcomed all attendees.

Mr. Vincent gave a briefing on the applicable FCC orders and the procedures applicable to 700 MHz. regional planning.

Following discussion by unanimous agreement, William Vincent was elected as Chair, and Michael Sigur was elected Vice Chair of the Region 18 700 MHz. Planning Committee.

It was discussed and agreed that time was needed to get additional guidance on the requirements of the Plan, and that it would be desirable to wait for a FCC accepted plan from another region to use as a model before doing detail work. Therefore, it was agreed that the Chair would monitor the situation accordingly and that actual plan drafting would not occur until then.

PROCEEDINGS OF THE LOUISIANA (REGION 18) REGIONAL PLANNING COMMITTEE (RPC) MAY 15, 2002 COVINGTON, LOUISIANA

Region 18 Planning Committee Chair, William Vincent called the meeting to order at 10:00 a.m. at the Marriott Courtyard in Covington.

Mr. Vincent then introduced representatives of M/A Com who then gave a presentation on the 700 MHz band equipment and systems being planned by M/A-Com.

Since, this meeting was called solely for this presentation, no business was conducted. The meeting was adjourned following the presentation.

PROCEEDINGS OF THE LOUISIANA (REGION 18) REGIONAL PLANNING COMMITTEE (RPC) JANUARY 14, 2004 BATON ROUGE, LOUISIANA

Chair William Vincent called the meeting to order at 10:30 a.m. at the Louisiana State Police Training Academy in Baton Rouge.

Mr. Vincent gave an update on the status of the 700 regional plans in other regions.

This was followed by a discussion of the newly formed 4.9 GHz. and the role of the RPC in this band.

Discussion was held on the best process for actual drafting of the plan, and whether to have various sub committees write different sections.

It was agreed that the desired procedure was for the Chair to write drafts which would be updated and reviewed by the full membership.

PROCEEDINGS OF THE LOUISIANA (REGION 18) REGIONAL PLANNING COMMITTEE (RPC) MARCH 18, 2004 BATON ROUGE, LOUISIANA

Chair William Vincent called the meeting to order at 10:30 a.m. at the Louisiana State Police Training Academy in Baton Rouge.

There was detailed discussion of the planning elements and input was received on issues related to development of the 700 Plan.

It was agreed that plan language drafting should not be done until the process was further along nationwide and that we had several FCC accepted plans to use as models.

PROCEEDINGS OF THE LOUISIANA (REGION 18) REGIONAL PLANNING COMMITTEE (RPC) APRIL 27, 2006 BATON ROUGE, LOUISIANA

At 10:40 a.m., the meeting was called to order by William Vincent, Chair.

The Chair welcomed all attendees and gave an overview presentation of the 700 MHz spectrum allocation, a brief history of the activities of the Region 18 RPC to date, and briefed the attendees regarding CAPRAD.

The Chair then introduced Bette Rinehart with Motorola who gave a power point presentation of the current state of 700 MHz regional planning requirements and activities.

20 copies of the first draft (04/27/06) of the plan were handed out to those in attendance. The Chair went through and pointed out the various sections of the draft and everyone was asked to look at the first draft and either send any comments to the chair via email, and/or bring them up at the next meeting.

Ken Hughes with the Jefferson Parish Sheriff's Office brought up the question of how those agencies that have 700 MHz STA's will be handled. The Chair replied that there was nothing in the first draft regarding this issue.

Mike Musselman then briefed the attendees on the yahoo web page that he had set up that can be used by the Committee – usage to be determined.

PROCEEDINGS OF THE LOUISIANA (REGION 18) REGIONAL PLANNING COMMITTEE (RPC) JANUARY 17, 2007 MANY, LOUISIANA

The meeting was called to order by William Vincent, Chair.

The Chair welcomed all attendees and gave an overview of the activities of the Region 18 Planning Committee is and the background of the formation of this committee. The Chair also discussed the purpose of the Region 18 700 Plan.

The Chair briefed the attendees on the ICALL/ITAC Mutual Aid Interoperable System in the State of Louisiana. The Chair stated that during Hurricane Katrina this was one of the only public safety communications systems up and running in the Metro New Orleans/Jefferson area for a time that provided interoperability to the first responders on some level.

The Chair discussed the 700 MHz spectrum. He stated that putting together a 700 MHz regional plan is the purpose of today's meeting. This meeting is a part of due diligence of the public/peer input that is required in order to write this plan.

Copies of the 01/17/07 draft of the Region 18 700 Plan were handed out to those in attendance. Discussion followed regarding the changes made in this draft versus the previous draft.

The Chair state that he did receive some feedback on the first draft of the Region 18 700 plan. Since the first draft, a reverse frequency listing has been added thanks to Tom Davidson. There was some other input on some of the background administrative information that has been incorporated. The Chair informed the attendees that he and Mike Musselman are continuing to work on this plan. A few 700 plans from other states have now been accepted by the FCC so they now have other plans to refer to as a guideline.

The Chair discussed the Access Spectrum proposal, broadband capability, due diligence items that need to be done in order to be able to file the 700 plan with the FCC and 700 STA's.

The Chair concluded his presentation of the 700 MHz Region 18 Plan. He asked that if anyone had any input or wanted to help with the plan to get in touch with him. The Chair informed the attendees that the FCC deadline to file this plan is February of 2009.

The Chair turned the meeting over to Mike Murphy to report on Louisiana SIEC 700 MHz trunked system.

Mr. Murphy discussed the SIEC and funding of the 700 system. He informed the attendees that 352 million dollars is the estimate as of today to do the entire state infrastructure and subscriber units. This dollar amount will probably go up in time. Mr.

Murphy continued to discuss the status and goals of the 700 MHz system and the activities of the SIEC. He invited all attendees to attend and participate in the SIEC meetings.

A general discussion of funding of the 700 system was held.

PROCEEDINGS OF THE LOUISIANA (REGION 18) REGIONAL PLANNING COMMITTEE (RPC) JULY 25, 2007 MONROE, LOUISIANA

Meeting Called to Order at 09:02 by Bill Vincent, Chairman of the Region 18 700 MHz Public Safety Planning Committee. He invited those members in attendance to pick up a copy of the Region 18 700 MHz Plan, in its' current form, which were placed on the front table in the meeting room. He advised that he did not have enough copies for everyone present due to the size of the plan documents, and requested that people share. If an electronic copy of the draft plan is desired, send an e-mail to Bill at eoc@lafayettegov.net, and an electronic copy to you.

A second document on the table was a copy of an e-mail from Bill to the State of Louisiana SIEC Staff, notifying them that the official names of our 'mutual- aid / interoperability' channels are changing, in accordance with the new national standards. Bill requested assistance from the SIEC in educating all of the 700 & 800 MHz users of the new channel names. Years ago, the National Coordinating Committee (NCC) made the name changing recommendations to the FCC, but no action was taken. Recently, the National Public Safety Telecommunications Council (NPSTC) reinstituted this push to rename the interoperability channels. This new channel naming plan would work nationwide, across all bands, in all radios.

Since all agencies have to deal with rebanding (in 800 MHz), Bill suggested that the renaming of the mutual aid / interoperability channels take place when each radio has to be touched for rebanding. A question was posed from Martha Carter (paraphrased): "Has this been officially pronounced by the FCC"? Bill advised that the FCC was not going to have "channel naming" as part of the rules. He stated that it was being left up to the public safety community on how to name these channels. NPSTC has made a recommendation to the community & FCC of what they would like for the mutual aid / interoperability channels to be called.

A third document on the table listed all of the different mutual aid channels, including VCALL, VTAC, UCALL, UTAC, etc. All of these channels are being renamed as well.

Members of the 700 MHz SIEC who are present this morning are asked to make sure that all 700 MHz radios are being issued with the 800 MHz mutual aid / interoperability channels programmed in them as well.

A brief overview of the 700 plan as envisioned by the FCC consisted of three blocks: The state license block (SIEC), the interoperability block (also under the control of the state), and the third block is the "General" block, which is under the control of this RPC (Regional Planning Committee). The FCC requires that a "Plan" be completed by each RPC, which must then be approved by the FCC before any frequencies listed in the plan can be utilized.

Numerous guidelines and requirements are the responsibility of each RPC to complete. This is not informal. Plenty of advance notice of each meeting (required), along with lots of public input are encouraged. Outreach to all small minority groups such as Indian tribes are required.

The copies of the draft plan presented today include all changes and/or additions that have been made since the last meeting in January of this year. Some of the changes made were to include a set of bylaws. The interoperability section has been cleaned up. None of the technical parameters already in the plan have been changed. A listing of the channels assigned by parish is shown as well as a listing of each frequency and which parishes are assigned to it.

There are not enough channels available in the state license to completely build out the state system, which will likely include many local agencies. Additional frequencies for the state license will have to come from the Region 18 RPC under certain rules and conditions (to be determined).

Discussion: Smaller villages, towns, cities, etc. may likely be asked to join the state system unless they would be a part of a larger local system with many channels already in use (spectrum efficiency).

Bill asked for a sub-committee to come up with draft language (by the next meeting) for when the State can use Region 18 frequencies to fulfill it operational needs. Kenneth Hughes agreed to be on the sub-committee. Somebody from Louisiana State Police needs to be on the sub-committee.

The floor was opened up for discussion and questions. The question of "frequency give backs" was discussed.

Bill advised that he believes we are about 70% complete with the Plan. His goal is to have the Plan at the FCC by early 2008 (one year ahead of schedule). The next meeting will be in the New Orleans area. All people attending this meeting will be notified of the next meeting via e-mail.

Bette Reinhart advised that before the Plan can be submitted to the FCC, it must go to all of the adjacent regions for their approval, which may or may not take a lot of time, depending on how active these regions are. An "Inter-Regional Resolution Dispute Agreement" must also be completed between the regions. She advised that once the plan goes to the Commission, it is reviewed for its' completeness and accuracy. If everything is in order, then the plan is placed on a "Public Notice" for 30 days for comments, followed by a 15 day period for reply comments.

The question was asked to try and expedite some of these RPC meetings. Bill advised this was okay, but there must be at least a 45 day notice before each meeting per the FCC. He asked that we get the plan right and not try to hurry it through. Concern was expressed about the continuing use of STA's for the existing systems.

A motion was made by Ken Hughes that public notices be sent out for meetings for the next several months (September, October, November,), so that we could get to a final plan. Seconded by Bobbie Messer. Motion carried.

The next meeting is to be held at the Kenner Police Department, 500 Veterans Blvd, Kenner, Louisiana. Date and Time to be announced.

The meeting concluded at 10:03.

PROCEEDINGS OF THE LOUISIANA (REGION 18) REGIONAL PLANNING COMMITTEE (RPC) SEPTEMBER 19, 2007 KENNER, LOUISIANA

The meeting was called to order by William Vincent, Chair.

The Chair called upon Bette Reinhart for a briefing on the FCC's Second Report & Order recently released, and its impact on existing 700 MHz. systems within Louisiana, and on the preparation of the Region 18 Plan.

The following is a summary of her report:

The FCC released the text of its "Second Report & Order" detailing its decisions impacting the Upper and Lower 700 MHz bands in early August. This "Communicator" will provide a detailed summary of the decisions impacting Public Safety regional planning and deployment in the 700 MHz bands.

The main elements of the FCC's decision include:

- The bottom portion (5+5 MHz) of the band (763-768/793-798 MHz) has been redesignated as broadband spectrum
 - Located adjacent to the Upper 700 MHz D Block CMRS License to accommodate a nationwide, interoperable broadband communications network
 - The public safety broadband spectrum will be licensed to a single public safety entity (the Public Safety Broadband Licensee) under a nationwide authorization
- A reconfiguration of the public safety allocation to consolidate the narrowband spectrum (6+6 MHz) and relocate it to 769-775/799-805 MHz
- The Upper 700 MHz CMRS D Block Licensee must pay the relocation costs of incumbent 700 MHz narrowband licensees
 - Reimbursement applies only to that equipment which is deployed as of August 30, 2007
- Deployment under the old band plan is not permitted after August 30, 2007
 - Licensees who are in the midst of a system deployment under the old band plan that will require longer than August 30, 2007 must file a Request for Waiver to continue fielding equipment under the old band plan
 - This is the process to follow:
 - As soon as possible, send a brief email to Dana Shaffer, Deputy Bureau Chief of the PSHSB (dana.shaffer@fcc.gov) and Jeff Cohen, Senior Legal Counsel of the PSHSB (jeff.cohen@fcc.gov), with a copy to Derek Poarch (derek.poarch@fcc.gov).
 - The email should explain that you are in the midst of implementing a 700 MHz narrowband system, why you need to complete the build out on the original channel plan without interruption, and that

- you plan to file a Petition for Waiver of the August 30, 2007 deadline.
- The email must include particulars about the system and where it is in the deployment process.
 - How many sites and/or base stations, mobiles and portables and vehicular repeaters have been deployed by 8/30/07
 - How many are left to deploy
 - The timeframe for the remaining deployment
 - How many radios have been programmed on specific 700 MHz original plan frequencies but not yet deployed into the field
- Follow up the email with a phone call to Dana Shaffer (202-418-0832) this week. After 9/3/07, call Jeff Cohen (202-418-0799) to discuss the situation and explain the impact of having to stop deployment if a waiver is not granted, why the system must continue deployment without interruption and solicit Dana/Jeff's support for the waiver.
- Complete and file a Petition for Waiver of the August 30, 2007 deadline, detailing the system buildout, the need to continue buildout without interruption, etc. In the waiver request use the information included in the "heads up" email as well as any other information that the FCC may have asked for during the follow up phone call. Any information included in a waiver becomes public once it's filed so don't include any confidential information.
 - File the waiver electronically (convert the document to PDF format before filing) http://www.fcc.gov/cgb/ecfs/
 - Email a copy of the waiver to Derek Poarch, Dana Shaffer and Jeff Cohen (email addresses given above)
- O If you've already filed a waiver of the August 30, 2007 deadline, contact Dana Shaffer or Jeff Cohen to let them know that a waiver is pending and ask that it be given expedited review
- An internal guard band (768-769/798-799 MHz) has been established to minimize interference between broadband and narrowband public safety operations
- The D Block Licensee and the Public Safety Broadband Licensee must negotiate a Network Sharing Agreement (NSA) detailing the technical specifications of the network and the obligations of each party.
- The D Block licensee must meet the following benchmarks beginning on February 17, 2009:
 - o 1) By the end of the 4th year (2/17/2013) provide signal coverage and offer service to at least 75% of the population of the D Block license area
 - o 2) By the end of the 7th year (2/17/2016) provide signal coverage and offer service to at least 95% of the population of the D Block license area
 - 3) By the end of the 10th (2/17/2019) year provide signal coverage and offer service to at least 99.3% of the population of the D Block license area
- No public safety entity will be required to use the public safety broadband network

- Local broadband operations outside the PSBL network are permitted under certain limited circumstances
- Wideband operations will be permitted only under a waiver

Important Dates

August 24, 2007 2nd Report & Order published in Federal Register

August 30, 2007 Deployment under the original 700 MHz band plan prohibited

Deployment under the new band plan OK

Any equipment deployed as of this date eligible for reimbursement

of relocation costs

September 10, 2007 FCC must release a Public Notice soliciting applications for the

Public Safety Broadband Licensee

October 23, 2007 Incumbent 700 MHz licensees must provide FCC with a

certification related to the amount of equipment operating on 764-

766/794-796 MHz and 776/806 MHz

Effective date of new rules

November 23, 2007 All granted and pending 700 MHz Regional Plans must be

amended to comply with the new rules

January 28, 2008 Upper 700 MHz Auction (includes D Block License)

February 17, 2009 700 MHz narrowband relocation complete

Narrowband Consolidation Issues

- Narrowband allocation has been consolidated in the upper 1 MHz of TV Channel 63/68 and the lower 5 MHz of TV Channels 64/69 (769-795 MHz/799-805 MHz)
 - Provides a contiguous 5+5 MHz spectrum block at the bottom of the public safety allocation directly adjacent to the Upper 700 MHz D Block Licensee facilitating deployment of a nationwide broadband network to be shared by Commercial users and public safety
 - Separates narrowband operations from broadband operations to limit the potential for interference
 - o Limits the required number of internal guard bands
- Incumbent public safety systems operating under the old band plan on frequencies that have been re-designated for broadband use (764-766/794-796 MHz) must retune their equipment to comply with the new band plan
- 700 MHz narrowband re-tuning must be completed by February 17, 2009
 - o Coincides with DTV transition deadline
 - D Block Licensee and Public Safety Broadband Licensee can devote energies towards deployment of the broadband network on unencumbered spectrum
- Upper 700 MHz D Block CMRS licensee must pay for incumbent narrowband public safety relocation to comply with new band plan
- All public safety equipment in operation as of August 30, 2007 is eligible for reimbursement
- October 23, 2007 incumbent public safety agencies must provide the following information to the FCC in the form of a certification, signed by an authorized party:
 - O Number of narrowband mobiles and portables in operation as of August 30, 2007 on Channels 63/68 and the upper 1 MHz of 64/69
 - Area of operation of the mobiles/portables
 - Total number of base stations in operation as of August 30, 2007 serving these handsets
 - o Location (latitude/longitude) of the base stations
 - Contact information for each set of mobiles/portables/base stations identified
 - Certification must state that the information is 'true, complete, correct, and made in good faith."
- FCC will release a Public Notice giving further details on the required deployment certification
- Failure to file the certification results in a forfeiture of all rights to relocation reimbursement costs
- D Block Licensee not required to pay for changes to CAPRAD database or costs incurred by the Regions to modify their Plans to comply with the new band plan
- Equipment placed in operation as of August 31, 2007 must comply with the new band plan
 - No further deployment under the old narrowband channel plan except under a waiver
- A \$10M cap has been placed on relocation costs
 - o Cap will not be adjusted upward for "any purpose"

- Costs may be lower
- O Block Winning Bidder, Public Safety Broadband Licensee and the relevant equipment manufacturers will review the deployment certifications filed by the incumbent narrowband licensees and if all agree that the relocation costs will be lower than \$10M, they must report the new figure to the FCC. The D Block Winning Bidder, the Public Safety Broadband Licensee and the relevant equipment manufacturers must all certify that they will be bound to the costs identified
- The D Block winning bidder and the Public Safety Broadband Licensee must submit a narrowband relocation plan to the FCC within 30 days of the NSA Negotiation Commencement Date
 - Plan must address the process to be followed, include a detailed schedule and specify the total costs to be incurred (see previous bullet)
 - Chief of the Public Safety and Homeland Security Bureau must approve the relocation plan
- D Block Auction Winner must place \$10M (or the amount agreed to in the relocation plan) in a trust account established by the Public Safety Broadband Licensee before the D Block License will be granted
- Granted and pending 700 MHz Regional Plans must be amended to comply with the new band plan and service rules by November 23, 2007

The FCC released a Public Notice related to the August 30, 2007 deadlines earlier this month. The PN can be downloaded at:

http://fjallfoss.fcc.gov/edocs_public/attachmatch/DA-07-3644A1.doc

Discussion followed.

Ken Hughes questioned the mention of a 2010 census date in the latest draft. The Chair explained that was a typo and would be corrected in the next draft.

It was brought up and discussed that the plan should have stronger and more specific language requiring participation in the statewide 700 MHz. P25 system, or in a regional system that is fully integrated into this statewide system in accordance with the "system of systems" concept. The Chair stated that he would draft language to that effect and place it in the next draft.

Next there was a discussion as to the status of the CAPRAD assignments and the need for those to be redone on a nationwide basis before the plan could be submitted for approval.

PROCEEDINGS OF THE LOUISIANA (REGION 18) REGIONAL PLANNING COMMITTEE (RPC) OCTOBER 24, 2007 SPRINGFIELD, LOUISIANA

Meeting called to order at 9:10 AM by Chairman William Vincent. He briefly reviewed how the FCC set up the 700 MHz band, and its' allocation of public safety frequencies within the band. One section was a geographic "state license", for use by states' for their use as they see fit. All coordination for the state licenses is the responsibility of the state licensee. The second (and largest) section is the general use allocation, for which this Regional Planning Committee (RPC) is tasked with developing/managing. The third section is the "Interoperability" section. Currently, the Louisiana SIEC is in charge of the state license as well as the interoperability frequencies.

The "State License" frequencies will not be sufficient to provide all of the necessary frequencies for users of the "State License" system. Language has been added to Region 18's plan, which will allow it to supplement the state license in areas where frequencies are needed. Additionally, a cooperative effort between the State and the local authorities must be in place before any channels will be released to the state license in that local area.

The latest copy of the Region 18 700 MHz Plan is located on the states' SIEC website. http://siec.louisiana.gov/metadot/index.pl?iid=2386&isa=Item&op=show

Since the last meeting, a typographical error regarding census dates has been fixed. Stronger language has been added requiring greater cooperation among users in the different areas (or regions) of the state. Systems without interoperability capability will not be allowed.

The draft language is worked up by consensus, and no voting is done during the drafting of the Region 18 700 Mhz plan except for approving the final draft. Nothing in these drafts are final until after the final draft is approved by a vote of the Region 18 membership in attendance at that meeting.

A question was raised about the language in the drafts about a "requirement" that independent systems not be allowed and that only the state system or "regional systems" be allowed (section 6.2, paragraph 5). Discussion followed, with the chair stating he would make changes in the next draft that everyone would likely agree with. All systems should be interoperable with the state system in addition to being able to talk to all parish agencies within that parish.

Appendix "I" has been added. It lays out all the frequencies under the new band plan from the FCC. A few errors were detected and corrected and should be in the next draft of the plan.

The original 700 MHz public safety band plan has been shuffled around (as expected). It was understood that major changes were being considered and that major changes have

now been ordered (FCC 07-132). A nationwide public safety broadband network is part of this Order. It will be built to public safety standards, but operated by a private contractor with oversight by a public safety broadband trust. Excess bandwidth will be utilized by the commercial sector, but will always be available for immediate recall by public safety entities as needed. The Region 18 plan is really beginning to take shape. However, due to 700 MHz public safety spectrum being shuffled around, we have to wait for the new "Sorting" of the frequencies in CAPRAD, which is the program where the allocating of the 700 MHz spectrum takes place. By the time this new sort is completed (hopefully early next year), we should be ready to send our plan to the adjacent regions for their evaluation and approval.

There being no further business, the meeting adjourned at 10:00 a.m.

PROCEEDINGS OF THE LOUISIANA (REGION 18) REGIONAL PLANNING COMMITTEE (RPC) NOVEMBER 14, 2007 BATON ROUGE, LA

Meeting called to order at 10:05 by vice-chairman Mike Musselman.

Section 6.2, Paragraph 5 has been reworded, with the new language read aloud to everyone in attendance. Discussion followed with everyone agreeing that the new language would not cause any problems for any local systems trying to get established. Several technical error found in the last version have been corrected per earlier conversation with Bill Vincent (Chair – absent from this meeting due to a scheduling conflict). Everyone was reminded that the maximum number of conventional mode channels is six (6.25 kHz); or three (12.5 kHz); or 2 (25 kHz) channels.

Regarding CAPRAD, Bette advised that she talked with Sean O'Hara of Syracuse Research Corp. earlier this week. He had performed the original CAPRAD database sort. He put in a bid to do the new sort, but the bid had yet to be awarded by the FCC. Sean advised Bette that from the date of the contract awarding, it would be three months before the finished product would be delivered. Bette reminded everyone in attendance that the FCC does not mandate the use of CAPRAD. All local plans have until January 31st, 2008 to submit modifications to their old plans to conform with the new 700 MHz public safety plan realignment. Discussion followed.

The national licensee had not yet been named for broadband, but it is expected to be the Public Safety Broadband Trust.

Mike Musselman advised the members present that, per Bill Vincent, the plan was mostly complete, except for the CAPRAD resort, and that is what we are now waiting on. Ken Hughes questioned the delay, stating that "there is already frequencies assigned". He suggested that we adopt the repack, shifting the lower three MHz up by five MHz and shift the upper three MHz down one MHz of the old plan to match the new channel configuration. Bette suggested that we go ahead and approve the plan after the changes are made to match the old CAPRAD sort with the new band plan, and then modify the plan later as necessary. Mike Musselman agreed to go ahead and begin making the necessary transitions to the frequency assignments. Ken Hughes asked that the plan be ready to be approved by the next meeting so that it can be voted on and sent to the adjacent regions for their consideration and approval. Ken made a motion that we accept the CAPRAD plan, as is, making the necessary modifications to bring the existing frequencies into compliance with the new band plan. The motion was seconded by Curtis Bowers. No new discussion followed. Motion passed unanimously.

January 3rd, 2008 and January 24th, 2008 were discussed as possible next meeting dates. This information will be passed on to the Chairman and he will schedule the next meeting an put out the notices depending on scheduling and availability.

Discussion then questioned Appendix A, Section 2.1, Paragraph 2 regarding the validity of 47 CFR 90.20 in 700 MHz planning as 90.523 contains all of the eligibility requirements needed, and that the description in parenthesis in sentence three be struck. Motion made by Curtis Bowers to strike "47 CFR 90.20" and "(e.g. police, fire, EMS, highway)" from paragraph two in section 2.1 of Appendix A. Seconded by Mike Murphy. No new discussion. Motion passed unanimously.

There being no further business, the meeting adjourned at 11:03.

January 24, 2008 – Lafayette, LA

PROCEEDINGS OF THE LOUISIANA (REGION 18) REGIONAL PLANNING COMMITTEE (RPC) JANUARY 24, 2008 LAFAYETTE, LA

Mr. William Vincent welcomed everyone to Lafayette with an invitation to re-visit Lafayette during the five day period leading up to Mardi Gras as Lafayette Parish 911 will have their mobile PSAP in operation. Everyone was invited to see it in action, but to please call first so that they could be prepared ahead of time.

Meeting called to order at 13:30 by Chairman Vincent. The intent of this meeting is to review, then with concurrence of the membership present, approve the Region 18 700 MHz plan. A brief recap of the 700 MHz spectrum was explained (state license, interoperability channels, and general use allocation). The Louisiana SIEC is in charge of the state license and the interoperability channels, while the Region 18 700 MHz RPC is responsible for the general use allocation.

Since the last meeting, typographical errors in Appendix I, the Table of Contents, and a header in the first public notice have been corrected. Several small missing items were filled in and the Table of Contents was completed, . As requested at the last meeting, the original CAPRAD sort has been modified. The lower three MHz were shifted up five megahertz and the upper three MHz were shifted down one megahertz to comply with the new band plan from the FCC. Mike Musselman is credited with making the changes to the band plan manually. Bette Rinehart with Motorola is credited with error checking Mike's work. Only a few typographical errors were found and corrected.

The Chair opened the floor for any comments or concerns.

Section 3.2 (B) Discussed terminology of "encourages" vs. "required" in respect to frequency give backs. After discussion, it was decided to leave the wording as is.

Section 3.2 (C), top of page 11, last bullet – After discussion, changed the wording to: "A statement notifying the Director of Homeland Security & Emergency Preparedness of the applicable parish(es) that the system is being applied for."

Section 3.2 (C), last paragraph – added "infrastructure costs." The paragraph should now read: "With the submission of a showing proving, within the technical and administrative requirements of the Plan, that there are not sufficient state controlled frequencies (state license, applicable interoperability allocations, and air-ground) for use or reuse to build out the State of Louisiana 700 MHz. system within a particular parish, and that use of the system without infrastructure costs or user fees has been offered to local subscribers belonging to eligible entities with daily operations within that parish, the State of Louisiana shall be eligible to apply for and be licensed for frequencies under this Plan, under the same conditions and requirements applicable to all other eligible entities. Section 3.1 – A question was asked as to how the membership of the Region 18 Review Committee is selected. Lengthy discussion followed. Eventually, a motion was made by

Larry Landry, seconded by Anthony Summers "To leave section 3.1 alone for now and revisit later with any potential revised wording". No further discussion on this issue. There were numerous yeas and nobody opposed. Motion carried.

Section 3.4 – Discussed all of the wording in section 3.4. Motion made by Ken Hughes, seconded by Mike Murphy to "Delete all wording from Section 3.4 except for the last sentence". No further discussion followed on this issue. There were numerous yeas and nobody opposed. Motion carried. The last sentence reads "In order to promote spectrum efficiency, Region 18 will ensure that systems allocated 25 KHz channel blocks will utilize all of the channel and not 'orphan' any portions of a system designated channel. (See Section 6.3)"

Section 6.2, Paragraph 5 – Added "and applicable region(al) Tactical Interoperability Communications Plan" to the end of the last sentence. The sentence should now read: "In any case, all subscriber units shall be fully interoperable in the Louisiana 700 MHz P25 statewide system in accordance with the State of Louisiana Tactical Interoperability Communications Plan and applicable region(al) Tactical Interoperability Communications Plan".

Section 6.5.2 – "Loading Tables Voice Channels" were discussed regarding the definition of "Emergency" vs. "Non-Emergency". It was decided among everyone present to leave this item alone and take no further action on Section 6.5.2.

Section 7.2 – Tactical Channels: The "Nationwide 800 MHz Band Public Safety Interoperability Channels" table listed was questioned as to why it is listed in a 700 MHz Plan. The reason given by Chairman Vincent was that "The SIEC has adopted the contents of this table as a part of its' interoperability plan for 700 MHz users". A question was posed as to why the 700 MHz interoperability channels were not listed. They were referred to Appendix E, where the FCC designated interoperability channel information is located. There is no State of Louisiana designated 700 MHz interoperability channels at this time. The consensus among the members present is to wait for the Louisiana SIEC to designate their official 700 MHz interoperability channels, and then modify our plan at that time, if necessary.

Appendix A, Section 3.3 – Officers holding office "for life", without any type tenure limitation was questioned. Discussion followed. Motion by Mike Murphy, seconded by Anthony Summers to have Appendix A, Section 3.3 read as follows: "Tenure. The officers shall hold office for a term of two years or in each case until he or she sooner dies, resigns, is removed, or becomes disqualified." Additional discussion followed. There were numerous yeas and nobody opposed. Motion carried.

Everybody was given an additional opportunity to express any comments or other concerns about the plan.

A motion was made by Mike Sigur, seconded by Mike Murphy "To adopt the plan as amended". There were numerous yeas and nobody opposed. Motion carried.

Chairman Vincent then advised everyone the next steps which would be taken to get the plan down the path to the FCC. Meeting Adjourned at 15:09

July 16, 2015 – Baton Rouge, LA

PROCEEDINGS OF THE LOUISIANA (REGION 18) REGIONAL PLANNING COMMITTEE (RPC) JULY 16, 2015 BATON ROUGE, LA

Meeting was called to order at 1:35 pm by Chairman Lloyd Miller with a quick overview of the agenda.

An overview of FCC Dockets 14-172 and 15-476 was provided by Mike Musselman.

Mike Musselman displayed on a screen and described all of the proposed changes to be made to the plan. Bill Vincent described for the membership in attendance the "how and why" the allocations were modified by the FCC.

A motion was made by Bill Vincent to approve all of the changes to the Region 18 700 MHz Plan as submitted. Seconded by Anthony Summers. Motion carried.

Mike then addressed the use of CAPRAD. He stated that CAPRAD has not been used in several years and therefore, the data in it is corrupt. Bill advised the problem with CAPRAD was that there was no way to push the application to the FCC and therefore, double work was being performed (in CAPRAD per the rules and in Spectrumwatch so the application could be sent to a coordinator). Discussion followed. Mike stated he would follow-up with the NRPC to find out if this major issue has been resolved or not.

Election of Officers:

Per the By-Laws, the only required position is the Chair. Discussion followed. The consensus in attendance stated they wanted only a Vice-Chair in addition to the Chair. Motion made by Bill Vincent, seconded by Julio Peck to have only a Chair and Vice-Chair as officers for the Region 18 700 MHz RPC. Motion carried.

The floor was opened up for nominations for Chair. Motion made by Bill Vincent, seconded by Julio Peck to nominate Mike Musselman as Chair of the Region 18 700 MHz RPC. Motion carried. Mike Musselman accepted the position.

The floor was opened up for nominations for Vice-Chair. Lloyd Miller was nominated but he declined, stating he would be retiring in the near future. Anthony Summers was nominated for Vice-Chair by Julio Peck, seconded by Tammy Armand. Motion carried. Anthony Summers accepted the position.

Motion to adjourn made by Perry Vincent, seconded by Richard McGuire. Motion carried. Meeting adjourned at 2 PM.

July 13, 2017 – Gonzales, LA

PROCEEDINGS OF THE LOUISIANA (REGION 18) REGIONAL PLANNING COMMITTEE (RPC) JULY 13, 2017 GONZALES, LA

Meeting was called to order at 1:00 pm by Chairman Michael Musselman.

Because of a tour of a new dispatch facility nearby, William (Bill) Vincent was the only other person remaining for the meeting.

Election of Officers:

Bill Vincent nominated Michael Musselman to continue as Chair of the Region 18 700 MHz Committee. No other nominations were received. Michael accepted the position.

Michael Musselman nominated William (Bill) Vincent to serve as Vice-Chair of the Region 18 700 MHz Committee. No other nominations were received. Bill accepted the position.

Since there was no other business to conduct, Bill made a motion to adjourn at 1:06 pm. Motion carried.

Appendix E

NCC/NPSTC Standard Channel Nomenclature for the Public Safety Interoperability Channels

Freq/FC((SUBSCRI	C Channel IBER LOAD)	BASE MOBILE OR FIXED (REPEATER OR CONTROL)	ELIGIBILITY/PRIMARY USE	COMMON NAME	LIMITATIONS (47 CFR Part 90)
RECEIVE	TRANSMIT		•		
CHANNEL CHANNEL			FCC 700 MHz Public Safety ar	nd (TV 63 & 68)	
	1		1	1	Г
39-40	999-1000	Mobile Fixed	Calling Channel	7CALL50	90.531(a)(1)(ii)
	SIMPLEX	Base-Fixed Mobile		7CALL50D	
23-24	983-984	Mobile Fixed	General Public Safety Service	7TAC51	90.531(a)(1)(iii)
	SIMPLEX	Base-Fixed Mobile		7TAC51D	
103-104	1063-1064	Mobile Fixed	General Public Safety Service	7TAC52	90.531(a)(1)(iii)
	SIMPLEX	Base-Fixed Mobile		7TAC52D	
183-184	1143-1144	Mobile Fixed	General Public Safety Service	7TAC53	90.531(a)(1)(iii)
	SIMPLEX	Base-Fixed Mobile		7TAC53D	
263-264	1223-1224	Mobile Fixed	General Public Safety Service	7TAC54	90.531(a)(1)(iii)
	SIMPLEX	Base-Fixed Mobile		7TAC54D	
119-120	1079-1080	Mobile Fixed	General Public Safety	7TAC55	
	SIMPLEX	Base-Fixed Mobile	Service	7TAC55D	
199-200	1159-1160	Mobile Fixed	General Public Safety	7TAC56	
	SIMPLEX	Base-Fixed Mobile	Service	7TAC56D	
319-320	1279-1280	Mobile Fixed	Other Public Safety Service	7GTAC57	
	SIMPLEX	Base-Fixed Mobile	,	7GTAC57D	
303-304	1263-1264	Mobile Fixed	Mobile Repeater (M03 Use	7MOB59	
	SIMPLEX	Base-Fixed Mobile	Primary)	7MOB59D	
223-224	1183-1184	Mobile Fixed	Law Enforcement	7LAW61	
	SIMPLEX	Base-Fixed Mobile		7LAW61D	
239-240	1199-1200	Mobile Fixed	Law Enforcement	7LAW62	
	SIMPLEX	Base-Fixed Mobile	2411 21110100111011	7LAW62D	
143-144	1103-1104	Mobile Fixed	Fire	7FIRE63	
	SIMPLEX	Base-Fixed Mobile		7FIRE63D	
159-160	1119-1120	Mobile Fixed	Fire	7FIRE64	
	SIMPLEX	Base-Fixed Mobile	0	7FIRE64D	
63-664	1023-1024	Mobile Fixed	EMS	7MED65	
	SIMPLEX	Base-Fixed Mobile		7MED65D	
79-80	1039-1040	Mobile Fixed	EMS	7MED66	
1000	SIMPLEX	Base-Fixed Mobile	Line	7MED66D	
279-280	1239-1240	Mobile Fixed	Mobile Data	7DATA69	90.531(a)(1)(i)
213-200	SIMPLEX	Base-Fixed Mobile	WOONE Data	7DATA69D	30.331(4)(1)(1)
681-682	1641-1642	Mobile Fixed	Calling Channel	7CALL70	90.531(a)(1)(ii)
001-002	SIMPLEX	Base-Fixed Mobile	Odining Orlannon	7CALL70D	30.301(a)(1)(1)
657-658	1617-1618	Mobile Fixed	General Public Safety	7TAC71	90.531(a)(1)(iii)
001-000	SIMPLEX	Base-Fixed Mobile	Service	7TAC71D	50.50 τ(α)(τ)(ιιι)
737-738	1697-1698	Mobile Fixed	General Public Safety	7TAC72	90.531(a)(1)(iii)
101 100	SIMPLEX	Base-Fixed Mobile	Service	7TAC72D	σσ.σστ(α)(τ)(ιιι)
817-818	1777-1778	Mobile Fixed	General Public Safety	7TAC73	90.531(a)(1)(iii)
017-010	SIMPLEX	Base-Fixed Mobile	Service	7TAC73D	30.30 1(a)(1)(III)
897-898	1857-1858	Mobile Fixed	General Public Safety	7TAC74	90.531(a)(1)(iii)
001-000	SIMPLEX	Base-Fixed Mobile	Service	7TAC74D	30.33 1(a)(1)(III)
761-762	1721-1722	Mobile Fixed	General Public Safety	7TAC75	

	SIMPLEX	Base-Fixed Mobile	Service	7TAC75D	
841-842	1801-1802	Mobile Fixed	General Public Safety	7TAC76	
041-042	SIMPLEX	Base-Fixed Mobile	Service	7TAC76D	
937-938	1897-1898	Mobile Fixed	Other Public Safety Service	7GTAC77	
337-330	SIMPLEX	Base-Fixed Mobile	Other Fublic Galety Gervice	7GTAC77D	
881-882	1841-1842	Mobile Fixed	Mobile Repeater (M03 Use	7MOB79	
001-002	SIMPLEX	Base-Fixed Mobile	Primary)	7MOB79D	
801-802	-802 1761-1762 Mobile Fixed Law Enforcement		7LAW81		
001-002	SIMPLEX	Base-Fixed Mobile	Law Lillorcement	7LAW81D	
857-858	1817-1818	Mobile Fixed	Law Enforcement	7LAW82	
037-030	SIMPLEX Base-Fixed Mobile	7LAW82D			
721-722	1681-1682	Mobile Fixed	Fire	7FIRE83	
121-122	SIMPLEX	Base-Fixed Mobile	1 116	7FIRE83D	
777-778	1737-1738	Mobile Fixed	Fire	7FIRE84	
111-110	SIMPLEX	Base-Fixed Mobile	1 110	7FIRE84D	
641-682	1601-1602	Mobile Fixed	EMS	7MED86	
041-002	SIMPLEX	Base-Fixed Mobile	LIVIO	7MED86D	
697-698	1657-1658	Mobile Fixed	EMS	7MED87	
097-090	SIMPLEX	Base-Fixed Mobile	LIVIS	7MED87D	
921-922	1881-1882	Mobile Fixed	Mobile Data	Mahila Data 7DATA89	90.531(a)(1)(i)
321-322	SIMPLEX	Base-Fixed Mobile	WIODIIE Data	7DATA89D	30.33 1(a)(1)(l)

Project 25 Common Air Interface Interoperability channel parameters

Certain common P25 parameters need to be defined to ensure digital radios operating on the 700 MHz Interoperability Channels can communicate. This is analogous to defining the common CTCSS tone used on NPSPAC analog Interoperability channels.

Network Access Code

In the project 25 Common Air Interface definition, the Network Access Code is analogous to the use of CTCSS and CDCSS signals in analog radio systems. It is a code transmitted in the pre-amble of the P25 signal and repeated periodically throughout the transmission. Its purpose is to provide selective access to and maintain access to a receiver. It is also to block nuisance and other co-channel signals. There are up to 4096 of these NAC codes. For ease of migration in other frequency bands, a NAC code table was developed which shows a mapping of CTCSS and CDCSS signals into corresponding NAC codes. Document TIA/EIA TSB102.BAAC contains NAC code table and other Project 25 Common Air Interface Reserve Values.

Use of corresponding code \$293.00 is required for the 700 MHz Interoperability Channel NAC code.

Talk group ID

In the project 25 Common Air Interface definition, the Talk group ID on conventional channels is analogous to the use of talk groups in trunking. In order to ensure that all users can communicate, all units should use a common Talk group ID.

Recommendation: Use P25 default value for Talk group ID = \$0001

Manufacturer's ID

The Project 25 Common Air Interface allows the ability to define manufacturer specific functions. In order to ensure that all users can communicate, all units should not use a specific Manufacturer's ID, but should use the default value of \$00.

Message ID

The Project 25 Common Air Interface allows the ability to define specific message functions. In order to ensure that all users can communicate, all units should use the default Message ID for unencrypted messages of \$00000000000000000000.

Encryption Algorithm ID and Key ID

The Project 25 Common Air Interface allows the ability to define specific encryption algorithms and encryption keys. In order to ensure that all users can communicate, encryption should not be used on Interoperability Channels. All units should use the default Algorithm ID for unencrypted messages of \$80 and default Key ID for unencrypted messages 0000.

Appendix F NCC 700 MHz Pre-Assignment Rules/Recommendations

Introduction

A process for doing the initial block assignments of 700 MHz channels before details of actual system deployments is required. In this initial phase, there is little actual knowledge of what specific equipment is to be deployed and where the sites will be. As a result, a high level simplified method is proposed to establish guidelines for frequency coordination. When actual systems are deployed, additional details will be known and the system designers will be required to select specific sites and supporting hardware to control interference.

Overview

Assignments will be based on a defined service area of each applicant. For Public Safety entities this will normally be a geographically defined area such as city, county or by a data file consisting of line segments creating a polygon that encloses the defined area.

For co-channel assignments, the $40dB\mu$ contour will be allowed to extend beyond the defined service area by 3 to 5 miles, depending on the type of environment, urban, suburban or low density. The interfering co-channel 5 dB μ will be allowed to touch but not overlap the 40 dB μ contour of the system being evaluated. All contours are (50,50).

For adjacent and alternate channels, the interfering channels 60 dBμ will be allowed to touch but not overlap the 40 dBμ contour of the system being evaluated. All contours are (50,50).

7.4.1.1 Discussion

The FCC limits the maximum field strength to 40 dB relative to $1\mu V/m$ (customarily denoted as 40 dB μ). It is assumed that this limitation will be applied similarly to the way it is applied in the 821-

824/866/869 MHz band. That is, a 40 dBμ field strength can be deployed up to a defined distance from the edge of the service area, based on the size of the service area or type of applicant, i.e. city, county or statewide system. This is important as the potential for interference from CMRS infrastructure demands that public safety systems have adequate margins for reliability in the presence of interference. The value of 40 dBμ corresponds to a signal of -92.7 dBm, received by a half-wavelength dipole (λ/2) antenna. The thermal noise floor for a 6.25 kHz receiver would be in the range of -126 dBm, so there is a margin of approximately 33 dB available for "noise limited" reliability. Figure 1 shows show the various interfering sources and how they accumulate to form a composite noise floor that can be used to determine the "reliability" or probability of achieving the desired performance in the presence of various interfering sources with differing characteristics.

Allowing for a 3 dB reduction in the available margin due to CMRS OOBE noise lowers the reliability and/or the channel performance of Public Safety systems. TIA TR8 made this allowance during the meetings in Mesa, AZ, January 2001. In addition, there are various channel bandwidths with different performance criteria and unknown adjacent and alternate channel assignments need to be accounted for. The co-channel and adjacent/alternate sources are shown in the right hand side of Figure 1. There would be a single co-channel source, but potentially several adjacent or alternate channel sources involved.

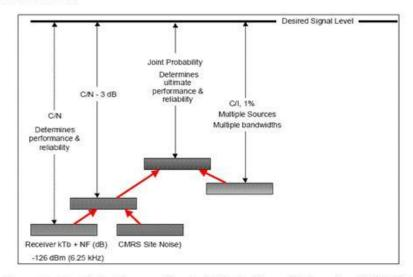


Figure 1 - Interfering Sources Create A "Noise" Level Influencing Reliability

It is recommended that co-channel assignments limit the C/I at the edge (worst case mile) be sufficient to limit that interference to <1%. A C/I ratio of 26.4 dB plus the required capture value required to achieve this goal.. A 17 - 20 dB C/N is required to achieve channel performance. Table 1 shows estimated performance considering the 3 dB noise floor rise at the 40 dBμ signal level. Performance varies due to the different Cf/N requirements of the different modulations and channel bandwidths. These values are appropriate for a mobile on the street, but are considerably short to provide reliable communications to portables inside buildings.

Channel Bandwidth	6.25 kHz	12.5 kHz	12.5 kHz	25.0 kHz
Receiver ENBW (kHz)	6	6	9	18
Noise Figure(10 dB)	10	10	10	10
Receiver Noise Floor (dBm)	-126.22	-126.22	-124.46	-121.45
Rise in Noise Floor (dB)	3.00	3.00	3.00	3.00
New Receiver Noise Floor (dB)	-123.22	-123.22	-121.46	-118.45
40 dBu = -92.7 dBm	-92.7	-92.7	-92.7	-92.7
Receiver Capture (dB)	10.0	10.0	10.0	10.0
Noise Margin (dB)	30.52	30.52	28.76	25.75
C/N Required for DAQ = 3	17.0	17.0	18.0	20.0
C/N Margin (dB)	13.52	13.52	10.76	5.75
Standard deviation (8 dB)	8.0	8.0	8.0	8.0
Z	1.690	1.690	1.345	0.718
Noise Reliability (%)	95.45%	95.45%	91.06%	76.37%
C/I for <1% prob of capture	36.4	36.4	36.4	36.4
I (dBu)	3.7	3.7	3.7	3.7
I (dBm)	-129.0	-129.0	-129.0	-129.0
Joint Probability (C & I)	94.2%	94.2%	90.4%	75.8%

Table 1 Joint Probability For Project 25, 700 MHz Equipment Configurations.

To analyze the impact of requiring portable in building coverage, several scenarios are presented. The different scenarios involve a given separation from the desired sites. Then the impact of simulcast is included to show that the 40 dB μ must be able to fall outside the edge of the service area. From the analysis, recommendations of how far the 40 dB μ extensions should be allowed to occur are made.

Table 2 Estimates urban coverage where simulcast is required to achieve the desired portable in building coverage. Several assumptions are required to use this estimate.

- Distance from the location to each site. Equal distance is assumed.
- CMRS noise is reduced when entering buildings. This is not a guarantee as the type of
 deployments is unknown. It is possible that CMRS units may have transmitters inside
 buildings. This could be potentially a large contributor unless the CMRS OOBE is suppressed
 to TIA's most recent recommendation and the "site isolation" is maintained at 65 dB minimum.
- The 40 dB
 is allowed to extend beyond the edge of the service area boundary.
- Other configurations may be deployed utilizing additional sites, lower tower heights, lower ERP and shorter site separations.

Estimated Performance at 2.	5 miles from	each site		
Channel Bandwidth	6.25 kHz	12.5 kHz	12.5 kHz	25.0 kHz
Receiver Noise Floor (dBm)	-126.20	-126.20	-124.50	-118.50
Signal at 2.5 miles (dBm)	-72.7	-72.7	-72.7	-72.7
Margin (dB)	53.50	53.50	51.80	45.80
C/N Required for DAQ = 3	17.0	17.0	18.0	20.0
Building Loss (dB)	20	20	20	20
Antenna Loss (dBd)	8	8	8	8

Reliability Margin	8.50	8.50	5.80	-2.20
Z	1.0625	1.0625	0.725	-0.275
Single Site Noise Reliability (%)	85.60%	85.60%	76.58%	39.17%
Simulcast with 2 sites	97.93%	97.93%	94.51%	62.99%
Simulcast with 3 sites	99.70%	99.70%	98.71%	77.49%
Simulcast with 4 sites	99.96%	99.96%	99.70%	86.30%

Table 2, Estimated Performance From Site(s) 2.5 Miles From Typical Urban Buildings.

Table 2 shows for the example case of 2.5 miles that simulcast is required to achieve public safety levels of reliability. The difference in performance margin requirements would require more sites and closer site-to-site separation for wider bandwidth channels.

Figures 2 and 3 show how the configurations would potentially be deployed for a typical site with 240 Watts ERP. This is based on:

 • 75 Watt transmitter,
 18.75 dBW

 • 200 foot tower
 +10.0 dBd

 • 10 dBd 180 degree sector antenna
 +10.0 dBd

 • 5 dB of cable/filter loss.
 -5.0 dB

 23.75 dBW ≈ 240 Watts (ERPd)

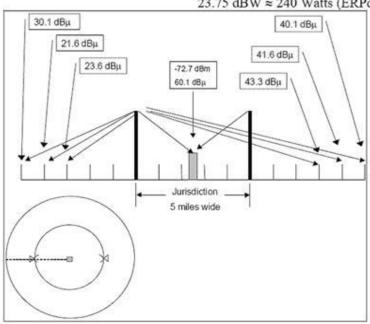


Figure 2 - Field Strength From Left Most Site.

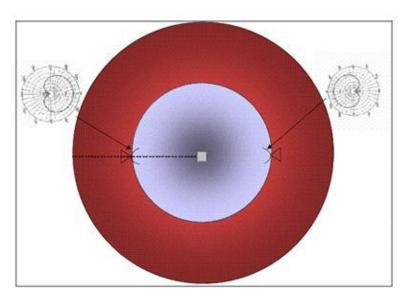


Figure 3 - Antenna Configuration Required To Limit Field Strength Off "Backside"

Figure 2 is for an urbanized area with a jurisdiction of a 5-mile circle. To provide the necessary coverage to portables in buildings at the center of the jurisdiction requires that the sites be placed along the edge of the service area utilizing direction antennas oriented toward the center of the service area (Figure 3). In this case, at 5 miles beyond the edge of the service area, the sites would produce composite field strength of approximately 40 dBμ. Since one site is over 10 dB dominant, the contribution from the other site is not considered. The control of the field strength behind the site relies on a 20 dB antenna with a Front to Back Ratio (F/B) specification as shown in Figure 3. This performance may be optimistic due to backscatter off local obstructions in urbanized areas. However, use of antennas on the sides of buildings can assist in achieving better F/B ratios and the initial planning is not precise enough to prohibit using the full 20 dB.

The use of a single site at the center of the service area is not normally practical. To provide the necessary signal strength at the edge of the service area would produce field strength 5 miles beyond in excess of 44 dB μ . However, if the high loss buildings were concentrated at the service area's center, then potentially a single site could be deployed, assuming that the building loss sufficiently decreases near the edge of the service area allowing a reduction in ERP to achieve the desired reliability.

The down tilting of antennas to control the 40 dBμ is not practical as the difference in angular discrimination from a 200-foot tall tower at 2.5 miles and 10 miles is approximately 0.6 degrees.

Tables 3 and 4 represent the same configuration, but for less dense buildings. In these cases, the distance to extend the 40 dBm can be determined from Table Z. Recommendations are made in Table 6.

Estimated Per	formance at 3	.5 miles from e	ach site	100
Channel Bandwidth	6.25 kHz	12.5 kHz	12.5 kHz	25.0 kHz
Receiver Noise Floor (dBm)	-126.20	-126.20	-124.50	-118.50
Signal at 2.5 miles (dBm)	-77.7	-77.7	-77.7	-77.7
Margin (dB)	48.50	48.50	46.80	40.80
C/N Required for DAQ = 3	17.0	17.0	18.0	20.0
Building Loss (dB)	15	15	15	15
Antenna Loss (dBd)	8	8	8	8
Reliability Margin	8.50	8.50	5.80	-2.20
Z	1.0625	1.0625	0.725	-0.275
Single Site Noise Reliability (%)	85.60%	85.60%	76.58%	39.17%
Simulcast with 2 sites	97.93%	97.93%	94.51%	62.99%
Simulcast with 3 sites	99.70%	99.70%	98.71%	77.49%
Simulcast with 4 sites	99.96%	99.96%	99.70%	86.30%

Table 3 - Lower Loss Buildings, 3.5 Mile From Site(s)

Estimated Per	formance at 5	.0 miles from e	ach site	a van van man
Channel Bandwidth	6.25 kHz	12.5 kHz	12.5 kHz	25.0 kHz
Receiver Noise Floor (dBm)	-126.20	-126.20	-124.50	-118.50
Signal at 2.5 miles (dBm)	-82.7	-82.7	-82.7	-82.7
Margin (dB)	43.50	43.50	41.80	35.80
C/N Required for DAQ = 3	17.0	17.0	18.0	20.0
Building Loss (dB)	10	10	10	10
Antenna Loss (dBd)	8	8	8	8
Reliability Margin	8.50	8.50	5.80	-2.20
Z	1.0625	1.0625	0.725	-0.275
Single Site Noise Reliability (%)	85.60%	85.60%	76.58%	39.17%
Simulcast with 2 sites	97.93%	97.93%	94.51%	62.99%
Simulcast with 3 sites	99.70%	99.70%	98.71%	77.49%
Simulcast with 4 sites	99.96%	99.96%	99.70%	86.30%

Table 4 - Low Loss Buildings, 5.0 Miles From Site(s)

Note that the receive signals were adjusted to offset the lowered building penetration loss. This produces the same numerical reliability results, but allows increasing the site to building separation and this in turn lowers the magnitude of the "overshoot" across the service area.

Table 5 shows the field strength for a direct path and for a path reduced by a 20 dB F/B antenna. This allows the analysis to be simplified for the specific example being discussed.

Overshoot Distance (mi)	Field Strength (dBµ)	20 dB F/B (dBμ)
1	73.3	53.3
2	63.3	43.3
2.5	60.1	40.1
3	57.5	37.5
4	53,3	33.5
5	50.1	30.1

10	40.1	
11	38.4	
12	37.5	
13	36.0	
14	34.5	
15	33.0	

Table 5 - Field Strength Vs. Distance From Site

This allows the overshoot to be 11 miles so the extension of the 40 dbm can be 4 miles for suburbanized territory. For the more rural territory, the limit is the signal strength off the back of the antenna. So the result is that for various types of urbanized areas the offset of the 40 dbm should be:

Type of Area	Extension (mi.)
Urban (20 dB Buildings)	5
Suburban (15 dB Buildings)	4
Rural (10 dB Buildings)	3

Table 6 - Recommended Extension Distance Of 40 Dbu Field Strength

The 40 dB μ can then be constructed based on the defined service area without having to perform an actual prediction. Since the 40 dB μ is beyond the edge of the service area, some relaxation in the level of I is reasonable. Therefore a 35 dB ration is recommended and is consistent with what is currently being licensed in the 821-824/866-869 MHz Public Safety band.

Co-Channel Recommendation

- Allow the constructed 40 dB
 μ (50,50) to extend beyond the edge of the defined service area by the distance indicated in Table 6.
- Allow the Interfering 5 dBµ (50,50) to intercept but not overlap the 40 dBµ contour.

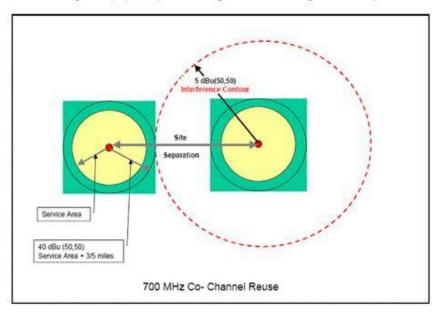


Figure 4 - Co-Channel Reuse Criterion

Adjacent and alternate Channel Considerations

Adjacent and alternate channels are treated as being noise sources that alter the composite noise floor of a victim receiver. Using the 47 CFR § 90.543 values of ACCP can facilitate the coordination of adjacent and alternate channels. The C/I requirements for <1% interference can be reduced by the value of ACCPR. For example to achieve an X dB C/I for the adjacent channel that is -40 dBc a C/I of [X-40] dB is required. Where the alternate channel ACP value is -60 dBc, then the C/I = [X-60] dB is the goal for assignment(s). There is a compounding of interference energy, as there are numerous sources, i.e. co channel, adjacent channels and alternate channels plus the noise from CMRS OOBE.

There is insufficient information in 47 CFR § 90.543 to include the actual receiver performance. Receivers typically have "skirts" that allow energy outside the bandwidth of interest to be received. In addition, the FCC defines ACCP differently than does the TIA. The term used by the FCC is the same as the TIA definition of ACP. The subtle difference is that ACCP defines the energy intercepted by a defined receiver filter. ACP defines the energy in a measured bandwidth that is typically wider than the receiver. As a result, the FCC values are optimistic at very close spacing and somewhat pessimistic at wider spacing, as the typical receiver filter is less than the channel bandwidth.

In addition, as a channel bandwidth is increased, the total noise is allowed to rise, as it is initially defined in a 6.25 kHz channel bandwidth. However, the effect is diminished at very close spacing as the noise is rapidly falling off. At greater spacing, the noise is essentially flat and the receiver's filter limits the noise to the specified 3 dB rise in the thermal noise floor.

Digital receivers tend to be less tolerant to interference than analog. Therefore a 3 dB reduction in the C/(I+N) can reduce a DAQ = 3 to a DAQ = 2 which is threshold to complete receiver muting. Therefore at least 17 dB plus the margin for keeping the interference below 1% probability requires a total margin of 43.4 dB. However, this margin would be at the edge of the service area and the 40 dB μ is allowed to extend past the edge of the service area.

Frequency drift is controlled by the FCC requirement for 0.4-ppm stability when locked. This equates to approximately a 1 dB standard deviation, which is negligible when associated with the recommended initial lognormal standard deviation of 8 dB and can be ignored.

Project 25 requires that a transceiver receiver have an ACIPR of 60 dB. This implies that an ACCPR \geq 65 dB will exist for a "companion receiver". A companion receiver is one that is designed for the specific modulation. At this time the highest likelihood is that receivers will be deploying the following receiver bandwidths at the following channel bandwidths.

Estimated Receiver Parameters				
Channel Bandwidth	Receiver Bandwidth			
6.25 kHz	5.5 kHz			
12.5 kHz	5.5 or 9 kHz			
25 kHz	18.0 kHz			

Table 7 - Estimated Receiver Parameters

Based on 47 CFR ¶ 90.543 and the P25 requirement for an ACCPR ≥ 65 dB into a 6.0 kHz channel bandwidth and leaving room for a migration from Phase 1 to Phase 2, allows for making the simplifying assumption that 65 dB ACCPR is available for both adjacent 25 kHz block.

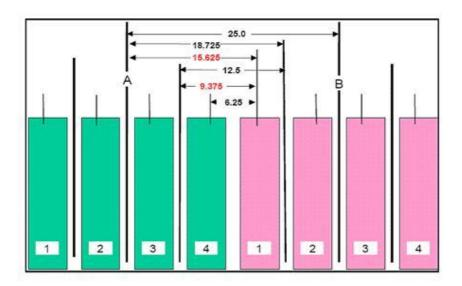


Figure 5, Potential Frequency Separations

Base initial (presorts) on 25 kHz channels. This provides the maximum flexibility by using 65 dB ACCPR for all but one possible combination of 6.25 kHz channels within the 25 kHz allotment.

Case	ACCPR
25 kHz	65 dB
18.725 kHz	65 dB
15.625 kHz	>40 dB
12.5 kHz	65 dB
9.375 kHz	>40 dB
6.25 kHz	65 dB

Table 8 - ACCPR Values For Potential Frequency Separations

All cases meet or exceed the FCC requirement. The most troublesome cases occur where the wider bandwidths are working against a Phase 2 narrowband 6.25 kHz channel. If system designers keep this consideration in mind and move the edge 6.25 kHz channels inward on their own systems, then a constant value of 65 dB ACCPR can be applied across all 25 kHz channels regardless of what is eventually deployed.

For other blocks, it must be assumed that transmitter filtering in addition to transmitter performance improvements with greater frequency separation will further reduce the ACCPR.

Therefore it is recommended that a consistent value of 65 dB ACCPR be used for coordinating adjacent 25 kHz channel blocks. Rounding to be conservative due to the possibility of multiple sources allows the "I" contour to be approximately 20 dB above the 40 dB μ contour, 60 dB μ .

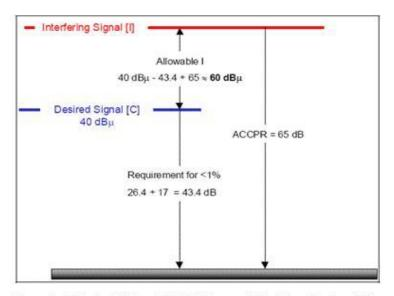


Figure 6 - Adjusted Adjacent 25 kHz Channel Interfering Contour Value

An adjacent Interfering (25 kHz) channel shall be allowed to have its 60 dBµ (50,50) contour touch but not overlap the 40 dBµ (50,50) contour of a system being evaluated. Evaluations should be made in both directions.

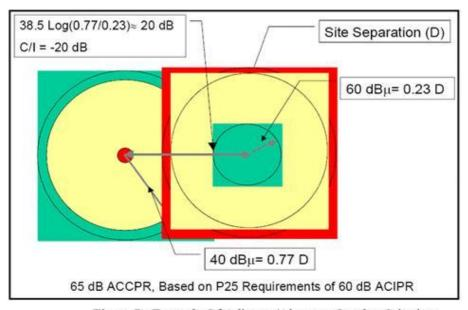


Figure 7 - Example Of Adjacent/Alternate Overlap Criterion

This simple method is only adequate for presorting large blocks to potential entities. A more detailed analysis should be executed in the actual design phase to take all the issues into consideration. Additional factors that should be considered include:

- · Degree of Service Area Overlap
- Different size of Service Areas
- · Different ERP's and HAAT's
- · Actual Terrain and Land Usage
- · Differing User Reliability Requirements
- Migration from Project 25 Phase 1 to Phase 2
- Actual ACCP
- Balanced Systems
- Mobiles vs. Portables
- Use of voting
- Use of simulcast
- · Radio specifications
- Simplex Operation
- Future unidentified requirements.

Special attention needs to be paid to the use of simplex operation. In this case, an interferer can be on an offset adjacent channel and in extremely close proximity to the victim receiver. This is especially critical in public safety where simplex operations are frequently used at a fire scene or during police operation. This type operation is also quite common in the lower frequency bands. In those cases, evaluation of base-to-base as well as mobile-to-mobile interference should be considered and evaluated.

Carrier to Interference Requirements

There are two different ways that interference is considered.

- Co Channel
- Adjacent and Alternate Channels

Both involve using a C/I ratio. The C/I ratio requires a probability be assigned. For example, a 10% Interference is specified; the C/I implies 90% probability of successfully achieving the desired ratio. At 1% interference, means that there is a 99% probability of achieving the desired C/I.

$$\frac{C}{I}\% = \frac{1}{2} \bullet erfc \left(\frac{\frac{C}{I} \text{ margin}}{2\sigma} \right)$$
 (1)

This can also be written in a form using the standard deviate unit (Z). In this case the Z for the desired probability of achieving the C/I is entered. For example, for a 90% probability of achieving the necessary C/I, Z = 1.28.

$$\frac{C}{I}\% = Z \cdot \sqrt{2} \cdot \sigma \tag{2}$$

The most common requirements for several typical lognormal standard deviations (σ) are included in the following table based on Equation (2).

Location Standard Deviation (σ) dB	5.6	6.5	8	10
Probability %				
10%	10.14 dB	11.77 dB	14.48 dB	18.10 dB
5%	13.07 dB	15.17 dB	18.67 dB	23.33 dB
4%	13.86 dB	16.09 dB	19.81 dB	24.76 dB
3%	14.90 dB	17.29 dB	21.28 dB	26.20 dB
2%	16.27 dB	18.88 dB	23.24 dB	29.04 dB
1%	18.45 dB	21.42 dB	26.36 dB	32.95 dB
4.74	10.10.00	2111230		100 M 100 M 1

Table A1 - Probability Of Not Achieving C/I For Various Location Lognormal Standard Deviations

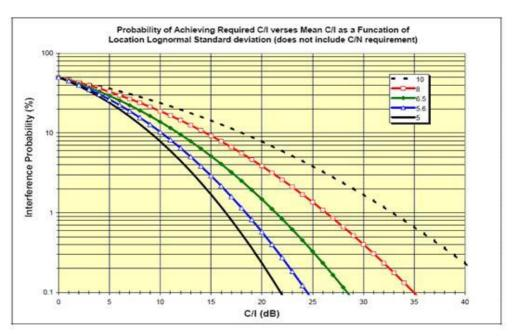


Figure A1, Probability Of Achieving Required C/I As A Function Of Location Standard Deviation

For co-channel the margin needs to include the "capture" requirement. When this is done, then a 1% probability of co channel interference can be rephrased to mean, there is a 99% probability that the "capture ratio" will be achieved. The capture ratio varies with the type of modulation. Older analog equipment has a capture ratio of approximately 7 dB. Project 25 FDMA is specified at 9 dB. Figure A1 shows the C/I requirement without including the capture requirement.

The 8 dB values for lognormal location standard deviation is reasonable when little information is available. Later when a detailed design is required, additional details and high-resolution terrain and land usage databases will allow a lower value to be used. The TIA recommended value is 5.6 dB. This provides the additional flexibility necessary to complete the design

To determine the desired probability that both the C/N and C/I will be achieved requires that a joint probability be determined. Figure A2 shows the effects of a family of various levels of C/N reliability and the joint probability (Y-axis) in the presence of various probabilities of Interference. Note that at 99% reliability with 1% interference (X-axis) that the reduction is nearly the difference. This is because the very high noise reliability is degraded by the interference, as there is little probability that the noise criterion will not be satisfied. At 90%, the 1% interference has a greater likelihood that it will occur simultaneously when the noise criterion not being met, resulting is a less degradation of the 90%

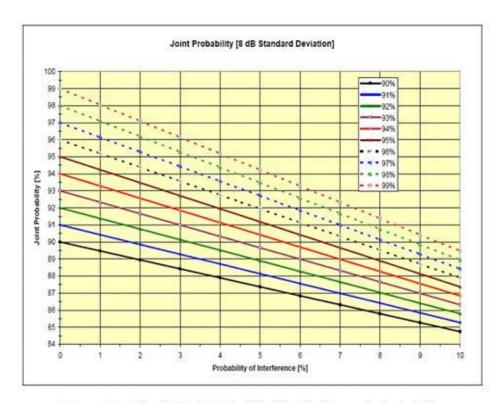


Figure A2 - Effect Of Joint Probability On The Composite Probability

For adjacent and alternate channels, the channel performance requirement must be added to the C/I ratio. When this is applied, then a 1% probability of adjacent/alternate channel interference can be rephrased to mean, there is a 99% probability that the "channel performance ratio" will be achieved.

APPENDIX G Region 18 – Louisiana Channel Allotments

R18 (Louisiana) CAPRAD Repack 2008: Assignments by Parish

Parish	Channel Assignment
Acadia Parish	97-100 245-248 369-372 453-456 493-496 549-552 597-600 637-640 781-784
Allen Parish	81-84 257-260 445-448 569-572 609-612 661-664 877-880
Ascension Parish	121-124 241-244 341-344 389-392 429-432 477-480 529-532 569-572 625-628 705-708 745-748 909-912
Assumption Parish	133-136 457-460 501-504 541-544 821-824
Avoyelles Parish	85-88 201-204 241-244 409-412 449-452 509-512 561-564 717-720 797-800 837-840

Beauregard Parish	201-204 249-252 385-388 457-460 497-500 601-604 713-716 797-800
Bienville Parish	321-324 409-412 453-456 497-500 565-568 605-608 701-704
Bossier Parish	17-20 57-60 133-136 177-180 217-220 257-260 297-300 341-344 397-400 461-464 505-508 557-560 617-620 709-712 785-788 837-840 877-880 917-920
Caddo Parish	45-48 121-124 161-164 201-204 241-244 289-292 329-332 373-376 437-440 481-484 533-536 625-628 677-680 749-752 793-796 861-864 901-904

R18 (Louisiana) CAPRAD Repack 2008: Assignments by Parish

Calcasieu Parish	17-20 57-60 125-128 169-172 209-212 281-284 325-328 377-380 425-428 465-468 505-508 545-548 589-592 629-632 701-704 741-744 789-792 865-868 905-908 945-948
Caldwell Parish	133-136 201-204 293-296 341-344 461-464 509-512
Cameron Parish	293-296 349-352 397-400 521-524 613-616 669-672
Catahoula Parish	41-44 353-356 417-420 497-500 549-552 625-628 749-752
Claiborne Parish	213-216 361-364 401-404 477-480 525-528 585-588 833-836 913-916

Concordia Parish	169-172 285-288 325-328 429-432 525-528 637-640 677-680 821-824 869-872
De Soto Parish	349-352 405-408 449-452 489-492 545-548 597-600 637-640
East Baton Rouge Parish	17-20 89-92 161-164 213-216 281-284 321-324 365-368 405-408 445-448 493-496 545-548 589-592 669-672 713-716 753-756 793-796 833-836 901-904 941-944
East Carroll Parish	129-132 361-364 421-424 525-528 609-612 861-864
East Feliciana Parish	57-60 97-100 473-476 513-516 581-584 621-624 661-664 701-704

R18 (Louisiana) CAPRAD Repack 2008: Assignments by Parish

Evangeline Parish	173-176 213-216 333-336 389-392 433-436 517-520 621-624 709-712	To fife was a Davi sh	81-84 137-140 177-180 245-248 285-288 337-340 377-380 425-428 469-472
Franklin Parish	89-92 377-380 473-476 537-540 617-620 705-708 789-792 917-920	Jefferson Parish	525-528 573-576 621-624 661-664 701-704 741-744 793-796 861-864 905-908
Grant Parish	245-248 289-292 329-332 369-372 457-460 601-604 753-756 793-796 913-916	Jefferson Davis Parish	945-948 49-52 137-140 413-416 473-476 557-560 753-756 917-920
Iberia Parish	173-176 257-260 353-356 469-472 509-512 553-556 593-596 633-636	La Salle Parish	97-100 393-396 441-444 489-492 569-572 609-612 665-668
	797-800 837-840 877-880 917-920		57-60 121-124 165-168 209-212
Iberville Parish	53-56 205-208 373-376 413-416 521-524 577-580 865-868	Lafayette Parish	281-284 321-324 377-380 417-420 461-464 501-504 541-544 585-588 625-628
121-124 365-368 445-448 Jackson Parish 541-544 589-592 677-680 909-912			625-628 665-668 705-708 749-752 789-792 829-832 901-904 941-944

R18 (Louisiana) CAPRAD Repack 2008: Assignments by Parish

Lafourche Parish	57-60 201-204 349-352 401-404 441-444 481-484 533-536 613-616 677-680 829-832 873-876
Lincoln Parish	41-44 129-132 205-208 249-252 349-352 389-392 429-432 489-492 549-552 637-640 825-828
Livingston Parish	45-48 129-132 253-256 329-332 397-400 437-440 485-488 605-608 785-788 825-828
Madison Parish	57-60 253-256 389-392 513-516 561-564 629-632 745-748
Morehouse Parish	45-48 125-128 257-260 385-388 425-428 493-496 565-568 613-616 701-704 741-744 821-824 913-916

Natchitoches Parish	49-52 89-92 137-140 209-212 253-256 337-340 377-380 513-516 553-556 669-672
Orleans Parish	17-20 89-92 161-164 213-216 257-260 297-300 353-356 417-420 461-464 501-504 541-544 581-584 633-636 673-676 713-716 753-756 821-824 869-872
Ouachita Parish	13-16 53-56 93-96 165-168 217-220 285-288 325-328 373-376 413-416 481-484 533-536 577-580 621-624 661-664 709-712 757-760 797-800 837-840 877-880 941-944

R18 (Louisiana) CAPRAD Repack 2008: Assignments by Parish

Plaquemines Parish	49-52 121-124 389-392 453-456 493-496 549-552 589-592
Pointe Coupee Parish	177-180 337-340 381-384 421-424 465-468 537-540 613-616
Rapides Parish	17-20 57-60 121-124 165-168 281-284 321-324 361-364 425-428 469-472 541-544 593-596 633-636 701-704 741-744 785-788 825-828 865-868 905-908 945-948
Red River Parish	421-424 473-476 573-576 717-720 869-872
Richland Parish	209-212 333-336 401-404 453-456 501-504 553-556 593-596 669-672 717-720

Sabine Parish	41-44 129-132 285-288 325-328 417-420 465-468 569-572 705-708 789-792
St. Bernard Parish	321-324 361-364 405-408 445-448 509-512 557-560 913-916
St. Charles Parish	169-172 369-372 409-412 513-516 561-564
St. Helena Parish	201-204 353-356 417-420 633-636 677-680 869-872
St. James Parish	97-100 381-384 421-424 465-468 597-600
St. John the Baptist Parish	357-360 505-508 585-588 637-640 717-720 757-760
St. Landry Parish	45-48 129-132 253-256 297-300 345-348 401-404 477-480 529-532 605-608 673-676 757-760 873-876 913-916

R18 (Louisiana) CAPRAD Repack 2008: Assignments by Parish

St. Martin Parish	13-16 93-96 217-220 289-292 393-396 489-492 565-568 741-744	
St. Mary Parish	49-52 249-252 329-332 385-388 425-428 525-528 581-584 621-624 661-664 709-712 781-784 861-864	:
St. Tammany Parish	53-56 125-128 205-208 325-328 393-396 433-436 489-492 553-556 601-604 781-784 837-840 877-880 917-920	
Tangipahoa Parish	13-16 93-96 217-220 293-296 345-348 385-388 449-452 497-500 537-540 593-596 709-712 749-752	
Tensas Parish	137-140 213-216 365-368 405-408 445-448 589-592 833-836	

Terrebonne Parish	41-44 85-88 125-128 165-168 209-212 281-284 321-324 365-368 433-436 473-476 517-520 557-560 629-632 669-672 749-752 789-792 901-904 941-944
Union Parish	81-84 137-140 177-180 241-244 337-340 465-468 517-520 557-560 601-604 785-788 901-904
Vermilion Parish	41-44 85-88 361-364 437-440 481-484 533-536 573-576 677-680 717-720 821-824 869-872 909-912

R18 (Louisiana) CAPRAD Repack 2008: Assignments by Parish

Vernon Parish	177-180 217-220 293-296 353-356 397-400 437-440 485-488 533-536 585-588 625-628 677-680 749-752 833-836
Washington Parish	373-376 413-416 457-460 509-512 565-568 629-632 865-868
Webster Parish	125-128 165-168 245-248 285-288 333-336 385-388 441-444 485-488 537-540 629-632 673-676 745-748 797-800
West Baton Rouge Parish	41-44 81-84 137-140 453-456 557-560 601-604
West Carroll Parish	85-88 173-176 297-300 353-356 437-440 485-488
West Feliciana Parish	49-52 293-296 357-360 481-484 573-576 917-920

Winn Parish	173-176 357-360 433-436 529-532 581-584 713-716 781-784 829-832 873-876
-------------	---

Channel	Parish Assignment
13-16	Ouachita Parish St. Martin Parish Tangipahoa Parish
17-20	Bossier Parish Calcasieu Parish East Baton Rouge Parish Orleans Parish Rapides Parish
41-44	Catahoula Parish Lincoln Parish Sabine Parish Terrebonne Parish Vermilion Parish West Baton Rouge Parish
45-48	Caddo Parish Livingston Parish Morehouse Parish St. Landry Parish
49-52	Franklin Parish Jefferson Davis Parish Natchitoches Parish Plaquemines Parish St. Mary Parish West Feliciana Parish
53-56	Iberville Parish Ouachita Parish St. Tammany Parish
57-60	Bossier Parish Calcasieu Parish East Feliciana Parish Lafayette Parish Lafourche Parish Madison Parish Rapides Parish
81-84	Allen Parish Jefferson Parish Union Parish West Baton Rouge Parish
85-88	Avoyelles Parish Terrebonne Parish Vermilion Parish West Carroll Parish
89-92	East Baton Rouge Parish Franklin Parish Natchitoches Parish Orleans Parish

$\overline{}$	
93-96	Ouachita Parish St. Martin Parish Tangipahoa Parish
97-100	Acadia Parish East Feliciana Parish La Salle Parish St. James Parish
121-124	Ascension Parish Caddo Parish Jackson Parish Lafayette Parish Plaquemines Parish Rapides Parish
125-128	Calcasieu Parish Morehouse Parish St. Tammany Parish Terrebonne Parish Webster Parish
129-132	East Carroll Parish Lincoln Parish Livingston Parish Sabine Parish St. Landry Parish
133-136	Assumption Parish Bossier Parish Caldwell Parish
137-140	Jefferson Parish Jefferson Davis Parish Natchitoches Parish Tensas Parish Union Parish West Baton Rouge Parish
161-164	Caddo Parish East Baton Rouge Parish Orleans Parish
165-168	Lafayette Parish Ouachita Parish Rapides Parish Terrebonne Parish Webster Parish
169-172	Calcasieu Parish Concordia Parish St. Charles Parish
173-176	Evangeline Parish Iberia Parish West Carroll Parish Winn Parish

Bossier Parish Jefferson Parish Pointe Coupee Parish Union Parish Vernon Parish Avoyelles Parish Beauregard Parish Caddo Parish Caldwell Parish Lafourche Parish St. Helena Parish Lincoln Parish St. Tammany Parish Calcasieu Parish Lafayette Parish Natchitoches Parish Richland Parish
Beauregard Parish Caddo Parish Caldwell Parish Lafourche Parish St. Helena Parish Lincoln Parish St. Tammany Parish Calcasieu Parish Lafayette Parish Natchitoches Parish
205-208 Lincoln Parish St. Tammany Parish Calcasieu Parish Lafayette Parish Natchitoches Parish
Lafayette Parish 209-212 Natchitoches Parish
Terrebonne Parish
Claiborne Parish East Baton Rouge Parish 213-216 Evangeline Parish Orleans Parish Tensas Parish
Bossier Parish Ouachita Parish 217-220 St. Martin Parish Tangipahoa Parish Vernon Parish
Ascension Parish Avoyelles Parish Caddo Parish Union Parish
Acadia Parish Grant Parish Jefferson Parish Webster Parish
Beauregard Parish 249-252 Lincoln Parish St. Mary Parish
Livingston Parish Madison Parish Natchitoches Parish St. Landry Parish

257-260	Allen Parish Bossier Parish Iberia Parish Morehouse Parish Orleans Parish
281-284	Calcasieu Parish East Baton Rouge Parish Lafayette Parish Rapides Parish Terrebonne Parish
285-288	Concordia Parish Jefferson Parish Ouachita Parish Sabine Parish Webster Parish
289-292	Caddo Parish Grant Parish St. Martin Parish
293-296	Caldwell Parish Cameron Parish Tangipahoa Parish Vernon Parish West Feliciana Parish
297-300	Bossier Parish Orleans Parish St. Landry Parish West Carroll Parish
321-324	Bienville Parish East Baton Rouge Parish Lafayette Parish Rapides Parish St. Bernard Parish Terrebonne Parish
325-328	Calcasieu Parish Concordia Parish Ouachita Parish Sabine Parish St. Tammany Parish
329-332	Caddo Parish Grant Parish Livingston Parish St. Mary Parish
333-336	Evangeline Parish Richland Parish Webster Parish
337-340	Jefferson Parish Natchitoches Parish Pointe Coupee Parish Union Parish

341-344	Ascension Parish Bossier Parish Caldwell Parish
345-348	St. Landry Parish Tangipahoa Parish
349-352	Cameron Parish De Soto Parish Lafourche Parish Lincoln Parish
353-356	Catahoula Parish Iberia Parish Orleans Parish St. Helena Parish Vernon Parish West Carroll Parish
357-360	St. John the Baptist Parish West Feliciana Parish Winn Parish
361-364	Claiborne Parish East Carroll Parish Rapides Parish St. Bernard Parish Vermilion Parish
365-368	East Baton Rouge Parish Jackson Parish Tensas Parish Terrebonne Parish
369-372	Acadia Parish Grant Parish St. Charles Parish
373-376	Caddo Parish Iberville Parish Ouachita Parish Washington Parish
377-380	Calcasieu Parish Franklin Parish Jefferson Parish Lafayette Parish Natchitoches Parish
381-384	Pointe Coupee Parish St. James Parish
385-388	Beauregard Parish Morehouse Parish St. Mary Parish Tangipahoa Parish Webster Parish

389-392	Ascension Parish Evangeline Parish Lincoln Parish Madison Parish Plaquemines Parish
393-396	La Salle Parish St. Martin Parish St. Tammany Parish
397-400	Bossier Parish Cameron Parish Livingston Parish Vernon Parish
401-404	Claiborne Parish Lafourche Parish Richland Parish St. Landry Parish
405-408	De Soto Parish East Baton Rouge Parish St. Bernard Parish Tensas Parish
409-412	Avoyelles Parish Bienville Parish St. Charles Parish
413-416	Iberville Parish Jefferson Davis Parish Ouachita Parish Washington Parish
417-420	Catahoula Parish Lafayette Parish Orleans Parish Sabine Parish St. Helena Parish
421-424	East Carroll Parish Pointe Coupee Parish Red River Parish St. James Parish
425-428	Calcasieu Parish Jefferson Parish Morehouse Parish Rapides Parish St. Mary Parish
429-432	Ascension Parish Concordia Parish Lincoln Parish

433-436	Evangeline Parish St. Tammany Parish Terrebonne Parish Winn Parish
437-440	Caddo Parish Livingston Parish Vermilion Parish Vernon Parish West Carroll Parish
441-444	La Salle Parish Lafourche Parish Webster Parish
445-448	Allen Parish East Baton Rouge Parish Jackson Parish St. Bernard Parish Tensas Parish
449-452	Avoyelles Parish De Soto Parish Tangipahoa Parish
453-456	Acadia Parish Bienville Parish Plaquemines Parish Richland Parish West Baton Rouge Parish
457-460	Assumption Parish Beauregard Parish Grant Parish Washington Parish
461-464	Bossier Parish Caldwell Parish Lafayette Parish Orleans Parish
465-468	Calcasieu Parish Pointe Coupee Parish Sabine Parish St. James Parish Union Parish
469-472	Iberia Parish Jefferson Parish Rapides Parish
473-476	East Feliciana Parish Franklin Parish Jefferson Davis Parish Red River Parish Terrebonne Parish

477-480	Ascension Parish Claiborne Parish St. Landry Parish
481-484	Caddo Parish Lafourche Parish Ouachita Parish Vermilion Parish West Feliciana Parish
485-488	Livingston Parish Vernon Parish Webster Parish West Carroll Parish
489-492	De Soto Parish La Salle Parish Lincoln Parish St. Martin Parish St. Tammany Parish
493-496	Acadia Parish East Baton Rouge Parish Morehouse Parish Plaquemines Parish
497-500	Beauregard Parish Bienville Parish Catahoula Parish Tangipahoa Parish
501-504	Assumption Parish Lafayette Parish Orleans Parish Richland Parish
505-508	Bossier Parish Calcasieu Parish St. John the Baptist Parish
509-512	Avoyelles Parish Caldwell Parish Iberia Parish St. Bernard Parish Washington Parish
513-516	East Feliciana Parish Madison Parish Natchitoches Parish St. Charles Parish
517-520	Evangeline Parish Terrebonne Parish Union Parish
521-524	Cameron Parish Iberville Parish

R18 (Louisiana) CAPRAD Repack 2008: Assignments by Channel

525-528	Claiborne Parish Concordia Parish East Carroll Parish Jefferson Parish St. Mary Parish
529-532	Ascension Parish St. Landry Parish Winn Parish
533-536	Caddo Parish Lafourche Parish Ouachita Parish Vermilion Parish Vernon Parish
537-540	Franklin Parish Pointe Coupee Parish Tangipahoa Parish Webster Parish
541-544	Assumption Parish Jackson Parish Lafayette Parish Orleans Parish Rapides Parish
545-548	Calcasieu Parish De Soto Parish East Baton Rouge Parish
549-552	Acadia Parish Catahoula Parish Lincoln Parish Plaquemines Parish
553-556	Iberia Parish Natchitoches Parish Richland Parish St. Tammany Parish
557-560	Bossier Parish Jefferson Davis Parish St. Bernard Parish Terrebonne Parish Union Parish West Baton Rouge Parish
561-564	Avoyelles Parish Madison Parish St. Charles Parish
565-568	Bienville Parish Morehouse Parish St. Martin Parish Washington Parish

569-572	Allen Parish Ascension Parish La Salle Parish Sabine Parish
573-576	Jefferson Parish Red River Parish Vermilion Parish West Feliciana Parish
577-580	Iberville Parish Ouachita Parish
581-584	East Feliciana Parish Orleans Parish St. Mary Parish Winn Parish
585-588	Claiborne Parish Lafayette Parish St. John the Baptist Parish Vernon Parish
589-592	Calcasieu Parish East Baton Rouge Parish Jackson Parish Plaquemines Parish Tensas Parish
593-596	Iberia Parish Rapides Parish Richland Parish Tangipahoa Parish
597-600	Acadia Parish De Soto Parish St. James Parish
601-604	Beauregard Parish Grant Parish St. Tammany Parish Union Parish West Baton Rouge Parish
605-608	Bienville Parish Livingston Parish St. Landry Parish
609-612	Allen Parish East Carroll Parish La Salle Parish
613-616	Cameron Parish Lafourche Parish Morehouse Parish Pointe Coupee Parish

SRC - M Daly, 05/23/08 Page 5

R18 (Louisiana) CAPRAD Repack 2008: Assignments by Channel

617-620	Bossier Parish Franklin Parish
621-624	East Feliciana Parish Evangeline Parish Jefferson Parish Ouachita Parish St. Mary Parish
625-628	Ascension Parish Caddo Parish Catahoula Parish Lafayette Parish Vernon Parish
629-632	Calcasieu Parish Madison Parish Terrebonne Parish Washington Parish Webster Parish
633-636	Iberia Parish Orleans Parish Rapides Parish St. Helena Parish
637-640	Acadia Parish Concordia Parish De Soto Parish Lincoln Parish St. John the Baptist Parish
661-664	Allen Parish East Feliciana Parish Jefferson Parish Ouachita Parish St. Mary Parish
665-668	La Salle Parish Lafayette Parish
669-672	Cameron Parish East Baton Rouge Parish Natchitoches Parish Richland Parish Terrebonne Parish
673-676	Orleans Parish St. Landry Parish Webster Parish
677-680	Caddo Parish Concordia Parish Jackson Parish Lafourche Parish St. Helena Parish Vermilion Parish Vernon Parish

701-704	Bienville Parish Calcasieu Parish East Feliciana Parish Jefferson Parish Morehouse Parish Rapides Parish
705-708	Ascension Parish Franklin Parish Lafayette Parish Sabine Parish
709-712	Bossier Parish Evangeline Parish Ouachita Parish St. Mary Parish Tangipahoa Parish
713-716	Beauregard Parish East Baton Rouge Parish Orleans Parish Winn Parish
717-720	Avoyelles Parish Red River Parish Richland Parish St. John the Baptist Parish Vermilion Parish
741-744	Calcasieu Parish Jefferson Parish Morehouse Parish Rapides Parish St. Martin Parish
745-748	Ascension Parish Madison Parish Webster Parish
749-752	Caddo Parish Catahoula Parish Lafayette Parish Tangipahoa Parish Terrebonne Parish Vernon Parish
753-756	East Baton Rouge Parish Grant Parish Jefferson Davis Parish Orleans Parish
757-760	Ouachita Parish St. John the Baptist Parish St. Landry Parish
781-784	Acadia Parish St. Mary Parish St. Tammany Parish Winn Parish

SRC - M Daly, 05/23/08 Page 6

R18 (Louisiana) CAPRAD Repack 2008: Assignments by Channel

785-788	Bossier Parish Livingston Parish Rapides Parish Union Parish
789-792	Calcasieu Parish Franklin Parish Lafayette Parish Sabine Parish Terrebonne Parish
793-796	Caddo Parish East Baton Rouge Parish Grant Parish Jefferson Parish
797-800	Avoyelles Parish Beauregard Parish Iberia Parish Ouachita Parish Webster Parish
821-824	Assumption Parish Concordia Parish Morehouse Parish Orleans Parish Vermilion Parish
825-828	Lincoln Parish Livingston Parish Rapides Parish
829-832	Lafayette Parish Lafourche Parish Winn Parish
833-836	Claiborne Parish East Baton Rouge Parish Tensas Parish Vernon Parish
837-840	Avoyelles Parish Bossier Parish Iberia Parish Ouachita Parish St. Tammany Parish
861-864	Caddo Parish East Carroll Parish Jefferson Parish St. Mary Parish
865-868	Calcasieu Parish Iberville Parish Lincoln Parish Rapides Parish Washington Parish

869-872	Concordia Parish Orleans Parish Red River Parish St. Helena Parish Vermilion Parish
873-876	Lafourche Parish St. Landry Parish Winn Parish
877-880	Allen Parish Bossier Parish Iberia Parish Ouachita Parish St. Tammany Parish
901-904	Caddo Parish East Baton Rouge Parish Lafayette Parish Terrebonne Parish Union Parish
905-908	Calcasieu Parish Jefferson Parish Rapides Parish
909-912	Ascension Parish Jackson Parish Vermilion Parish
913-916	Claiborne Parish Grant Parish Morehouse Parish St. Bernard Parish St. Landry Parish
917-920	Bossier Parish Franklin Parish Iberia Parish Jefferson Davis Parish St. Tammany Parish West Feliciana Parish
941-944	Caddo Parish East Baton Rouge Parish Lafayette Parish Ouachita Parish Terrebonne Parish
945-948	Calcasieu Parish Jefferson Parish Rapides Parish

SRC - M Daly, 05/23/08 Page 7

APPENDIX H

Inter-Regional Coordination Procedures and Dispute Resolution Agreements

REGION 4

June 12, 2008

Mr. Bill Vincent 800 South Buchanan Street Parish Courthouse Basement Lafayette, LA 70501-3286 Region 18 Chair

RE: Letter of Concurrence

After review of Louisiana Region 18 700 MHz plan. Arkansas Region 4 concurs. If the Arkansas Regional Planning Committee can be of further service please do not hesitate to contact us.

Sincerely,

Region 4 Chair

Inter-Regional Dispute Resolution Agreement

Region 4

Page 1 of 4

Inter-Regional Coordination Procedures and Procedures for Resolution of Disputes That May Arise Under FCC Approved Plans

I. Coordination Procedures

I. INTRODUCTION

1. This is a mutually agreed upon Inter –Regional Coordination Procedures Agreement (Agreement) by and between the following 700 MHz Regional Planning Committees, Region 18 and Region 4.

II. INTER-REGIONAL COORDINATION AGREEMENT

- 2. The following is the specific procedure for inter-regional coordination which has been agreed upon by Region 18 and Region 4 and which will be used by the Regions to coordinate with adjacent Regional Planning Committees.
- a. An application filing window is opened or the Region announces that it is prepared to begin accepting applications on a first-come/first-served basis.
 - b. Applications by eligible entities are accepted.
- c. An application filing window (if this procedure is being used) is closed after appropriate time interval.
- d. Intra-regional review and coordination takes place, including a technical review resulting in assignment of channels.
- e. After intra-regional review, a copy of those frequency-specific applications requiring adjacent Region approval, including a definition statement of proposed service area, shall then be forwarded to the adjacent Region(s) for review. This information will be sent to the adjacent Regional chairperson(s) using the CAPRAD database, or by email.

¹ If an applicant's proposed service area <u>or interference contour</u> extends into an adjacent Public Safety Region(s), the application must be approved by the affected Region(s). Service area shall normally be defined as the area included within the geographical boundary of the applicant, plus three (3) miles. <u>Interference contour shall normally be defined as a 5 dBu co-channel contour or a 60 dBu adjacent channel</u>

f. The adjacent Region reviews the application. If the application is approved, a letter of concurrence shall be sent, via the CAPRAD database or by email, to the initiating Regional chairperson within thirty (30) calendar days.

II. Dispute Resolution

- (1) If the adjacent Region(s) cannot approve the request, the adjacent Region shall document the reasons for partial or non-concurrence, and respond within 10 (Ten) calendar days via email. If the applying Region cannot modify the application to satisfy the objections of the adjacent Region then, a working group comprised of representatives of the two Regions shall be convened within thirty (30) calendar days to attempt to resolve the dispute. The working group shall then report its findings within thirty (30) calendar days to the Regional chairpersons email (CAPRAD database). Findings may include, but not limited to:
 - (i) Unconditional concurrence;
 - (ii) conditional concurrence contingent upon modification of applicant's technical parameters; or
 - (iii) partial or total denial of proposed frequencies due to inability to meet cochannel/adjacent channel interference free protection to existing licensees within the adjacent Region.
- (2) If the Inter-Regional Working Group cannot resolve the dispute, then the matter shall be forwarded for evaluation to the National Plan Oversight Committee (NPOC). Each Region involved in the dispute shall include a detailed explanation of its position, including

 $\underline{\text{contour.}}$ Other definitions of service area $\underline{\text{or interference}}$ shall be justified with an accompanying $\underline{\textit{Memorandum of Understanding (MOU)}}$ or other application documentation between agencies, i.e. mutual aid agreements.

engineering studies and any other technical information deemed relevant. The NPOC will, within thirty (30) calendar days, report its recommendation(s) to the Regional chairpersons via the CAPRAD database. The NPOC's decision may support either of the disputing Regions or it may develop a proposal that it deems mutually advantageous to each disputing Region.

- g. Where adjacent Region concurrence has been secured, and the channel assignments would result in no change to the Region's currently Commission approved channel assignment matrix. The initiating Region may then advise the applicant(s) that their application may be forwarded to a frequency coordinator for processing and filing with the Commission.
- h. Where adjacent Region concurrences has been secured, and the channel assignments would result in a change to the Region's currently Commission approved channel assignment matrix, then the initiating Region shall file with the Commission a Petition to Amend their current Regional plan's frequency matrix, reflecting the new channel assignments, with a copy of the Petition sent to the adjacent Regional chairperson(s).
- i. Upon Commission issuance of an Order adopting the amended channel assignment matrix, the initiating Regional chairperson will send a courtesy copy of the Order to the adjacent Regional chairperson(s) and may then advise the applicant(s) that they may forward their applications to the frequency coordinator for processing and filing with the Commission.

III. CONCLUSION

3. IN AGREEMENT HERETO, Region 18 and Region 4 do hereunto set their signatures the day and year first above written.

Respectfully,

[all signatories to agreement]

Ert W. Just By H Chair

Date: 6-12-08

Regional Chairman

Carl W. Jacobs
3200 Brown Street
Little Rock, AR 72204
(501) 340-6750, phone
(501) 340-6706, fax
pccd@aristotle.net

Regional Chairman

William R. Vincent
<u>Lafayette Parish Communication District</u>
P.O. Box 3286
Lafayette, LA 70502
(337) 291-5060, phone
(337) 291-5080, fax
eoc@lafayettegov.net

REGION 23

08/19/2008 15:01 01062006

PAGE 01



STATE OF MISSISSIPPI Haley Barbour, Governor DEPARTMENT OF PUBLIC SAFETY

Mississippi Highway Patrol Communications Bureau 1900 East Woodrow Wilson Avenue Jackson. MS 39216

	337-291-5080
PLEAS	SE DELIVER IMMEDIATELY
DATE 8/19/08	TIME: a.m./p.m.
TO:	
ATTENTION: SUNC	la Lavergne
FROM Jan Sha	wh
FAD	K NUMBER: (601) 933-2673
CONT	ACT NUMBER: (601) 933-2605
COVER AND HAGES TO F	OLLOW
COMMENTS: Please	Der attached.
REGION 23	HAS INDICATED ITS APPROVAL OF THE
REGION 18	PLAN BY SO ENTERING ON CAPRAD
	Shank You
REPLY NEEDED: YES	NO MISSISSIPPI RIGHWAY SAPETI PATROL
Post Office	E Box 958 Jackson, Mississippi 39205-0958

Inter-Regional Dispute Resolution Agreement

Region 23

Page 1 of 4

Inter-Regional Coordination Procedures and Procedures for Resolution of Disputes That May Arise Under FCC Approved Plans

I. Coordination Procedures

I. INTRODUCTION

1. This is a mutually agreed upon Inter –Regional Coordination Procedures Agreement (Agreement) by and between the following 700 MHz Regional Planning Committees, Region 18 and Region 23.

II. INTER-REGIONAL COORDINATION AGREEMENT

- The following is the specific procedure for inter-regional coordination which has been agreed upon by Region 18 and Region 23 and which will be used by the Regions to coordinate with adjacent Regional Planning Committees.
- a. An application filing window is opened or the Region announces that it is prepared to begin accepting applications on a first-come/first-served basis.
 - b. Applications by eligible entities are accepted.
- c. An application filing window (if this procedure is being used) is closed after appropriate time interval.
- Intra-regional review and coordination takes place, including a technical review resulting in assignment of channels.
- e. After intra-regional review, a copy of those frequency-specific applications requiring adjacent Region approval, including a definition statement of proposed service area, shall then be forwarded to the adjacent Region(s) for review. This information will be sent to the adjacent Regional chairperson(s) using the CAPRAD database, or by email.

¹ If an applicant's proposed service area <u>or interference contour</u> extends into an adjacent Public Safety Region(s), the application must be approved by the affected Region(s). Service area shall normally be defined as the area included within the geographical boundary of the applicant, plus three (3) miles. <u>Interference contour shall normally be defined as a 5 dBu co-channel contour or a 60 dBu adjacent channel</u>

f. The adjacent Region reviews the application. If the application is approved, a letter of concurrence shall be sent, via the CAPRAD database or by email, to the initiating Regional chairperson within thirty (30) calendar days.

II. Dispute Resolution

- (1) If the adjacent Region(s) cannot approve the request, the adjacent Region shall document the reasons for partial or non-concurrence, and respond within 10 (Ten) calendar days via email. If the applying Region cannot modify the application to satisfy the objections of the adjacent Region then, a working group comprised of representatives of the two Regions shall be convened within thirty (30) calendar days to attempt to resolve the dispute. The working group shall then report its findings within thirty (30) calendar days to the Regional chairpersons email (CAPRAD database). Findings may include, but not limited to:
 - (i) Unconditional concurrence;
 - (ii) conditional concurrence contingent upon modification of applicant's technical parameters; or
 - (iii) partial or total denial of proposed frequencies due to inability to meet cochannel/adjacent channel interference free protection to existing licensees within the adjacent Region.
- (2) If the Inter-Regional Working Group cannot resolve the dispute, then the matter shall be forwarded for evaluation to the National Plan Oversight Committee (NPOC). Each Region involved in the dispute shall include a detailed explanation of its position, including

 $\underline{\text{contour.}}$ Other definitions of service area $\underline{\text{or interference}}$ shall be justified with an accompanying $\underline{\textit{Memorandum of Understanding (MOU)}}$ or other application documentation between agencies, i.e. mutual aid agreements.

engineering studies and any other technical information deemed relevant. The NPOC will, within thirty (30) calendar days, report its recommendation(s) to the Regional chairpersons via the CAPRAD database. The NPOC's decision may support either of the disputing Regions or it may develop a proposal that it deems mutually advantageous to each disputing Region.


- g. Where adjacent Region concurrence has been secured, and the channel assignments would result in no change to the Region's currently Commission approved channel assignment matrix. The initiating Region may then advise the applicant(s) that their application may be forwarded to a frequency coordinator for processing and filing with the Commission.
- h. Where adjacent Region concurrences has been secured, and the channel assignments would result in a change to the Region's currently Commission approved channel assignment matrix, then the initiating Region shall file with the Commission a Petition to Amend their current Regional plan's frequency matrix, reflecting the new channel assignments, with a copy of the Petition sent to the adjacent Regional chairperson(s).
- i. Upon Commission issuance of an Order adopting the amended channel assignment matrix, the initiating Regional chairperson will send a courtesy copy of the Order to the adjacent Regional chairperson(s) and may then advise the applicant(s) that they may forward their applications to the frequency coordinator for processing and filing with the Commission.

III. CONCLUSION

3. IN AGREEMENT HERETO, Region 18 and Region 23 do hereunto set their signatures the day and year first above written.

	Respectfully,
	[all signatories to agreement]
	Donald W. Lopen
	W Cen
Date: 8/19/08	
	Regional Chairman
	Donald W. Loper
	Director of Communications, MDPS/MHSP
	1401 Walnut Street
	Vicksburg, MS 39180
	(601) 933-2605, phone
	(601) 933-2673, fax
	dloper@mdps.state.ms.us
	Regional Chairman
	William R. Vincent
	Lafayette Parish Communication District
	P.O. Box 3286
	Lafayette, LA 70502
	(337) 291-5060, phone
5.8	(337) 291-5080, fax
	coc@lafayettegov.net

REGION 40



North Central Texas Council Of Governments

February 25, 2008

William R. Vincent, Chair Region 18 P.O. Box 3286 Lafayette, LA 70502 February 25, 2008

degion 40 Goordinator

Dear Mr. Vincent:

Please let this correspondence serve to inform you that the Region 40, Regional Review Committee recommends approval of Region 18's 700 MHz Plan. Should you need additional information, please do not hesitate to let me know.

Fred Keithley

Inter-Regional Dispute Resolution Agreement

Region 40

Page 1 of 4

Inter-Regional Coordination Procedures and Procedures for Resolution of Disputes That May Arise Under FCC Approved Plans

I. Coordination Procedures

I. INTRODUCTION

1. This is a mutually agreed upon Inter –Regional Coordination Procedures Agreement (Agreement) by and between the following 700 MHz Regional Planning Committees, Region 18 and Region xx.

II. INTER-REGIONAL COORDINATION AGREEMENT

- The following is the specific procedure for inter-regional coordination which has been agreed upon by Region 18 and Region 40 and which will be used by the Regions to coordinate with adjacent Regional Planning Committees.
- a. An application filing window is opened or the Region announces that it is prepared to begin accepting applications on a first-come/first-served basis.
 - b. Applications by eligible entities are accepted.
- c. An application filing window (if this procedure is being used) is closed after appropriate time interval.
- d. Intra-regional review and coordination takes place, including a technical review resulting in assignment of channels.
- e. After intra-regional review, a copy of those frequency-specific applications requiring adjacent Region approval, including a definition statement of proposed service area, shall then be forwarded to the adjacent Region(s) for review. This information will be sent to the adjacent Regional chairperson(s) using the CAPRAD database, or by email.

¹ If an applicant's proposed service area <u>or interference contour</u> extends into an adjacent Public Safety Region(s), the application must be approved by the affected Region(s). Service area shall normally be defined as the area included within the geographical boundary of the applicant, plus three (3) miles. <u>Interference contour shall normally be defined as a 5 dBu co-channel contour or a 60 dBu adjacent channel</u>

f. The adjacent Region reviews the application. If the application is approved, a letter of concurrence shall be sent, via the CAPRAD database or by email, to the initiating Regional chairperson within thirty (30) calendar days.

II. Dispute Resolution

- (1) If the adjacent Region(s) cannot approve the request, the adjacent Region shall document the reasons for partial or non-concurrence, and respond within 10 (Ten) calendar days via email. If the applying Region cannot modify the application to satisfy the objections of the adjacent Region then, a working group comprised of representatives of the two Regions shall be convened within thirty (30) calendar days to attempt to resolve the dispute. The working group shall then report its findings within thirty (30) calendar days to the Regional chairpersons email (CAPRAD database). Findings may include, but not limited to:
 - (i) Unconditional concurrence;
 - (ii) conditional concurrence contingent upon modification of applicant's technical parameters; or
 - (iii) partial or total denial of proposed frequencies due to inability to meet cochannel/adjacent channel interference free protection to existing licensees within the adjacent Region.
- (2) If the Inter-Regional Working Group cannot resolve the dispute, then the matter shall be forwarded for evaluation to the National Plan Oversight Committee (NPOC). Each Region involved in the dispute shall include a detailed explanation of its position, including

 $\underline{\text{contour.}}$ Other definitions of service area $\underline{\text{or interference}}$ shall be justified with an accompanying $\underline{\textit{Memorandum of Understanding (MOU)}}$ or other application documentation between agencies, i.e. mutual aid agreements.

engineering studies and any other technical information deemed relevant. The NPOC will, within thirty (30) calendar days, report its recommendation(s) to the Regional chairpersons via the CAPRAD database. The NPOC's decision may support either of the disputing Regions or it may develop a proposal that it deems mutually advantageous to each disputing Region.

- g. Where adjacent Region concurrence has been secured, and the channel assignments would result in no change to the Region's currently Commission approved channel assignment matrix. The initiating Region may then advise the applicant(s) that their application may be forwarded to a frequency coordinator for processing and filing with the Commission.
- h. Where adjacent Region concurrences has been secured, and the channel assignments would result in a change to the Region's currently Commission approved channel assignment matrix, then the initiating Region shall file with the Commission a Petition to Amend their current Regional plan's frequency matrix, reflecting the new channel assignments, with a copy of the Petition sent to the adjacent Regional chairperson(s).
- i. Upon Commission issuance of an Order adopting the amended channel assignment matrix, the initiating Regional chairperson will send a courtesy copy of the Order to the adjacent Regional chairperson(s) and may then advise the applicant(s) that they may forward their applications to the frequency coordinator for processing and filing with the Commission.

III. CONCLUSION

3. IN AGREEMENT HERETO, Region 18 and Region 40 do hereunto set their signatures the day and year first above written.

	Respectfully.
Date: 2-27-08	
	gional Chairman
Ger	rard Eads
Con	mmunications Services Administrator
Cit	y of Arlington
201	E Abrams
Arl	ington, Texas 76010
(81	7) 459-6151, phone
(81	7) 459-6199, fax
Ger	ard.Eads@arlingtontx.gov
	Led Seithley Begion to Coordinator
	for Chrisman Gerard Enls
100) - Just - Si - Care
Reg	gional Chairman
Wil	liam R. Vincent
Laf	ayette Parish Communication District
<u>P.C</u>	. Box 3286
Laf	ayette, LA 70502
(33	7) 291-5060, phone
(33	7) 291-5080, fax
coc	@lafayettegov.net
/ /	$\mathcal{O}(x=1)$

REGION 51



LAFAYETTE PARISH

February 6th, 2008

William R. Vincent, Chair Region 18 P.O. Box 3286 Lafayette, LA 70502

RE: Region 18 700 MHz Regional Plan

Mr. Vincent:

The Region 51 RPC has reviewed the proposed Region 18 700 MHz Regional Plan. Region 51 concurs with the proposed Region 18 700 MHz Regional Plan.

Regards,

Doug Frankhouser, Chair

Region 51 Regional Planning Committee

Craig Bernard, Vice-Chair R51 RPC John Chaney, R51 RPC Frequency Coordination Sub-Committee

Page 1 of 1

Inter-Regional Dispute Resolution Agreement

Region 51

Page 1 of 4

Inter-Regional Coordination Procedures and Procedures for Resolution of Disputes That May Arise Under FCC Approved Plans

I. Coordination Procedures

I. INTRODUCTION

1. This is a mutually agreed upon Inter –Regional Coordination Procedures Agreement (Agreement) by and between the following 700 MHz Regional Planning Committees, Region 18 and Region 51.

II. INTER-REGIONAL COORDINATION AGREEMENT

- The following is the specific procedure for inter-regional coordination which has been agreed upon by Region 18 and Region 51 and which will be used by the Regions to coordinate with adjacent Regional Planning Committees.
- a. An application filing window is opened or the Region announces that it is prepared to begin accepting applications on a first-come/first-served basis.
 - b. Applications by eligible entities are accepted.
- c. An application filing window (if this procedure is being used) is closed after appropriate time interval.
- d. Intra-regional review and coordination takes place, including a technical review resulting in assignment of channels.
- e. After intra-regional review, a copy of those frequency-specific applications requiring adjacent Region approval, including a definition statement of proposed service area, shall then be forwarded to the adjacent Region(s) for review. This information will be sent to the adjacent Regional chairperson(s) using the CAPRAD database, or by email.

¹ If an applicant's proposed service area <u>or interference contour</u> extends into an adjacent Public Safety Region(s), the application must be approved by the affected Region(s). Service area shall normally be defined as the area included within the geographical boundary of the applicant, plus three (3) miles. <u>Interference contour shall normally be defined as a 5 dBu co-channel contour or a 60 dBu adjacent channel</u>

f. The adjacent Region reviews the application. If the application is approved, a letter of concurrence shall be sent, via the CAPRAD database or by email, to the initiating Regional chairperson within thirty (30) calendar days.

II. Dispute Resolution

- (1) If the adjacent Region(s) cannot approve the request, the adjacent Region shall document the reasons for partial or non-concurrence, and respond within 10 (Ten) calendar days via email. If the applying Region cannot modify the application to satisfy the objections of the adjacent Region then, a working group comprised of representatives of the two Regions shall be convened within thirty (30) calendar days to attempt to resolve the dispute. The working group shall then report its findings within thirty (30) calendar days to the Regional chairpersons email (CAPRAD database). Findings may include, but not limited to:
 - (i) Unconditional concurrence;
 - (ii) conditional concurrence contingent upon modification of applicant's technical parameters; or
 - (iii) partial or total denial of proposed frequencies due to inability to meet cochannel/adjacent channel interference free protection to existing licensees within the adjacent Region.
- (2) If the Inter-Regional Working Group cannot resolve the dispute, then the matter shall be forwarded for evaluation to the National Plan Oversight Committee (NPOC). Each Region involved in the dispute shall include a detailed explanation of its position, including

 $\underline{\text{contour.}}$ Other definitions of service area $\underline{\text{or interference}}$ shall be justified with an accompanying $\underline{\textit{Memorandum of Understanding (MOU)}}$ or other application documentation between agencies, i.e. mutual aid agreements.

engineering studies and any other technical information deemed relevant. The NPOC will, within thirty (30) calendar days, report its recommendation(s) to the Regional chairpersons via the CAPRAD database. The NPOC's decision may support either of the disputing Regions or it may develop a proposal that it deems mutually advantageous to each disputing Region.

- g. Where adjacent Region concurrence has been secured, and the channel assignments would result in no change to the Region's currently Commission approved channel assignment matrix. The initiating Region may then advise the applicant(s) that their application may be forwarded to a frequency coordinator for processing and filing with the Commission.
- h. Where adjacent Region concurrences has been secured, and the channel assignments would result in a change to the Region's currently Commission approved channel assignment matrix, then the initiating Region shall file with the Commission a Petition to Amend their current Regional plan's frequency matrix, reflecting the new channel assignments, with a copy of the Petition sent to the adjacent Regional chairperson(s).
- i. Upon Commission issuance of an Order adopting the amended channel assignment matrix, the initiating Regional chairperson will send a courtesy copy of the Order to the adjacent Regional chairperson(s) and may then advise the applicant(s) that they may forward their applications to the frequency coordinator for processing and filing with the Commission.

III. CONCLUSION

3. IN AGREEMENT HERETO, Region 18 and Region 51 do hereunto set their signatures the day and year first above written.

Respectfully,

[all signatories to agreement]

Date: 2 6 2008

Regional Chairman

Douglas Frankhouser
Houston Airport System, Public Safety and
Technology Division
13930 John F. Kennedy Blvd.
Houston, TX 77032
(281) 233-1344, phone
douglas.frankhouser@cityofhouston.net

Regional Chairman

William R. Vincent
Lafayette Parish Communication District
P.O. Box 3286
Lafayette, LA 70502
(337) 291-5060, phone
(337) 291-5080, fax
eoc@lafayettegov.net

Region 4 Approval Page – (Required Plan Modification - 2015)

Mr. Musselman,

Region 4 is happy to provide this Letter of Concurrence for the Region 18 plan modification dated July 2015. We see no changes that affect our current relationship.

J.M. Rowe Arkansas RACES/ESF 2 Liaison Officer Interoperability Officer

From: Mike Musselman < mwmusselman@StGeorgefire.com>

Sent: Monday, September 21, 2015 10:21

To: Rowe, JM

Subject: FW: Louisiana Region 18 700 MHz Plan Update

From: Mike Musselman

Sent: Monday, July 20, 2015 5:43 AM

To: 'jm.rowe@adem.arkansas.gov' <jm.rowe@adem.arkansas.gov>

Cc: Mike Musselman < <u>mwmusselman@StGeorgefire.com</u>>

Subject: Louisiana Region 18 700 MHz Plan Update

Mr. Rowe,

Please see the attached plan modification letter, summary of Plan changes, and copy of our modified Plan.

If you have any questions, please contact me. Thank you!

Michael W. Musselman

Fire Communications Officer

St. George Fire Protection District 3773 Harding Blvd.

Baton Rouge, LA 70807-5222

mwmusselman@stgeorgefire.com

Region 23 Approval Page – (Required Plan Modification - 2015)



Mississippi 700 MHz Regional Planning & Frequency Advisory

Committee

August 4, 2015

Michael W. Musselman Secretary, Region 18 3773 Harding Blvd. Baton Rouge, LA 70807-5222

Re: Louisiana Region 18 700 MHz

Regional Plan Dear Mr. Musselman,

Region 23 received and reviewed your Region 18 700 MHz Planning Committee Documents. The plan includes both State and G A frequencies and the changes are all mainly organizational and operational in nature. The plan has been modified to cover TDMA narrow banding (6.25 MHz) but did not geographically relocate any frequencies.

I am pleased to report that Region 23 finds that the changes to the Region 18 Plan will have no impact on Region 23 and therefore is issuing this Letter of Concurrence (LOC)in response to your request.

Respectfully,

Tom Lariviere,

MSRPFAC Chairman

Region 40 Approval Page – (Required Plan Modification - 2015)

Region 40 700 MHz Regional Review Committee Central and North East Texas

Wanda McCarley, Chairman, 817-820-1185, WandaM@tc911.org.

October 2, 2015

Michael W. Musselman Chair Louisiana Region 18 700 MHz Regional Planning Committee St. George Fire Protection District 3773 Harding Blvd. Baton Rouge, LA 7087-5222

Dear Mr. Musselman,

Region 40 has received your amended 700 MHz plan and submitted it to the committee for review and comment on Sept. 21, 2015. The Region 40 committee subsequently formally approved Region 18's plan.

Let this letter serve as the official written concurrence of Region 40 to your amended 700 MHz Regional Plan.

Sincerely,

Wanda McCarley Chair, Region 40

Region 51 Approval Page – (Required Plan Modification - 2015)

Hi Mike:

We have reviewed and have no questions.

Please use this email as our (R51) concurrence.

Regards,

Doug Frankhouser, Region 51 Chair

Doug Frankhouser

Technology Research & Innovation Houston Airport System Technology Division 4500 Will Clayton Pkwy. Houston, TX 77032

Office: 281.233.1344

Email: doug.frankhouser@houstontx.gov

From: Mike Musselman [mailto:mwmusselman@StGeorgefire.com]

Sent: Monday, July 27, 2015 1:50 PM

To: Frankhouser, Doug - HAS

Cc: craig.bernard@itc.hctx.net; Mike Musselman

Subject: Louisiana Region 18 700 MHz Regional Planning Committee Documents

Mr. Frankhouser,

Please see the attached Region 18 Plan modification letter, summary of Plan changes, and copy of our modified Plan.

If you have any questions, please contact me. Thank you!

Michael W. Musselman

Chairperson

Louisiana Region 18 700 MHz Regional Planning Committee

APPENDIX I

Channel Numbers and Channel Center Frequencies Narrowband Segments of the 769-775 MHz and 799-805 MHz Bands

Revised: August 13, 2008

Narrow	band Base (Channels			Narrowb				
Channel Number	Cen	ter Frequen	су	Allocation	Channel Number	Cen	ter Frequen	су	Allocation
Number	6.25 kHz	12.5 kHz	25 kHz		Number	6.25 kHz	12.5 kHz	25 kHz	
1	769.003125	769.00625	769.01250	low power	961	799.0031250	799.00625	799.01250	low power
2	769.009375			low power	962	799.0093750			low power
3	769.015625	769.01875		low power	963	799.0156250	799.01875		low power
4	769.021875			low power	964	799.0218750			low power
5	769.028125	769.03125	769.03750	low power	965	799.0281250	799.03125	799.03750	low power
6	769.034375			low power	966	799.0343750			low power
7	769.040625	769.04375		low power	967	799.0406250	799.04375		low power
8	769.046875			low power	968	799.0468750			low power
9	769.053125	769.05625	769.06250	low power	969	799.0531250	799.05625	799.06250	low power
10	769.059375			low power	970	799.0593750			low power
11	769.065625	769.06875		low power	971	799.0656250	799.06875		low power
12	769.071875			low power	972	799.0718750			low power
13	769.078125	769.08125	769.08750	General Use	973	799.0781250	799.08125	799.08750	General Use
14	769.084375			General Use	974	799.0843750			General Use
15	769.090625	769.09375		General Use	975	799.0906250	799.09375		General Use
16	769.096875			General Use	976	799.0968750			General Use
17	769.103125	769.10625	769.11250	General Use	977	799.1031250	799.10625	799.11250	General Use
18	769.109375			General Use	978	799.1093750			General Use
19	769.115625	769.11875		General Use	979	799.1156250	799.11875		General Use
20	769.121875			General Use	980	799.1218750			General Use
21	769.128125	769.13125	769.13750	Air-Ground	981	799.1281250	799.13125	799.13750	Air-Ground
22	769.134375			Air-Ground	982	799.1343750			Air-Ground
23	769.140625	769.14375		Interoperability	983	799.1406250	799.14375		Interoperability
24	769.146875			Interoperability	984	799.1468750			Interoperability

25											
Page	25	769.153125	769.15625	769.16250	State license		985	799.1531250	799.15625	799.16250	State license
28 769.171875	26	769.159375			State license		986	799.1593750			State license
Page	27	769.165625	769.16875		State license		987	799.1656250	799.16875		State license
State Common Stat	28	769.171875			State license		988	799.1718750			State license
31 769.196625 769.19375 State license 991 799.196250 799.19375 State license 992 799.1968750 992 799.1968750 State license 993 799.20625 799.21250 State license 994 799.203750 799.21250 State license 994 799.203750 799.21250 State license 995 799.21675 799.21875 State license 996 799.21875 799.21875 State license 996 799.21875 799.21875 State license 996 799.21875 799.23125 799.23750 State license 996 799.228125 799.23750 State license 996 799.2343750 State license 996 799.2343750 State license 996 799.2343750 State license 996 799.243750 State license 996 7	29	769.178125	769.18125	769.18750	State license		989	799.1781250	799.18125	799.18750	State license
State license 992 799.196875 State license 992 799.196875 State license 993 799.2031250 799.20525 799.21250 State license 994 799.2031250 799.20525 799.21250 State license 995 799.2156250 799.216525 799.216525 769.21875 State license 995 799.2166250 799.21675 State license 995 799.2166250 799.21675 State license 996 799.2218750 State license 996 799.2218750 State license 997 799.2218750 State license 997 799.2218750 State license 997 799.2218750 State license 998 799.2218750 State license 998 799.2218750 State license 998 799.2218750 State license 999 799.2218750 799.231250 799.231250 799.231250 799.231250 799.231250 799.231250 799.231250 799.248750 State license 999 799.2406250 799.243750 State license 999 799.2406250 799.243750 State license 999 799.2468750 State	30	769.184375			State license		990	799.1843750			State license
33 769.203125 769.21250 State license 993 799.2031250 799.21250 State license 994 799.2093750 994 799.2093750 State license 995 799.216250 799.21875 State license 996 799.218750 799.21875 State license 996 799.218750 State license 997 799.218750 State license 998 799.218750 799.23750 State license 999 799.248750 799.23750 State license 998 799.248750 799.248750 State license 998 799.248750 799.24875 State license 998 799.248750 799.248750 799.248750 State license 998 799.248750 799.248750 799.248750 State license 998 799.248750 State license 998 799.248750 State license 999 799.248750 799.248750 State license 998 799.248750 999 7	31	769.190625	769.19375		State license		991	799.1906250	799.19375		State license
State	32	769.196875			State license		992	799.1968750			State license
State	33	769.203125	769.20625	769.21250	State license		993	799.2031250	799.20625	799.21250	State license
State license 996 799.221875 State license 996 799.2218750 State license 997 799.2218750 799.23125 799.23750 General Use - Floating Allotment 998 799.2343750 General Use - Floating Allotment 998 799.2406250 799.24375 Uto Nationwide Call 999 799.2406250 799.24375 Uto Nationwide Call 999 799.2406250 799.24375 Uto Nationwide Call 999 799.2468750 Uto Nationwide Call 999 799.2468750 Uto Nationwide Call 999 799.2531250 799.2531250 799.26250 General Use 1002 799.2531250 799.26250 General Use 1002 799.2531250 799.26250 General Use 1002 799.2531250 799.26875 General Use 1004 799.2718750 General Use 1004 799.2718750 General Use 1004 799.2718750 General Use 1005 799.2781250 799.28125 799.28750 General Use 1006 799.2843750 General Use 1007 799.2906250 799.293750 General Use 1007 799.2906250 799.293750 General Use 1008 799.2906250 799.293750 General Use 1008 799.2906250 799.30625 799.31250 General Use 1009 799.3031250 799.30625 799.31250 General Use 1009 799.3031250 799.30625 799.31250 General Use 1009 799.3031250 799.30625 799.31250 General Use 1006 799.3031250 799.31875 General Use 1008 799.3031250 799.31875 General Use 1009 799.3031250	34	769.209375			State license		994	799.2093750			State license
37 769 228125 769 23125 769 23750 General Use - Floating Allotment 997 799 2281250 799 23125 799 23750 General Use - Floating Allotment 998 799 2343750 General Use - Floating Allotment 998 799 2468750 999 24375 1000 799 2468750 1000 799 2468750 General Use 1000 799 2531250 799 26250 General Use 1002 799 2531250 799 26250 General Use 1002 799 2531250 799 26875 General Use 1004 799 2718750 General Use 1004 799 2718750 General Use 1006 799 2843750 General Use 1006 799 2843750 General Use 1007 799 2906250 799 28750 General Use 1007 799 2906250 799 29375 General Use 1007 799 2906250 799 29375 General Use 1007 799 2906250 799 29375 General Use 1009 799 3031250 799 30625 799 31250 General Use 1009 799 3031250 799 30625 799 31250 General Use 1009 799 3031250 799 30625 799 31250 General Use 1009 799 3031250 799 30625 799 31250 General Use 1009 799 3031250 799 30625 799 30625 799 30750 General Use 1009 799 3031250 799 30625 799 30750 General Use 1009 799 3031250 799 30625 799 30750 General Use 1009 799 3031250 799 30625 799 30750 General Use 1009 799 3031250 799 30625 799 30750 General Use 1009 799 3031250 799 30625 799 30750 General Use 1009 799 3031250 799 30750 General Use 1009 799 3031250 799 30750 General Use 1009 799 3031250 799 30750	35	769.215625	769.21875		State license		995	799.2156250	799.21875		State license
38 769.234375	36	769.221875			State license		996	799.2218750			State license
Allotment 990 799.234375 Allotment 990 799.2406250 799.24375 ION Nationwide Call 1000 799.2406250 799.24375 ION Nationwide Call 1000 799.2468750 ION Nationwide Call 1000 799.2531250 799.26250 General Use 1001 799.2531250 799.26250 General Use 1002 799.2531250 799.26250 General Use 1002 799.2531250 799.26250 General Use 1003 799.2656250 799.26650 799.26505 General Use 1004 799.2718750 General Use 1004 799.2718750 General Use 1005 799.2781250 799.28750 General Use 1006 799.2843750 General Use 1006 799.2843750 General Use 1006 799.2843750 General Use 1007 799.2906250 799.29375 General Use 1007 799.2906250 799.29375 General Use 1007 799.2906250 799.29375 General Use 1008 799.2968750 General Use 1009 799.3031250 799.3031250 799.3031250 799.3031250 799.3031250 799.3031250 799.3031250 799.3031250 799.3031250 799.3031250 799.3031250 799.3031250 799.3031250 799.3031250 799.3031250 799.3031250 General Use 1006 799.3031250	37	769.228125	769.23125	769.23750			997	799.2281250	799.23125	799.23750	
100 769.246875 100 799.2468750 100 799.2468750 100 799.2468750 100	38	769.234375					998	799.2343750			
41 769.253125 769.25625 769.26250 General Use 1001 799.2531250 799.25625 799.26250 General Use 42 769.259375 General Use 1002 799.2593750 General Use 43 769.265625 769.26875 General Use 1003 799.2656250 799.26875 General Use 44 769.271875 General Use 1004 799.2781250 799.28125 799.28750 General Use 45 769.284375 General Use 1005 799.2781250 799.28125 799.28750 General Use 46 769.290625 769.29375 General Use 1006 799.2843750 General Use 47 769.296875 General Use 1007 799.2906250 799.29375 General Use 49 769.303125 769.30625 769.31250 General Use 1008 799.2968750 General Use 50 769.309375 General Use 1009 799.3031250 799.30625 799.31250 General Use 51 769.315625 769.31875 General Use 1010 799.3281250	39	769.240625	769.24375		I/O Nationwide Ca	I	999	799.2406250	799.24375		I/O Nationwide Call
42 769.259375 General Use 1002 799.2593750 General Use 43 769.265625 769.26875 General Use 1003 799.2656250 799.26875 General Use 44 769.271875 General Use 1004 799.2718750 General Use 45 769.278125 769.28125 769.28750 General Use 1005 799.2781250 799.28125 799.28750 General Use 46 769.284375 General Use 1006 799.2843750 General Use 47 769.290625 769.29375 General Use 1007 799.2906250 799.29375 General Use 48 769.296875 General Use 1008 799.2968750 General Use 49 769.303125 769.30625 769.31250 General Use 50 769.309375 General Use 1010 799.3093750 General Use 51 769.315625 769.31875 General Use 1011 799.3093750 General Use 52 769.321875 General Use 1012 799.3218750 General Use 53	40	769.246875			I/O Nationwide Ca		1000	799.2468750			I/O Nationwide Call
1003 799.2656250 799.26875 General Use 1004 799.2718750 General Use 1004 799.2718750 General Use 1004 799.2718750 General Use 1005 799.2781250 799.28125 799.28750 General Use 1005 799.2781250 799.28125 799.28750 General Use 1006 799.2843750 General Use 1007 799.2906250 799.29375 General Use 1007 799.2906250 799.29375 General Use 1007 799.2906250 799.29375 General Use 1008 799.2968750 General Use 1008 799.2968750 General Use 1009 799.3031250 799.30625 799.31250 General Use 1009 799.3031250 799.30625 799.31250 General Use 1010 799.3093750 General Use 1010 799.3093750 General Use 1011 799.31875 General Use 1012 799.3218750 General Use 1012 799.3218750 General Use 1012 799.331250 799.331250 General Use 1012 799.3218750 General Use 1014 799.3343750 General Use 1015 799.3343750 General Use 1016 799.3343750 General Use 1017 799.3343750 General Use 1018 799.3343750 General Use 1019 799.3343750 General Use	41	769.253125	769.25625	769.26250	General Use		1001	799.2531250	799.25625	799.26250	General Use
44 769.271875 General Use 1004 799.2718750 General Use 45 769.278125 769.28125 769.28750 General Use 1005 799.2781250 799.28125 799.28750 General Use 46 769.284375 General Use 1006 799.2843750 General Use 47 769.290625 769.29375 General Use 1007 799.2906250 799.29375 General Use 48 769.296875 General Use 1008 799.2968750 General Use 49 769.303125 769.30625 769.31250 General Use 1009 799.3031250 799.30625 799.31250 General Use 50 769.309375 General Use 1010 799.3093750 General Use 51 769.315625 769.31875 General Use 1011 799.3156250 799.31875 General Use 52 769.321875 General Use 1012 799.3281250 799.33125 799.33750 General Use 53 769.328125 769.33125 769.33750 General Use 1014 799.3281250 799.33125	42	769.259375			General Use		1002	799.2593750			General Use
45 769.278125 769.28125 769.28750 General Use 1005 799.2781250 799.28125 799.28750 General Use 46 769.284375 General Use 1006 799.2843750 General Use 47 769.290625 769.29375 General Use 1007 799.2906250 799.29375 General Use 48 769.296875 General Use 1008 799.2968750 General Use 49 769.303125 769.30625 769.31250 General Use 1009 799.3031250 799.30625 799.31250 General Use 50 769.315625 769.31875 General Use 1010 799.3093750 General Use 51 769.321875 General Use 1011 799.3156250 799.31875 General Use 52 769.328125 769.33125 769.33750 General Use 1012 799.3281250 799.33125 799.33750 General Use 54 769.334375 General Use 1014 799.3343750 General Use	43	769.265625	769.26875		General Use		1003	799.2656250	799.26875		General Use
46 769.284375 General Use 1006 799.2843750 General Use 47 769.290625 769.29375 General Use 1007 799.2906250 799.29375 General Use 48 769.296875 General Use 1008 799.2968750 General Use 49 769.303125 769.30625 769.31250 General Use 1009 799.3031250 799.30625 799.31250 General Use 50 769.309375 General Use 1010 799.3093750 General Use 51 769.315625 769.31875 General Use 1011 799.3156250 799.31875 General Use 52 769.321875 General Use 1012 799.3218750 General Use 53 769.328125 769.33125 769.33750 General Use 1013 799.3281250 799.33125 799.33750 General Use 54 769.334375 General Use 1014 799.3343750 General Use	44	769.271875			General Use		1004	799.2718750			General Use
47 769.290625 769.29375 General Use 1007 799.2906250 799.29375 General Use 48 769.296875 General Use 1008 799.2968750 General Use 49 769.303125 769.30625 769.31250 General Use 1009 799.3031250 799.30625 799.31250 General Use 50 769.309375 General Use 1010 799.3093750 General Use General Use 51 769.315625 769.31875 General Use 1011 799.3156250 799.31875 General Use 52 769.321875 General Use 1012 799.3218750 General Use 53 769.328125 769.33125 769.33750 General Use 1013 799.3281250 799.33125 799.33750 General Use 54 769.334375 General Use 1014 799.3343750 General Use	45	769.278125	769.28125	769.28750	General Use		1005	799.2781250	799.28125	799.28750	General Use
48 769.296875 General Use 1008 799.2968750 General Use 49 769.303125 769.30625 769.31250 General Use 1009 799.3031250 799.31250 General Use 50 769.309375 General Use 1010 799.3093750 General Use 51 769.315625 769.31875 General Use 1011 799.3156250 799.31875 General Use 52 769.321875 General Use 1012 799.3218750 General Use 53 769.328125 769.33750 General Use 1013 799.3281250 799.33750 General Use 54 769.334375 General Use 1014 799.3343750 General Use	46	769.284375			General Use		1006	799.2843750			General Use
49 769.303125 769.30625 769.31250 General Use 1009 799.3031250 799.30625 799.31250 General Use 50 769.309375 General Use 1010 799.3093750 General Use 51 769.315625 769.31875 General Use 1011 799.3156250 799.31875 General Use 52 769.321875 General Use 1012 799.3218750 General Use 53 769.328125 769.33125 769.33750 General Use 1013 799.3281250 799.33125 799.33750 General Use 54 769.334375 General Use 1014 799.3343750 General Use	47	769.290625	769.29375		General Use		1007	799.2906250	799.29375		General Use
50 769.309375 General Use 1010 799.3093750 General Use 51 769.315625 769.31875 General Use 1011 799.3156250 799.31875 General Use 52 769.321875 General Use 1012 799.3218750 General Use 53 769.328125 769.33125 769.33750 General Use 1013 799.3281250 799.33125 799.33750 General Use 54 769.334375 General Use 1014 799.3343750 General Use	48	769.296875			General Use		1008	799.2968750			General Use
51 769.315625 769.31875 General Use 1011 799.3156250 799.31875 General Use 52 769.321875 General Use 1012 799.3218750 General Use 53 769.328125 769.33125 769.33750 General Use 1013 799.3281250 799.33125 799.33750 General Use 54 769.334375 General Use 1014 799.3343750 General Use	49	769.303125	769.30625	769.31250	General Use		1009	799.3031250	799.30625	799.31250	General Use
52 769.321875 General Use 1012 799.3218750 General Use 53 769.328125 769.33125 769.33750 General Use 1013 799.3281250 799.33125 799.33750 General Use 54 769.334375 General Use 1014 799.3343750 General Use	50	769.309375			General Use		1010	799.3093750			General Use
53 769.328125 769.33125 769.33750 General Use 1013 799.3281250 799.33125 799.33750 General Use 54 769.334375 General Use 1014 799.3343750 General Use	51	769.315625	769.31875		General Use		1011	799.3156250	799.31875		General Use
54 769.334375 General Use 1014 799.3343750 General Use	52	769.321875			General Use		1012	799.3218750			General Use
	53	769.328125	769.33125	769.33750	General Use		1013	799.3281250	799.33125	799.33750	General Use
55 769.340625 769.34375 General Use 1015 799.3406250 799.34375 General Use	54	769.334375			General Use		1014	799.3343750			General Use
	55	769.340625	769.34375		General Use		1015	799.3406250	799.34375		General Use

56	769.346875			General Use	1016	799.3468750			General Use
57	769.353125	769.35625	769.36250	General Use	1017	799.3531250	799.35625	799.36250	General Use
58	769.359375			General Use	1018	799.3593750			General Use
59	769.365625	769.36875		General Use	1019	799.3656250	799.36875		General Use
60	769.371875			General Use	1020	799.3718750	100.00010		General Use
61	769.378125	769.38125	769.38750	General Use – Floating	1021	799.3781250	799.38125	799.38750	General Use – Floating
62	769.384375	700.00120	700.00700	Allotment General Use – Floating	1022	799.3843750	7 00.00 120	7 3 3 . 0 0 7 0 0	Allotment General Use – Floating
63	769.390625	769.39375		Allotment Interoperability	1022	799.3906250	799.39375		Allotment Interoperability
64	769.396875	103.33313		Interoperability	1023	799.3968750	133.33313		Interoperability
65	769.403125	769.40625	769.41250	State license	1024	799.4031250	799.40625	799.41250	State license
66	769.409375	703.40023	703.41230	State license	1025	799.4093750	733.40023	733.41230	State license
		700 44075					700 44075		
67	769.415625	769.41875		State license	1027	799.4156250	799.41875		State license
68	769.421875	700 40405	700 40750	State license	1028	799.4218750	700 40405	700 40750	State license
69	769.428125	769.43125	769.43750	State license	1029	799.4281250	799.43125	799.43750	State license
70	769.434375			State license	1030	799.4343750			State license
71	769.440625	769.44375		State license	1031	799.4406250	799.44375		State license
72	769.446875			State license	1032	799.4468750			State license
73	769.453125	769.45625	769.46250	State license	1033	799.4531250	799.45625	799.46250	State license
74	769.459375			State license	1034	799.4593750			State license
75	769.465625	769.46875		State license	1035	799.4656250	799.46875		State license
76	769.471875			State license	1036	799.4718750			State license
77	769.478125	769.48125	769.48750	General Use – Floating Allotment	1037	799.4781250	799.48125	799.48750	General Use – Floating Allotment
78	769.484375			General Use – Floating Allotment	1038	799.4843750			General Use – Floating Allotment
79	769.490625	769.49375		Interoperability	1039	799.4906250	799.49375		Interoperability
80	769.496875			Interoperability	1040	799.4968750			Interoperability
81	769.503125	769.50625	769.51250	General Use	1041	799.5031250	799.50625	799.51250	General Use
82	769.509375			General Use	1042	799.5093750			General Use
83	769.515625	769.51875		General Use	1043	799.5156250	799.51875		General Use
84	769.521875			General Use	1044	799.5218750			General Use
85	769.528125	769.53125	769.53750	General Use	1045	799.5281250	799.53125	799.53750	General Use
86	769.534375			General Use	1046	799.5343750			General Use

					γ				
87	769.540625	769.54375		General Use	1047	799.5406250	799.54375		General Use
88	769.546875			General Use	1048	799.5468750			General Use
89	769.553125	769.55625	769.56250	General Use	1049	799.5531250	799.55625	799.56250	General Use
90	769.559375			General Use	1050	799.5593750			General Use
91	769.565625	769.56875		General Use	1051	799.5656250	799.56875		General Use
92	769.571875			General Use	1052	799.5718750			General Use
93	769.578125	769.58125	769.58750	General Use	1053	799.5781250	799.58125	799.58750	General Use
94	769.584375			General Use	1054	799.5843750			General Use
95	769.590625	769.59375		General Use	1055	799.5906250	799.59375		General Use
96	769.596875			General Use	1056	799.5968750			General Use
97	769.603125	769.60625	769.61250	General Use	1057	799.6031250	799.60625	799.61250	General Use
98	769.609375			General Use	1058	799.6093750			General Use
99	769.615625	769.61875		General Use	1059	799.6156250	799.61875		General Use
100	769.621875			General Use	1060	799.6218750			General Use
101	769.628125	769.63125	769.63750	Air-Ground	1061	799.6281250	799.63125	799.63750	Air-Ground
102	769.634375			Air-Ground	1062	799.6343750			Air-Ground
103	769.640625	769.64375		Interoperability	1063	799.6406250	799.64375		Interoperability
104	769.646875			Interoperability	1064	799.6468750			Interoperability
105	769.653125	769.65625	769.66250	State license	1065	799.6531250	799.65625	799.66250	State license
106	769.659375			State license	1066	799.6593750			State license
107	769.665625	769.66875		State license	1067	799.6656250	799.66875		State license
108	769.671875			State license	1068	799.6718750			State license
109	769.678125	769.68125	769.68750	State license	1069	799.6781250	799.68125	799.68750	State license
110	769.684375			State license	1070	799.6843750			State license
111	769.690625	769.69375		State license	1071	799.6906250	799.69375		State license
112	769.696875			State license	1072	799.6968750			State license
113	769.703125	769.70625	769.71250	State license	1073	799.7031250	799.70625	799.71250	State license
114	769.709375			State license	1074	799.7093750			State license
115	769.715625	769.71875		State license	1075	799.7156250	799.71875		State license
116	769.721875			State license	1076	799.7218750			State license
117	769.728125	769.73125	769.73750	General Use – Floating Allotment	1077	799.7281250	799.73125	799.73750	General Use – Floating Allotment

118 769.74375 Allotment 1076 799.7406250 799.74375 1 119 769.740625 769.74375 Interoperability 1079 799.7406250 799.74375 1 120 769.746875 Interoperability 1080 799.7468750 1 121 769.753125 769.75625 769.76250 General Use 1081 799.7531250 799.75625 799.76250 122 769.759375 General Use 1082 799.7593750 1 123 769.765625 769.76875 General Use 1083 799.7656250 799.76875 124 769.771875 General Use 1084 799.7718750 1 125 769.778125 769.78750 General Use 1085 799.7781250 799.78750	eral Use – Floating Allotment Interoperability General Use General Use
120 769.746875 Interoperability 1080 799.7468750 Interoperability 121 769.753125 769.75625 769.76250 General Use 1081 799.7531250 799.75625 799.76250 122 769.759375 General Use 1082 799.7593750 1082 799.7656250 799.76875 123 769.765625 769.76875 General Use 1083 799.7656250 799.76875 124 769.771875 General Use 1084 799.7718750 125 769.778125 769.78750 General Use 1085 799.7781250 799.78125 799.78750	nteroperability General Use General Use General Use General Use General Use General Use
121 769.753125 769.75625 769.76250 General Use 1081 799.7531250 799.75625 799.76250 122 769.759375 General Use 1082 799.7593750 1082 1082 799.7656250 799.76875 1082 1083 799.7656250 799.76875 1084 799.7718750 1084 799.7718750 1084 799.7781250 799.78125 799.78750 1085 799.7781250 799.78125 799.78750 799.78750 1085 799.7781250 799.78750 1085 799.7781250 799.78750 1085 799.7781250 799.78750 1085 799.7781250 799.78750 1085 799.7781250 799.78750 1085 799.7781250 799.78750 1085 799.7781250 799.78750 1085 799.7781250 799.78750 1085 799.7781250 799.78750 1085 799.7781250 799.78750 1085 799.7781250 799.78750 1085 799.7781250 799.78750 1085 799.7781250 799.78750 1085 799.7781250 799.78750 1085 799.7781250 799.78750 1085 799.7781250 799.78750 1085	General Use General Use General Use General Use General Use General Use
122 769.759375 General Use 1082 799.7593750 1082 1082 799.7593750 1083 799.7656250 799.76875 1083 1083 799.7656250 799.76875 1084 1084 799.7718750 1084 1085 799.7781250 799.78125 799.78750 1085 799.7781250	General Use General Use General Use General Use General Use
123 769.765625 769.76875 General Use 1083 799.7656250 799.76875 124 769.771875 General Use 1084 799.7718750 125 769.778125 769.78125 769.78750 General Use 1085 799.7781250 799.78125 799.78750	General Use General Use General Use General Use
124 769.771875 General Use 1084 799.7718750 1084 799.7718750 1085 799.7781250 799.781250 799.78750 799.78750 799.781250 799.781250 799.78750 799.781250 799	General Use General Use
125 769.778125 769.78125 769.78750 General Use 1085 799.7781250 799.78125 799.78750	General Use
	General Use
126 769.784375 General Use 1086 799.7843750	
	General Use
127 769.790625 769.79375 General Use 1087 799.7906250 799.79375	
128 769.796875 General Use 1088 799.7968750	General Use
129 769.803125 769.80625 769.81250 General Use 1089 799.8031250 799.80625 799.81250	General Use
130 769.809375 General Use 1090 799.8093750	General Use
131 769.815625 769.81875 General Use 1091 799.8156250 799.81875	General Use
132 769.821875 General Use 1092 799.8218750	General Use
133 769.828125 769.83125 769.83750 General Use 1093 799.8281250 799.83125 799.83750	General Use
134 769.834375 General Use 1094 799.8343750	General Use
135 769.840625 769.84375 General Use 1095 799.8406250 799.84375	General Use
136 769.846875 General Use 1096 799.8468750	General Use
137 769.853125 769.85625 769.86250 General Use 1097 799.8531250 799.85625 799.86250	General Use
138 769.859375 General Use 1098 799.8593750	General Use
139 769.865625 769.86875 General Use 1099 799.8656250 799.86875	General Use
140 769.871875 General Use 1100 799.8718750	General Use
141 769.878125 769.88125 769.88750 General Use - Floating Allotment 1101 799.8781250 799.88125 799.88750 General Use - Floating Allotment	eral Use – Floating Allotment
142 769.884375 General Use - Floating Allotment 1102 799.8843750 General Use - Floating Allotment	eral Use – Floating Allotment
143 769.890625 769.89375 Interoperability 1103 799.8906250 799.89375	nteroperability
144 769.896875 Interoperability 1104 799.8968750	nteroperability
145 769.903125 769.90625 769.91250 State license 1105 799.9031250 799.90625 799.91250	State license
146 769.909375 State license 1106 799.9093750	State license
147 769.915625 769.91875 State license 1107 799.9156250 799.91875	State license
148 769.921875 State license 1108 799.9218750	State license

149	769.928125	769.93125	769.93750	State license	1109	799.9281250	799.93125	799.93750	State license
150	769.934375			State license	1110	799.9343750			State license
151	769.940625	769.94375		State license	1111	799.9406250	799.94375		State license
152	769.946875			State license	1112	799.9468750			State license
153	769.953125	769.95625	769.96250	State license	1113	799.9531250	799.95625	799.96250	State license
154	769.959375			State license	1114	799.9593750			State license
155	769.965625	769.96875		State license	1115	799.9656250	799.96875		State license
156	769.971875			State license	1116	799.9718750			State license
157	769.978125	769.98125	769.98750	General Use – Floating Allotment	1117	799.9781250	799.98125	799.98750	General Use – Floating Allotment
158	769.984375			General Use – Floating Allotment	1118	799.9843750			General Use – Floating Allotment
159	769.990625	769.99375		Interoperability	1119	799.9906250	799.99375		Interoperability
160	769.996875			Interoperability	1120	799.9968750			Interoperability
161	770.003125	770.00625	770.01250	General Use	1121	800.0031250	800.00625	800.01250	General Use
162	770.009375			General Use	1122	800.0093750			General Use
163	770.015625	770.01875		General Use	1123	800.0156250	800.01875		General Use
164	770.021875			General Use	1124	800.0218750			General Use
165	770.028125	770.03125	770.03750	General Use	1125	800.0281250	800.03125	800.03750	General Use
166	770.034375			General Use	1126	800.0343750			General Use
167	770.040625	770.04375		General Use	1127	800.0406250	800.04375		General Use
168	770.046875			General Use	1128	800.0468750			General Use
169	770.053125	770.05625	770.06250	General Use	1129	800.0531250	800.05625	800.06250	General Use
170	770.059375			General Use	1130	800.0593750			General Use
171	770.065625	770.06875		General Use	1131	800.0656250	800.06875		General Use
172	770.071875			General Use	1132	800.0718750			General Use
173	770.078125	770.08125	770.08750	General Use	1133	800.0781250	800.08125	800.08750	General Use
174	770.084375			General Use	1134	800.0843750			General Use
175	770.090625	770.09375		General Use	1135	800.0906250	800.09375		General Use
176	770.096875			General Use	1136	800.0968750			General Use
177	770.103125	770.10625	770.11250	General Use	1137	800.1031250	800.10625	800.11250	General Use
178	770.109375			General Use	1138	800.1093750			General Use
179	770.115625	770.11875		General Use	1139	800.1156250	800.11875		General Use
			_		 _		_		

181	180	770.121875			General Use	1140	800.1218750			General Use
182 770.194375			770 12125	770 12750				900 12125	000 12750	
1143 170,140625 170,14375 1140 114			770.13123	110.13130				000.13123	000.13730	
1144 800.146875 1144 800.158150 800.16250 80										5.555
1145 170 153125 170 15625 170 16250 State license			770.14375		1 1			800.14375		
1146 1146	184	770.146875			Interoperability	1144	800.1468750			Interoperability
1187 770.165625 770.16875 State license 1147 800.1666250 800.16875 State license 1188 770.171875 State license 1148 800.1718750 State license 1149 800.1781250 800.18125 800.18750 State license 1190 770.184375 State license 1150 800.1843750 State license 1151 800.1843750 State license 1151 800.196250 800.19375 State license 1152 800.19375 State license 1153 800.2031250 800.20250 800.21250 State license 1154 800.203750 State license 1154 800.203750 State license 1155 800.2156250 800.21250 800.21250 State license 1156 800.2216750 State license 1157 800.2218750 State license 1157 800.2218750 State license 1157 800.2218750 State license 1157 800.2218750 State license 1158 800.23125 800.23125 800.23750 State license 1157 800.2218750 State license 1157 800.2218750 State license 1158 800.23125 800.23125 800.23750 State license 1157 800.2218750 State license 1157 800.2218750 State license 1158 800.23125 800.23125 800.23750 General Use - Floating Allorment 1158 800.2343750 General Use - Floating Allorment 1158 800.2343750 General Use - Floating Allorment 1159 800.2486750 Interoperabilty 1159 800.2486750 Interoperabilty 1159 800.2486750 Interoperabilty 1160 800.2486750 General Use 1160 800.2666250 800.28750 General Use 1160 800.2843750 General Use 1160 800.2843750 General Use 1160 800.2843750 General Use 1160 800.286750 General Use 1160 800.3031250 800.3031250 General Use 1160 800.3031250	185	770.153125	770.15625	770.16250	State license	1145	800.1531250	800.15625	800.16250	State license
1148 770.171875	186	770.159375			State license	1146	800.1593750			State license
1149 800.178125 800.18125 800.18750 State license	187	770.165625	770.16875		State license	1147	800.1656250	800.16875		State license
190 770.184375 State license 1150 800.1843750 State license 1151 800.1906250 800.19375 State license 1152 800.19375 State license 1153 800.2031250 800.20625 800.21250 State license 1153 800.2031250 800.20625 800.21250 State license 1155 800.215625 770.215625 770.21875 State license 1155 800.216250 800.21875 State license 1156 800.2218750 State license 1157 800.2218750 State license 1158 800.2218750 State license 1157 800.2218750 State license 1158 800.23125 800.23125 800.23750 State license 1157 800.2218750 State license 1158 800.2218750 State license 1158 800.23125 800.23125 800.23750 State license 1158 800.2218750 State license 1159 800.23125 800.23125 800.23750 State license 1159 800.2218750 State license 1159 800.2218750 State license 1159 800.2218750 State license 1159 800.2406250 800.23125 800.23750 State license 1159 800.2406250 800.23125 800.	188	770.171875			State license	1148	800.1718750			State license
191 770.190625 770.19375 State license 1151 800.1906250 800.19375 State license 1152 800.1968750 State license 1152 800.1968750 State license 1153 800.293750 State license 1154 800.293750 State license 1154 800.293750 State license 1154 800.293750 State license 1155 800.2156250 800.21250 State license 1155 800.2156250 800.21875 State license 1156 800.293750 State license 1157 800.2218750 State license 1158 800.231250 800.23750 State license 1157 800.2281250 800.23125 800.23750 General Use - Floating Allotment 1158 800.2343750 State license 1158 800.2343750 State license 1157 800.2281250 800.23125 800.23750 General Use - Floating Allotment 1158 800.2343750 State license 1158 800.2343750 State license 1159 800.248750 State license 1159 800.2343750 State license 1159 800.2466250 800.23125 800.23750 State license 1159 800.2466250 800.23750 State license 1160 800.2466250 800.23750 State license 1160 800.2466250 800.24375 State license 1160	189	770.178125	770.18125	770.18750	State license	1149	800.1781250	800.18125	800.18750	State license
192 770.196875 State license 1152 800.1968750 State license 1153 800.2031250 800.21250 State license 1153 800.2031250 800.20625 800.21250 State license 1154 800.2031250 800.2031250 800.21250 State license 1155 800.218750 State license 1155 800.218750 State license 1155 800.218750 State license 1156 800.2218750 State license 1156 800.2218750 State license 1156 800.2218750 State license 1157 800.2281250 800.231250 800.23750 State license 1157 800.2281250 800.231250 800.23750 General Use - Floating Allotment 1158 800.2281250 800.231250 800.23750 General Use - Floating Allotment 1158 800.2343750 General Use - Floating Allotment 1159 800.2468750 Interoperability 1160 800.2468750 Interoperability 1160 800.2468750 Interoperability 1160 800.2468750 General Use 1162 800.2593750 General Use 1162 800.2593750 General Use 1162 800.2593750 General Use 1164 800.2718750 General Use 1164 800.2718750 General Use 1164 800.2718750 General Use 1164 800.2718750 General Use 1166 800.2843750 General Use 1166 800.2843750 General Use 1166 800.2843750 General Use 1167 800.296875 General Use 1167 800.296875 General Use 1167 800.296875 General Use 1168 800.2968750 General Use 1167 800.296875 General Use 1168 800.2968750 General Use 1169 800.3031250 800.30625 800.31250 General Use 1169 8	190	770.184375			State license	1150	800.1843750			State license
193 770.203125 770.20625 770.21250 State license 1153 800.2031250 800.20625 800.21250 State license 1154 800.203750 State license 1155 800.2156250 800.21875 State license 1156 800.21875 State license 1156 800.21875 State license 1156 800.21875 State license 1157 800.2281250 800.23125 800.23750 State license 1157 800.2281250 800.23125 800.23750 State license 1157 800.2281250 800.23125 800.23750 General Use – Floating Allotment 1157 800.2281250 800.23125 800.23750 General Use – Floating Allotment 1158 800.234375 General Use – Floating Allotment 1159 800.2468250 800.23125 800.23750 General Use – Floating Allotment 1159 800.2468250 800.24375 Interoperability 1160 800.2468750 Interoperability 1160 800.2468750 Interoperability 1160 800.2531250 800.25625 800.26250 General Use 1161 800.2531250 800.26625 800.26250 General Use 1162 800.2593750 General Use 1163 800.266250 800.26625 800.26505 General Use 1164 800.2718750 General Use 1164 800.2718750 General Use 1165 800.2781250 800.28750 General Use 1166 800.2781250 800.28750 General Use 1166 800.2781250 800.28750 General Use 1167 800.296875 General Use 1167 800.296875 General Use 1168 800.2968750 General Use 1168 800.2968750 General Use 1169 800.3031250 800.30625 800.31250 General Use 1169 800.3031250 800.30625 80	191	770.190625	770.19375		State license	1151	800.1906250	800.19375		State license
194 770.209375 State license 1154 800.2093750 State license 1155 800.2156250 800.21875 State license 1155 800.2156250 800.21875 State license 1156 800.2218750 State license 1157 800.2281250 800.23125 800.23750 General Use - Floating Allotment 1158 800.2343750 General Use - Floating Allotment 1159 800.2406250 800.2406250 800.2406250 800.2406250 800.2406250 800.2406250 800.2406250 Receptability 1160 800.2468750 Receptability 1160 800.2468750 General Use 1161 800.2531250 800.26250 General Use 1162 800.2593750 General Use 1163 800.2656250 800.26550 General Use 1164 800.2718750 General Use 1165 800.2718750 General Use 1165 800.2718750 General Use 1166 800.2843750 General Use 1166 800.2843750 General Use 1166 800.2843750 General Use 1167 800.2906250 800.28125 800.28750 General Use 1167 800.2906250 800.28125 800.28750 General Use 1167 800.2906250 800.29375 General Use 1167 800.2906250 800.29375 General Use 1167 800.2906250 800.39375 General Use 1167 800.2906250 800.30625 800.31250 General Use 1168 800.3031250 800.30625 800.31250 General Use 1169 800.3031250 800.3062	192	770.196875			State license	1152	800.1968750			State license
195 770.215625 770.21875 State license 1155 800.2156250 800.21875 State license 1196 770.221875 State license 1156 800.2218750 State license 1197 770.228125 770.23125 770.23750 General Use – Floating Allotment 1157 800.2281250 800.23125 800.23750 General Use – Floating Allotment 1158 800.2343750 General Use – Floating Allotment 1158 800.2343750 General Use – Floating Allotment 1159 800.2406250 800.24375 Interoperability 1159 800.2406250 800.24375 Interoperability 1160 800.2468750 Interoperability 1160 800.2531250 800.26250 General Use 1161 800.2531250 800.25625 800.26250 General Use 1162 800.2593750 General Use 1162 800.2593750 General Use 1163 800.2656250 800.26875 General Use 1164 800.2718750 General Use 1164 800.2718750 General Use 1165 800.2718750 General Use 1166 800.2843750 General Use 1166 800.2843750 General Use 1166 800.2843750 General Use 1166 800.2843750 General Use 1167 800.2906250 800.29375 General Use 1167 800.2906250 800.29375 General Use 1167 800.2906250 800.30525 800.31250 General Use 1168 800.2906250 800.30525 800.31250 General Use 1169 800.3031250 800.30525 800.31250 General Use 1169 800.30	193	770.203125	770.20625	770.21250	State license	1153	800.2031250	800.20625	800.21250	State license
196 770.221875	194	770.209375			State license	1154	800.2093750			State license
197 770.228125 770.23125 770.23750 General Use - Floating Allotment 1157 800.2281250 800.23125 800.23750 General Use - Floating Allotment 1158 800.2343750 General Use - Floating Allotment 1158 800.2343750 General Use - Floating Allotment 1159 800.2406250 800.24375 Interoperability 1159 800.2406250 800.24375 Interoperability 1160 800.2406250 800.24375 Interoperability 1160 800.2468750 Interoperability 1160 800.2531250 800.25625 800.26250 General Use 1161 800.2531250 800.25625 800.26250 General Use 1162 800.2593750 General Use 1163 800.2718750 General Use 1164 800.2718750 General Use 1164 800.2718750 General Use 1164 800.2718750 General Use 1164 800.2718750 General Use 1165 800.2843750 General Use 1166 800.2843750 General Use 1166 800.2843750 General Use 1167 800.2906250 800.29375 General Use 1167 800.2906250 800.29375 General Use 1167 800.2906250 800.29375 General Use 1168 800.2906250 800.29375 General Use 1168 800.2906250 800.29375 General Use 1169 800.3031250 800.30625 800.31250 General Use 1169 800.3031250 800.30625 800.30625 800.30625 800.30625 800.30625 800	195	770.215625	770.21875		State license	1155	800.2156250	800.21875		State license
197 770.226125 770.23125 770.23750 Allotment 1157 800.2261250 800.23125 800.23750 Allotment 1158 800.2343750 General Use - Floating Allotment 1159 800.2406250 800.24375 Interoperability 1159 800.2406250 800.24375 Interoperability 1160 800.2468750 Interoperability 1160 800.2531250 800.26250 General Use 1161 800.2531250 800.26250 General Use 1162 800.2531250 800.26250 General Use 1163 800.266250 800.26875 General Use 1163 800.266250 800.26875 General Use 1164 800.2718750 General Use 1164 800.2718750 General Use 1165 800.2781250 800.2843750 General Use 1165 800.2843750 General Use 1166 800.2843750 General Use 1167 800.2906250 800.29375 General Use 1167 800.2906250 800.3031250 General Use 1167 800.2906250 800.3031250 General Use 1168 800.3031250 800.3031250 General Use 1169 800.3031250 800.30625 800.31250 General U	196	770.221875			State license	1156	800.2218750			State license
198 770.234373	197	770.228125	770.23125	770.23750	•	1157	800.2281250	800.23125	800.23750	
200 770.246875	198	770.234375				1158	800.2343750			
201 770.253125 770.25625 770.26250 General Use 1161 800.2531250 800.25625 800.26250 General Use 202 770.25375 General Use 1162 800.2593750 General Use 203 770.265625 770.26875 General Use 1163 800.2656250 800.26875 General Use 204 770.271875 General Use 1164 800.2718750 General Use 205 770.278125 770.28125 770.28750 General Use 1165 800.2781250 800.28125 800.28750 General Use 206 770.284375 General Use 1166 800.2843750 General Use General Use 207 770.290625 770.29375 General Use 1167 800.2906250 800.29375 General Use 208 770.303125 770.30625 770.31250 General Use 1169 800.3031250 800.30625 800.31250 General Use	199	770.240625	770.24375		Interoperability	1159	800.2406250	800.24375		Interoperability
202 770.259375 General Use 1162 800.2593750 General Use 203 770.265625 770.26875 General Use 1163 800.2656250 800.26875 General Use 204 770.271875 General Use 1164 800.2718750 General Use 205 770.278125 770.28125 770.28750 General Use 1165 800.2781250 800.28125 800.28750 General Use 206 770.284375 General Use 1166 800.2843750 General Use 207 770.290625 770.29375 General Use 1167 800.2906250 800.29375 General Use 208 770.296875 General Use 1168 800.2968750 General Use 209 770.303125 770.30625 770.31250 General Use 1169 800.3031250 800.30625 800.31250 General Use	200	770.246875			Interoperability	1160	800.2468750			Interoperability
203 770.265625 770.26875 General Use 1163 800.2656250 800.26875 General Use 204 770.271875 General Use 1164 800.2718750 General Use 205 770.278125 770.28125 770.28750 General Use 1165 800.2781250 800.28125 800.28750 General Use 206 770.284375 General Use 1166 800.2843750 General Use 207 770.290625 770.29375 General Use 1167 800.2906250 800.29375 General Use 208 770.296875 General Use 1168 800.2968750 General Use 209 770.303125 770.30625 770.31250 General Use 1169 800.3031250 800.31250 General Use	201	770.253125	770.25625	770.26250	General Use	1161	800.2531250	800.25625	800.26250	General Use
204 770.271875 General Use 1164 800.2718750 General Use 205 770.278125 770.28125 770.28750 General Use 1165 800.2781250 800.28125 800.28750 General Use 206 770.284375 General Use 1166 800.2843750 General Use 207 770.290625 770.29375 General Use 1167 800.2906250 800.29375 General Use 208 770.296875 General Use 1168 800.2968750 General Use 209 770.303125 770.30625 770.31250 General Use 1169 800.3031250 800.30625 800.31250 General Use	202	770.259375			General Use	1162	800.2593750			General Use
205 770.278125 770.28125 770.28750 General Use 1165 800.2781250 800.28125 800.28750 General Use 206 770.284375 General Use 1166 800.2843750 General Use 207 770.290625 770.29375 General Use 1167 800.2906250 800.29375 General Use 208 770.296875 General Use 1168 800.2968750 General Use 209 770.303125 770.30625 770.31250 General Use 1169 800.3031250 800.30625 800.31250 General Use	203	770.265625	770.26875		General Use	1163	800.2656250	800.26875		General Use
206 770.284375 General Use 1166 800.2843750 General Use 207 770.290625 770.29375 General Use 1167 800.2906250 800.29375 General Use 208 770.296875 General Use 1168 800.2968750 General Use 209 770.303125 770.30625 770.31250 General Use 1169 800.3031250 800.30625 800.31250 General Use	204	770.271875			General Use	1164	800.2718750			General Use
207 770.290625 770.29375 General Use 1167 800.2906250 800.29375 General Use 208 770.296875 General Use 1168 800.2968750 General Use 209 770.303125 770.30625 770.31250 General Use 1169 800.3031250 800.30625 800.31250 General Use	205	770.278125	770.28125	770.28750	General Use	1165	800.2781250	800.28125	800.28750	General Use
208 770.296875 General Use 1168 800.2968750 General Use 209 770.303125 770.30625 770.31250 General Use 1169 800.3031250 800.30625 800.31250 General Use	206	770.284375			General Use	1166	800.2843750			General Use
209 770.303125 770.30625 770.31250 General Use 1169 800.3031250 800.30625 800.31250 General Use	207	770.290625	770.29375		General Use	1167	800.2906250	800.29375		General Use
	208	770.296875			General Use	1168	800.2968750			General Use
210 770.309375 General Use 1170 800.3093750 General Use	209	770.303125	770.30625	770.31250	General Use	1169	800.3031250	800.30625	800.31250	General Use
	210	770.309375			General Use	1170	800.3093750			General Use

	1	1	1			1	1	, ,	
211	770.315625	770.31875		General Use	1171	800.3156250	800.31875		General Use
212	770.321875			General Use	1172	800.3218750			General Use
213	770.328125	770.33125	770.33750	General Use	1173	800.3281250	800.33125	800.33750	General Use
214	770.334375			General Use	1174	800.3343750			General Use
215	770.340625	770.34375		General Use	1175	800.3406250	800.34375		General Use
216	770.346875			General Use	1176	800.3468750			General Use
217	770.353125	770.35625	770.36250	General Use	1177	800.3531250	800.35625	800.36250	General Use
218	770.359375			General Use	1178	800.3593750			General Use
219	770.365625	770.36875		General Use	1179	800.3656250	800.36875		General Use
220	770.371875			General Use	1180	800.3718750			General Use
221	770.378125	770.38125	770.38750	General Use – Floating Allotment	1181	800.3781250	800.38125	800.38750	General Use – Floating Allotment
222	770.384375			General Use – Floating Allotment	1182	800.3843750			General Use – Floating Allotment
223	770.390625	770.39375		Interoperability	1183	800.3906250	800.39375		Interoperability
224	770.396875			Interoperability	1184	800.3968750			Interoperability
225	770.403125	770.40625	770.41250	State license	1185	800.4031250	800.40625	800.41250	State license
226	770.409375			State license	1186	800.4093750			State license
227	770.415625	770.41875		State license	1187	800.4156250	800.41875		State license
228	770.421875			State license	1188	800.4218750			State license
229	770.428125	770.43125	770.43750	State license	1189	800.4281250	800.43125	800.43750	State license
230	770.434375			State license	1190	800.4343750			State license
231	770.440625	770.44375		State license	1191	800.4406250	800.44375		State license
232	770.446875			State license	1192	800.4468750			State license
233	770.453125	770.45625	770.46250	State license	1193	800.4531250	800.45625	800.46250	State license
234	770.459375			State license	1194	800.4593750			State license
235	770.465625	770.46875		State license	1195	800.4656250	800.46875		State license
236	770.471875			State license	1196	800.4718750			State license
237	770.478125	770.48125	770.48750	General Use – Floating Allotment	1197	800.4781250	800.48125	800.48750	General Use – Floating Allotment
238	770.484375			General Use – Floating Allotment	1198	800.4843750			General Use – Floating Allotment
239	770.490625	770.49375		Interoperability	1199	800.4906250	800.49375		Interoperability
240	770.496875			Interoperability	1200	800.4968750			Interoperability
241	770.503125	770.50625	770.51250	General Use	1201	800.5031250	800.50625	800.51250	General Use
				-		-	·		

242 770.509375 General Use 1202 800.5093750 General Use 1203 800.5186250 800.51875 General Use 1204 800.5218750 General Use 1204 800.5218750 General Use 1205 800.5186250 800.51875 General Use 1206 800.5218750 General Use 1207 800.5408250 800.53175 General Use 1208 800.5408250 800.53175 General Use 1208 800.5408250 800.54375 General Use 1208 800.5408250 800.54375 General Use 1208 800.5408250 800.54375 General Use 1209 800.531250 800.5608250 800.5608250 800.5608250 600.5608250 800.5608250 800.5608250 600.560825										
244 770.521875	242	770.509375			General Use	1202	800.5093750			General Use
245 770.528125 770.53125 770.53750 General Use 1206 800.53125 800.53750 General Use 1206 800.5343750	243	770.515625	770.51875		General Use	1203	800.5156250	800.51875		General Use
246 770.534375 General Use 1206 800.5343750 General Use 1207 800.5408250 800.54375 General Use 1207 800.5408250 800.54375 General Use 1208 800.5468750 General Use 1208 800.5468750 General Use 1208 800.5468750 General Use 1208 800.5468750 General Use 1208 800.55625 800.5625 800.56250 General Use 1208 800.55625 800.5625 800.56250 General Use 1208 800.55625 800.56250 General Use 1208 800.55625 800.56250 General Use 1208 800.55625 800.56250 General Use 1210 800.5593750 General Use 1211 800.5668250 800.56875 General Use 1212 800.5718750 General Use 1213 800.5781250 800.58750 General Use 1214 800.5843750 General Use 1214 800.5843750 General Use 1214 800.5843750 General Use 1215 800.5906250 800.59375 General Use 1216 800.5906250 800.59375 General Use 1216 800.5906250 800.6025 800.61250 General Use 1217 800.601250 800.601250 800.61250 General Use 1218 800.6033750 General Use 1228 800.633750 General Use 1228 800.	244	770.521875			General Use	1204	800.5218750			General Use
247 770.540625 770.54375 General Use 1207 800.5406250 800.54375 General Use 248 770.546875 770.56250 General Use 1208 800.5468750 General Use 1209 800.5531250 800.56250 General Use 1209 800.5531250 800.56250 General Use 1210 800.5593750 General Use 1211 800.566250 800.56875 General Use 1211 800.5781250 800.58750 General Use 1212 800.5781250 800.58750 General Use 1212 800.5781250 800.58750 General Use 1213 800.5781250 800.58750 General Use 1214 800.5643750 General Use 1214 800.5643750 General Use 1214 800.5643750 General Use 1215 800.5906250 800.59375 General Use 1216 800.5906250 800.59375 General Use 1216 800.5906250 800.59375 General Use 1216 800.5906250 800.69375 General Use 1217 800.6031250 800.6025 800.61250 General Use 1218 800.6033750 General Use 1218 800.6343750 General Use 12210 800.646250 800.64375 General Use 12220 800.6343750 General Use 1222	245	770.528125	770.53125	770.53750	General Use	1205	800.5281250	800.53125	800.53750	General Use
248 770.546875 General Use 1208 800.5468750 General Use 1209 800.5531250 800.56250 General Use 1209 800.5531250 800.56250 General Use 1209 800.5531250 800.56625 800.56250 General Use 1210 800.5593750 General Use 1211 800.5593750 General Use 1211 800.556250 800.56875 General Use 1211 800.556250 800.56875 General Use 1212 800.5718750 General Use 1213 800.5718750 General Use 1214 800.581250 800.58125 800.58750 General Use 1214 800.5813250 800.58125 800.58750 General Use 1214 800.5813750 General Use 1214 800.5813750 General Use 1215 800.5906250 800.59375 General Use 1216 800.5906250 800.59375 General Use 1216 800.5906250 800.59375 General Use 1216 800.5968750 General Use 1216 800.5968750 General Use 1217 800.6031250 800.60625 800.61250 General Use 1218 800.6093750 General Use 1229 800.618750 General Use 1220 800.631250 800.63125 800.63750 Air-Ground 1221 800.6281250 800.63125 800.63750 Air-Ground 1222 800.6343750 Interoperability 1223 800.6466750 Interoperability 1224 800.6466750 Interoperability 1224 800.6466750 Interoperability 1224 800.6665250 800.66250 800.66250 State Icense 1226 800.6531750 800.663750 State Icense 1226 800.6631750 State Icense 1226 800.6631750 State Icense 1227 800.6665250 800.663750 State Icense 1228 800.6781250 800.68750 State Icense 1227 800.6665250 800.663750 State Icense 1228 800.6781250 800.68750 State Icense 1229 800.6781250 800.68750	246	770.534375			General Use	1206	800.5343750			General Use
249 770.553125 770.55625 770.56250 General Use 1209 800.5531250 800.56250 800.56250 General Use 1210 800.5593750 General Use 1211 800.5593750 General Use 1211 800.5593750 General Use 1211 800.556250 800.56875 General Use 1212 800.5718750 General Use 1213 800.5718750 General Use 1214 800.5843750 General Use 1214 800.5843750 General Use 1215 800.5908250 800.58750 General Use 1215 800.5908250 800.58750 General Use 1216 800.5968750 General Use 1216 800.5968750 General Use 1217 800.6031250 800.6025 800.61250 General Use 1218 800.603750 General Use 1219 800.6156250 800.61250 General Use 1219 800.618750 General Use 1219 800.618750 General Use 1219 800.618750 General Use 1219 800.63125 800.63750 Air-Ground 1220 800.63125 800.63750 Air-Ground 1221 800.6343750 Air-Ground 1222 800.6343750 Air-Ground 1222 800.6343750 Air-Ground 1222 800.6343750 Air-Ground 1223 800.6343750 Air-Ground 1224 800.6343750 Air-Ground 1225 800.6343750 Air-Ground 1226 800.6343750 Air-Ground 1226 800.6343750 Air-Ground 1226 800.6343750 Air-Ground 1226 800.6343750 Air-Ground 1227 800.6343750 Air-Ground 1228 800.6343750 Air-Ground 1229 800.63468750 Air-Ground 1226 800.6593750 Air-Ground 1226 800.6593750 Air-Ground 1226 800.6593750 Air-Ground 1226 800.6593750 Air-Ground 1227 800.656250 800.66675 State license 1228 800.6718750 Air-Ground 1228	247	770.540625	770.54375		General Use	1207	800.5406250	800.54375		General Use
250 770.559375 General Use 1210 800.5593750 General Use 1211 800.568250 800.56875 General Use 1212 800.5718750 General Use 1213 800.5718750 General Use 1214 800.5718750 General Use 1214 800.58125 800.58125 800.58750 General Use 1214 800.58125 800.58125 800.58750 General Use 1214 800.58125 800.58125 800.58750 General Use 1214 800.58125 800.68125 800	248	770.546875			General Use	1208	800.5468750			General Use
251 770.565625 770.56875 General Use 1211 800.5656250 800.56875 General Use 1212 800.571875 General Use 1213 800.5718750 General Use 1214 800.5718750 General Use 1214 800.58125 800.58125 800.58750 General Use 1214 800.5813750 General Use 1214 800.5813750 General Use 1215 800.5906250 800.59375 General Use 1216 800.5906250 800.59375 General Use 1216 800.5906250 800.59375 General Use 1217 800.6031250 800.60625 800.61250 General Use 1218 800.6093750 General Use 1219 800.6156250 800.61250 General Use 1220 800.6218750 General Use 1220 800.6218750 General Use 1220 800.631250 800.63125 800.63750 Air-Ground 1221 800.6218750 Air-Ground 1222 800.631250 800.63125 800.63750 Air-Ground 1222 800.631250 800.643750 Interoperability 1224 800.656250 800.66250 State license 1225 800.6531250 800.66250 State license 1226 800.6593750 State license 1226 800.6571250 State license 1226 800.6571250 800.68125 800.68125 800.68750 State license 1226 800.6718750 State license 1227 800.666250 800.68125 800.68750 State license 1228 800.6718750 State license 1229 800.6718750 State license 1229 800.6718750 State license 1229 800.6718750 State license 1229 800.681250 800.68125 800.68750 State license 1229 800.6718750 State license 1229 800.681250 800.68125 800.68750 State license 1229 800.681250 800.68125 800.68750 State license 1229 800	249	770.553125	770.55625	770.56250	General Use	1209	800.5531250	800.55625	800.56250	General Use
252 770.571875 General Use 1212 800.5718750 General Use 1213 800.5781250 800.58125 800.58750 General Use 1214 800.5843750 General Use 1214 800.5843750 General Use 1215 800.5906250 800.59375 General Use 1216 800.5906250 800.59375 General Use 1217 800.6031250 800.60250 800.61250 General Use 1217 800.6031250 800.60250 800.61250 General Use 1218 800.6031250 800.61250 General Use 1218 800.6031250 800.61250 General Use 1218 800.6031250 800.61875 General Use 1218 800.6281250 800.631250 800.631250 General Use 1220 800.6218750 General Use 1220 800.6218750 General Use 1220 800.631250 800.631250 800.63750 Air-Ground 1221 800.6281250 800.631250 800.63750 Air-Ground 1222 800.6343750 Air-Ground 1222 800.63531250 800.6656250 80	250	770.559375			General Use	1210	800.5593750			General Use
253 770.578125 770.58125 770.58750 General Use 1213 800.5781250 800.58125 800.58750 General Use 1214 800.5843750 General Use 1215 800.59375 General Use 1215 800.59375 General Use 1216 800.59375 General Use 1216 800.59375 General Use 1216 800.5968750 General Use 1216 800.5968750 General Use 1217 800.6031250 800.6025 800.61250 General Use 1218 800.6093750 General Use 1219 800.6156250 800.61250 General Use 1219 800.6156250 800.61875 General Use 1219 800.6156250 800.61875 General Use 1220 800.6218750 General Use 1220 800.6218750 General Use 1220 800.631250 800.63125 800.63750 Air-Ground 1221 800.6281250 800.63125 800.63750 Air-Ground 1222 800.6343750 Air-Ground 1222 800.6343750 Air-Ground 1222 800.6343750 Air-Ground 1224 800.6468750 Air-Ground 1224 800.6468750 Air-Ground 1224 800.6468750 Air-Ground 1224 800.6468750 Air-Ground 1225 800.6531250 800.66250 800.6	251	770.565625	770.56875		General Use	1211	800.5656250	800.56875		General Use
254 770.584375 General Use 1214 800.5843750 General Use 1215 800.5906250 800.59375 General Use 1216 800.5968750 General Use 1216 800.5968750 General Use 1216 800.5968750 General Use 1217 800.6031250 800.6025 800.61250 General Use 1218 800.6031250 800.6025 800.61250 General Use 1218 800.6093750 General Use 1218 800.6093750 General Use 1218 800.6093750 General Use 1219 800.6156250 800.61875 General Use 1220 800.61875 General Use 1220 800.6218750 General Use 1220 800.631250 800.63125 800.63750 Air-Ground 1221 800.6281250 800.63125 800.63750 Air-Ground 1222 800.6343750 Air-Ground 1223 800.636250 800.636250 800.63250 State license 1226 800.633750 Air-Ground 1226 800.633750 Air-Groun	252	770.571875			General Use	1212	800.5718750			General Use
255 770.590625 770.59375 General Use 1215 800.5906250 800.59375 General Use 1216 800.5968750 General Use 1217 800.6031250 800.6025 800.61250 General Use 1217 800.6031250 800.6025 800.61250 General Use 1218 800.6031250 800.61250 General Use 1218 800.6031250 800.61250 General Use 1219 800.6156250 800.61250 General Use 1219 800.6156250 800.61875 General Use 1219 800.6156250 800.61875 General Use 1220 800.6218750 General Use 1220 800.6218750 General Use 1220 800.631250 800.63125 800.63750 Air-Ground 1221 800.6281250 800.63125 800.63750 Air-Ground 1222 800.6343750 Air-Ground 1222 800.6343750 Air-Ground 1222 800.6343750 Air-Ground 1222 800.6466250 800.64375 Interoperability 1224 800.6468750 Interoperability 1224 800.6468750 Interoperability 1224 800.6468750 Interoperability 1224 800.653125 800.6525 800.66250 State license 1226 800.6531250 800.66250 State license 1226 800.6531250 800.66250 State license 1226 800.653750 State license 1226 800.653750 State license 1226 800.663550 State license 1227 800.6636250 800.68750 State license 1228 800.6718750 State license 1228 800.6718750 State license 1228 800.6718750 State license 1229 800.6718750 State license 1229 800.6718750 State license 1229 800.6718750 State license 1229 800.6843750 State license 1229 800.6806250 800.689375 State license 1230 800.6806250 800.	253	770.578125	770.58125	770.58750	General Use	1213	800.5781250	800.58125	800.58750	General Use
1216 800.5968750 General Use 1217 800.6031250 800.60625 800.61250 General Use 1218 800.6031250 800.60625 800.61250 General Use 1218 800.6031250 800.60625 800.61250 General Use 1218 800.6093750 General Use 1219 800.6156250 800.61875 General Use 1219 800.6156250 800.61875 General Use 1219 800.6218750 General Use 1220 800.63125 800.63750 Air-Ground 1221 800.6281250 800.63750 Air-Ground 1222 800.6343750 Air-Ground 1222 800.6343750 Air-Ground 1222 800.6343750 Air-Ground 1223 800.6406250 800.64375 Interoperability 1224 800.6468750 Interoperability 1224 800.6468750 Interoperability 1224 800.65631250 800.653125 800.66250 State license 1225 800.6531250 800.66250 State license 1226 800.6593750 State license 1227 800.656250 800.66875 State license 1228 800.6718750 State license 1228 800.6718750 State license 1228 800.6718750 State license 1229 800.6781250 800.68125 800.68750 State license 1228 800.6781250 800.68125 800.68750 State license 1229 800.6781250 800.68125 800.68750 State license 1227 800.6843750 State license 1228 800.6843750 State license 1229 800.6781250 800.68125 800.68750 State license 1227 800.6843750 State license 1228 800.6843750 State license 1	254	770.584375			General Use	1214	800.5843750			General Use
257 770.603125 770.60625 770.61250 General Use 1217 800.6031250 800.60625 800.61250 General Use 1218 800.6093750 General Use 1219 800.6156250 800.61875 General Use 1219 800.6156250 800.61875 General Use 1219 800.6156250 800.61875 General Use 1219 800.6218750 General Use 1220 800.6218750 General Use 1220 800.6218750 General Use 1221 800.6281250 800.63125 800.63750 Air-Ground 1221 800.6281250 800.63125 800.63750 Air-Ground 1222 800.6343750 Air-Ground 1222 800.6343750 Air-Ground 1222 800.64375 Air-Ground 1223 800.6406250 800.64375 Air-Ground 1224 800.6406250 800.64375 Air-Ground 1224 800.6406250 800.64375 Air-Ground 1224 800.6406250 800.653750 Air-Ground 1224 800.6406250 800.653750 Air-Ground 1225 800.6531250 800.65625 800.66250 State license 1226 800.6531250 800.65625 800.66250 State license 1226 800.656250 800.66250 State license 1227 800.6656250 800.66875 State license 1228 800.6718750 State license 1228 800.6718750 State license 1229 800.6718750 State license 1229 800.6718750 State license 1229 800.6718750 State license 1229 800.6843750 State license 1230 800.6843750 State license 1231 800.6906250 800.69375 State license 1231 80	255	770.590625	770.59375		General Use	1215	800.5906250	800.59375		General Use
1218 800.6093750 General Use 1218 800.6093750 General Use 1219 800.6156250 800.61875 General Use 1219 800.6156250 800.61875 General Use 1219 800.6218750 General Use 1220 800.63125 800.63125 800.63750 Air-Ground 1221 800.6281250 800.63125 800.63750 Air-Ground 1222 800.6343750 Air-Ground 1222 800.6343750 Air-Ground 1223 800.6406250 800.64375 Interoperability 1223 800.6406250 800.64375 Interoperability 1224 800.6468750 Interoperability 1224 800.6468750 Interoperability 1224 800.656250 800.65625 800.66250 State license 1226 800.6593750 State license 1226 800.6593750 State license 1226 800.6593750 State license 1227 800.6656250 800.68125 800.68750 State license 1228 800.6718750 State license 1228 800.6718750 State license 1228 800.6718750 State license 1229 800.6781250 800.68125 800.68750 State license 1229 800.6781250 800.68125 800.68750 State license 1229 800.6781250 800.68125 800.68750 State license 1220 800.6843750 State license 1221 800.6906250 800.693750 State license 1221 800.6906250 800.68125 800.68750 State license 1221 800.6906250 800.68125 800.68750 State license 1221 800.6906250 800.69375 State license 1231 800.6906250 800.69375	256	770.596875			General Use	1216	800.5968750			General Use
259 770.615625 770.61875 General Use 1219 800.6156250 800.61875 General Use 1260 770.621875 General Use 1220 800.6218750 General Use 1220 800.6218750 General Use 1221 800.6281250 800.63125 800.63750 Air-Ground 1221 800.6281250 800.63125 800.63750 Air-Ground 1222 800.6343750 Air-Ground 1222 800.6343750 Air-Ground 1223 800.6406250 800.64375 Interoperability 1223 800.6406250 800.64375 Interoperability 1224 800.6468750 Interoperability 1224 800.6468750 Interoperability 1224 800.656250 800.65625 800.66250 State license 1225 800.6593750 State license 1226 800.6593750 State license 1226 800.656250 800.66875 State license 1227 800.6666250 800.66875 State license 1228 800.6718750 State license 1228 800.6781250 800.68750 State license 1229 800.6781250 800.68750 State license 1220 800.6843750 State license 1220 800.6843750	257	770.603125	770.60625	770.61250	General Use	1217	800.6031250	800.60625	800.61250	General Use
260 770.621875 General Use 1220 800.6218750 General Use	258	770.609375			General Use	1218	800.6093750			General Use
261 770.628125 770.63125 770.63750 Air-Ground 1221 800.6281250 800.63125 800.63750 Air-Ground 262 770.634375 Air-Ground 1222 800.6343750 Air-Ground 263 770.640625 770.64375 Interoperability 1223 800.6406250 800.64375 Interoperability 264 770.646875 Interoperability 1224 800.6468750 Interoperability 265 770.653125 770.65625 770.66250 State license 1225 800.6531250 800.6525 800.66250 State license 266 770.659375 State license 1226 800.6593750 State license 267 770.665625 770.66875 State license 1227 800.656250 800.66875 State license 268 770.671875 State license 1228 800.6718750 State license 269 770.678125 770.68125 770.68750 State license 1229 800.6781250 800.68750 State license	259	770.615625	770.61875		General Use	1219	800.6156250	800.61875		General Use
262 770.634375 Air-Ground 1222 800.6343750 Air-Ground 263 770.640625 770.64375 Interoperability 1223 800.6406250 800.64375 Interoperability 264 770.646875 Interoperability 1224 800.6468750 Interoperability 265 770.653125 770.65625 770.66250 State license 1225 800.6531250 800.65625 800.66250 State license 266 770.659375 State license 1226 800.6593750 State license 267 770.665625 770.66875 State license 1227 800.6656250 800.66875 State license 268 770.671875 State license 1228 800.6718750 State license 269 770.678125 770.68125 770.68750 State license 1229 800.6781250 800.68750 State license 270 770.690625 770.69375 State license 1231 800.6906250 800.69375 State license	260	770.621875			General Use	1220	800.6218750			General Use
263 770.640625 770.64375 Interoperability 1223 800.6406250 800.64375 Interoperability 264 770.646875 Interoperability 1224 800.6468750 Interoperability 265 770.653125 770.65625 770.66250 State license 1225 800.6531250 800.65625 800.66250 State license 266 770.659375 State license 1226 800.6593750 State license 267 770.665625 770.66875 State license 1227 800.6656250 800.66875 State license 268 770.671875 State license 1228 800.6718750 State license 269 770.678125 770.68125 770.68750 State license 1229 800.6781250 800.68750 State license 270 770.684375 State license 1230 800.69375 State license 271 770.690625 770.69375 State license 1231 800.6906250 800.69375 State license	261	770.628125	770.63125	770.63750	Air-Ground	1221	800.6281250	800.63125	800.63750	Air-Ground
264 770.646875 Interoperability 1224 800.6468750 Interoperability 265 770.653125 770.65625 770.66250 State license 1225 800.6531250 800.65625 800.66250 State license 266 770.659375 State license 1226 800.6593750 State license 267 770.665625 770.66875 State license 1227 800.6656250 800.66875 State license 268 770.671875 State license 1228 800.6718750 State license 269 770.678125 770.68125 770.68750 State license 1229 800.6781250 800.68750 State license 270 770.684375 State license 1230 800.693750 State license 271 770.690625 770.69375 State license 1231 800.6906250 800.69375 State license	262	770.634375			Air-Ground	1222	800.6343750			Air-Ground
265 770.653125 770.65625 770.66250 State license 1225 800.6531250 800.6525 800.66250 State license 266 770.659375 State license 1226 800.6593750 State license 267 770.665625 770.66875 State license 1227 800.6656250 800.66875 State license 268 770.671875 State license 1228 800.6718750 State license 269 770.678125 770.68750 State license 1229 800.6781250 800.68750 State license 270 770.684375 State license 1230 800.6843750 State license 271 770.690625 770.69375 State license 1231 800.6906250 800.69375 State license	263	770.640625	770.64375		Interoperability	1223	800.6406250	800.64375		Interoperability
266 770.659375 State license 1226 800.6593750 State license 267 770.665625 770.66875 State license 1227 800.6656250 800.66875 State license 268 770.671875 State license 1228 800.6718750 State license 269 770.678125 770.68125 770.68750 State license 1229 800.6781250 800.68125 800.68750 State license 270 770.684375 State license 1230 800.6943750 State license 271 770.690625 770.69375 State license 1231 800.6906250 800.69375 State license	264	770.646875			Interoperability	1224	800.6468750			Interoperability
267 770.665625 770.66875 State license 1227 800.6656250 800.66875 State license 268 770.671875 State license 1228 800.6718750 State license 269 770.678125 770.68125 770.68750 State license 1229 800.6781250 800.68125 800.68750 State license 270 770.684375 State license 1230 800.6843750 State license 271 770.690625 770.69375 State license 1231 800.6906250 800.69375 State license	265	770.653125	770.65625	770.66250	State license	1225	800.6531250	800.65625	800.66250	State license
268 770.671875 State license 1228 800.6718750 State license 269 770.678125 770.68125 770.68750 State license 1229 800.6781250 800.68125 800.68750 State license 270 770.684375 State license 1230 800.6843750 State license 271 770.690625 770.69375 State license 1231 800.6906250 800.69375 State license	266	770.659375			State license	1226	800.6593750			State license
269 770.678125 770.68125 770.68750 State license 1229 800.6781250 800.68125 800.68750 State license 270 770.684375 State license 1230 800.6843750 State license 271 770.690625 770.69375 State license 1231 800.6906250 800.69375 State license	267	770.665625	770.66875		State license	1227	800.6656250	800.66875		State license
270 770.684375 State license 1230 800.6843750 State license 271 770.690625 770.69375 State license 1231 800.6906250 800.69375 State license	268	770.671875			State license	1228	800.6718750			State license
271 770.690625 770.69375 State license 1231 800.6906250 800.69375 State license	269	770.678125	770.68125	770.68750	State license	1229	800.6781250	800.68125	800.68750	State license
	270	770.684375			State license	1230	800.6843750			State license
272 770.696875 State license 1232 800.6968750 State license	271	770.690625	770.69375		State license	1231	800.6906250	800.69375		State license
	272	770.696875			State license	1232	800.6968750			State license

273	770.703125	770.70625	770.71250	State license		1233	800.7031250	800.70625	800.71250	State license
274	770.709375			State license		1234	800.7093750			State license
275	770.715625	770.71875		State license		1235	800.7156250	800.71875		State license
276	770.721875			State license		1236	800.7218750			State license
277	770.728125	770.73125	770.73750	General Use – Floating Allotment		1237	800.7281250	800.73125	800.73750	General Use – Floating Allotment
278	770.734375			General Use – Floating Allotment		1238	800.7343750			General Use – Floating Allotment
279	770.740625	770.74375		I/O low speed data		1239	800.7406250	800.74375		I/O low speed data
280	770.746875			I/O low speed data	ı	1240	800.7468750			I/O low speed data
281	770.753125	770.75625	770.76250	General Use		1241	800.7531250	800.75625	800.76250	General Use
282	770.759375			General Use		1242	800.7593750			General Use
283	770.765625	770.76875		General Use		1243	800.7656250	800.76875		General Use
284	770.771875			General Use		1244	800.7718750			General Use
285	770.778125	770.78125	770.78750	General Use		1245	800.7781250	800.78125	800.78750	General Use
286	770.784375			General Use		1246	800.7843750			General Use
287	770.790625	770.79375		General Use		1247	800.7906250	800.79375		General Use
288	770.796875			General Use		1248	800.7968750			General Use
289	770.803125	770.80625	770.81250	General Use		1249	800.8031250	800.80625	800.81250	General Use
290	770.809375			General Use		1250	800.8093750			General Use
291	770.815625	770.81875		General Use		1251	800.8156250	800.81875		General Use
292	770.821875			General Use		1252	800.8218750			General Use
293	770.828125	770.83125	770.83750	General Use		1253	800.8281250	800.83125	800.83750	General Use
294	770.834375			General Use		1254	800.8343750			General Use
295	770.840625	770.84375		General Use		1255	800.8406250	800.84375		General Use
296	770.846875			General Use		1256	800.8468750			General Use
297	770.853125	770.85625	770.86250	General Use		1257	800.8531250	800.85625	800.86250	General Use
298	770.859375			General Use		1258	800.8593750			General Use
299	770.865625	770.86875		General Use		1259	800.8656250	800.86875		General Use
300	770.871875			General Use		1260	800.8718750			General Use
301	770.878125	770.88125	770.88750	General Use – Floating Allotment		1261	800.8781250	800.88125	800.88750	General Use – Floating Allotment
302	770.884375			General Use – Floating Allotment		1262	800.8843750			General Use – Floating Allotment
303	770.890625	770.89375		Interoperability		1263	800.8906250	800.89375		Interoperability

170 17		ı				1		1			
1266 170,91875 1 1 1266 1 1267 1 1 1267 1 1 1 1 1 1 1 1 1	304	770.896875			Interoperability		1264	800.8968750			Interoperability
1267 800.916225 770.91875 State licenses 1268 800.9218750 State licenses 1269 800.93125 800.93750 State licenses 1269 800.9343750 State licenses 1269 800.9343750 State licenses 1269 800.9343750 State licenses 1270.946875 State licenses 1271 800.946250 800.94375 State licenses 1272 800.9468750 State licenses 1273 800.95625 800.96525	305	770.903125	770.90625	770.91250	State license		1265	800.9031250	800.90625	800.91250	State license
1268 80.921875	306	770.909375			State license		1266	800.9093750			State license
1269 800.93125 800.93750 State license 1270 800.93125 800.93750 State license 1271 800.9343750 State license 1271 800.9343750 State license 1271 800.9343750 State license 1271 800.9406250 800.94375 State license 1272 800.9406250 800.94375 State license 1273 800.9406250 800.94375 State license 1273 800.9406250 800.96250 State license 1273 800.953125 800.95625 800.96250 State license 1274 800.953125 800.95625 800.96250 State license 1274 800.953125 800.95625 800.96250 State license 1276 800.9781250 800.96625 80	307	770.915625	770.91875		State license		1267	800.9156250	800.91875		State license
1270 1270	308	770.921875			State license		1268	800.9218750			State license
1271 800,940625 800,94375 State license 1271 800,946875 State license 1272 800,946875 State license 1273 800,946875 State license 1273 800,946875 State license 1273 800,946875 State license 1274 800,946875 State license 1274 800,953125 800,96505 800,96505 State license 1274 800,953125 800,96505 800,96505 State license 1274 800,953125 800,96505 800,96505 State license 1276 800,953125 800,96505 State license 1276 800,971875 State license 1276 800,96625 800,96875 State license 1276 800,971875 State license 1276 800,971875 State license 1276 800,971875 800,98125	309	770.928125	770.93125	770.93750	State license		1269	800.9281250	800.93125	800.93750	State license
1272 1272 1273 1274 1275 1275 1275 1276 1276 1277	310	770.934375			State license		1270	800.9343750			State license
1273 800.953125 800.96250 800.96250 State license 1274 800.9531250 800.96250 800.96250 State license 1274 800.953750 State license 1275 800.966250 800.96875 State license 1276 800.9718750 State license 1276 800.9718750 State license 1276 800.9718750 State license 1276 800.9718750 State license 1277 800.9718750 State license 1278 800.981750 State license 1279 800.981750 State license 1279 800.981750 State license	311	770.940625	770.94375		State license		1271	800.9406250	800.94375		State license
1274 800.9593750 State license 1274 800.9593750 State license 1275 800.965625 800.96875 State license 1276 800.9718750 800.98125	312	770.946875			State license		1272	800.9468750			State license
1275 1276 1277	313	770.953125	770.95625	770.96250	State license		1273	800.9531250	800.95625	800.96250	State license
1276 800.971875	314	770.959375			State license		1274	800.9593750			State license
1277 1278 1279	315	770.965625	770.96875		State license		1275	800.9656250	800.96875		State license
1277 1278 1278 1279	316	770.971875			State license		1276	800.9718750			State license
1276 1277 1278 1279	317	770.978125	770.98125	770.98750			1277	800.9781250	800.98125	800.98750	
1280 800.9968750	318	770.984375					1278	800.9843750			
321 771.003125 771.00625 771.01250 General Use 1281 801.0031250 801.01250 General Use 322 771.009375 General Use 1282 801.0093750 General Use 323 771.015625 771.01875 General Use 1283 801.0156250 801.01875 General Use 324 771.021875 General Use 1284 801.0218750 General Use 325 771.028125 771.03125 771.03750 General Use 1285 801.0281250 801.03125 801.03750 General Use 326 771.034375 General Use 1286 801.0406250 801.03125 801.03750 General Use 327 771.040625 771.04375 General Use 1287 801.0406250 801.04375 General Use 328 771.046875 General Use 1288 801.0468750 General Use 329 771.053125 771.06250 General Use 1289 801.0593750 General Use 330 771.071875 General Use 1291 801.0666250 801.06875 General Use	319	770.990625	770.99375		Interoperability		1279	800.9906250	800.99375		Interoperability
322 771.009375 General Use 1282 801.0093750 General Use 323 771.015625 771.01875 General Use 1283 801.0156250 801.01875 General Use 324 771.021875 General Use 1284 801.0218750 General Use 325 771.028125 771.03125 771.03750 General Use 1285 801.0281250 801.03125 801.03750 General Use 326 771.034375 General Use 1286 801.0343750 General Use General Use 328 771.040625 771.04375 General Use 1287 801.0406250 801.04375 General Use 329 771.053125 771.06525 771.06250 General Use 1289 801.0531250 801.06250 General Use 330 771.059375 General Use 1290 801.0531250 801.06250 General Use 331 771.065625 771.06875 General Use 1291 801.0656250 801.06875 General Use 332 771.071875 General Use 1292 801.0718750 General Use <tr< td=""><td>320</td><td>770.996875</td><td></td><td></td><td>Interoperability</td><td></td><td>1280</td><td>800.9968750</td><td></td><td></td><td>Interoperability</td></tr<>	320	770.996875			Interoperability		1280	800.9968750			Interoperability
323 771.015625 771.01875 General Use 1283 801.0156250 801.01875 General Use 324 771.021875 General Use 1284 801.0218750 General Use 325 771.028125 771.03750 General Use 1285 801.0281250 801.03125 801.03750 General Use 326 771.034375 General Use 1286 801.0343750 General Use 327 771.040625 771.04375 General Use 1287 801.0468750 General Use 328 771.053125 771.05625 771.06250 General Use 1288 801.0468750 General Use 330 771.059375 General Use 1290 801.0531250 801.06250 General Use 331 771.065625 771.06875 General Use 1291 801.056250 801.06875 General Use 332 771.071875 General Use 1292 801.0718750 General Use 333 771.078125 771.08750 General Use 1293 801.078	321	771.003125	771.00625	771.01250	General Use		1281	801.0031250	801.00625	801.01250	General Use
324 771.021875 General Use 1284 801.0218750 General Use 325 771.028125 771.03125 771.03750 General Use 1285 801.0281250 801.03125 801.03750 General Use 326 771.034375 General Use 1286 801.0343750 General Use 327 771.040625 771.04375 General Use 1287 801.0406250 801.04375 General Use 328 771.046875 General Use 1288 801.0468750 General Use 329 771.053125 771.05625 771.06250 General Use 1289 801.0531250 801.05250 General Use 330 771.059375 General Use 1290 801.0593750 General Use 331 771.071875 General Use 1291 801.0656250 801.06875 General Use 332 771.071875 General Use 1292 801.0718750 General Use 333 771.078125 771.08750 General Use 1293 801.0781250 801.08750 General Use	322	771.009375			General Use		1282	801.0093750			General Use
325 771.028125 771.03125 771.03750 General Use 1285 801.0281250 801.03125 801.03750 General Use 326 771.034375 General Use 1286 801.0343750 General Use 327 771.040625 771.04375 General Use 1287 801.0406250 801.04375 General Use 328 771.046875 General Use 1288 801.0468750 General Use 329 771.053125 771.05625 771.06250 General Use 1289 801.0531250 801.05625 801.06250 General Use 330 771.059375 General Use 1290 801.0593750 General Use 331 771.065625 771.06875 General Use 1291 801.0656250 801.06875 General Use 332 771.071875 General Use 1292 801.0718750 General Use 333 771.078125 771.08125 771.08750 General Use 1293 801.0781250 801.08750 General Use	323	771.015625	771.01875		General Use		1283	801.0156250	801.01875		General Use
326 771.034375 General Use 1286 801.0343750 General Use 327 771.040625 771.04375 General Use 1287 801.0406250 801.04375 General Use 328 771.046875 General Use 1288 801.0468750 General Use 329 771.053125 771.05625 771.06250 General Use 1289 801.0531250 801.05625 801.06250 General Use 330 771.059375 General Use 1290 801.0593750 General Use 331 771.065625 771.06875 General Use 1291 801.0656250 801.06875 General Use 332 771.071875 General Use 1292 801.0718750 General Use 333 771.078125 771.08125 771.08750 General Use 1293 801.0781250 801.08125 801.08750 General Use	324	771.021875			General Use		1284	801.0218750			General Use
327 771.040625 771.04375 General Use 1287 801.0406250 801.04375 General Use 328 771.046875 General Use 1288 801.0468750 General Use 329 771.053125 771.05625 771.06250 General Use 1289 801.0531250 801.05625 801.06250 General Use 330 771.059375 General Use 1290 801.0593750 General Use 331 771.065625 771.06875 General Use 1291 801.0656250 801.06875 General Use 332 771.071875 General Use 1292 801.0718750 General Use 333 771.078125 771.08125 771.08750 General Use 1293 801.0781250 801.08750 General Use	325	771.028125	771.03125	771.03750	General Use		1285	801.0281250	801.03125	801.03750	General Use
328 771.046875 General Use 1288 801.0468750 General Use 329 771.053125 771.05625 771.06250 General Use 1289 801.0531250 801.05625 801.06250 General Use 330 771.059375 General Use 1290 801.0593750 General Use 331 771.065625 771.06875 General Use 1291 801.0656250 801.06875 General Use 332 771.071875 General Use 1292 801.0718750 General Use 333 771.078125 771.08125 771.08750 General Use 333 771.078125 771.08750 General Use	326	771.034375			General Use		1286	801.0343750			General Use
329 771.053125 771.05625 771.06250 General Use 1289 801.0531250 801.05625 801.06250 General Use 330 771.059375 General Use 1290 801.0593750 General Use 331 771.065625 771.06875 General Use 1291 801.0656250 801.06875 General Use 332 771.071875 General Use 1292 801.0718750 General Use 333 771.078125 771.08125 771.08750 General Use 1293 801.0781250 801.08125 801.08750 General Use	327	771.040625	771.04375		General Use		1287	801.0406250	801.04375		General Use
330 771.059375 General Use 1290 801.0593750 General Use 331 771.065625 771.06875 General Use 1291 801.0656250 801.06875 General Use 332 771.071875 General Use 1292 801.0718750 General Use 333 771.078125 771.08125 771.08750 General Use 1293 801.0781250 801.08750 General Use	328	771.046875			General Use		1288	801.0468750			General Use
331 771.065625 771.06875 General Use 1291 801.0656250 801.06875 General Use 332 771.071875 General Use 1292 801.0718750 General Use 333 771.078125 771.08125 771.08750 General Use 1293 801.0781250 801.08125 801.08750 General Use	329	771.053125	771.05625	771.06250	General Use		1289	801.0531250	801.05625	801.06250	General Use
332 771.071875 General Use 1292 801.0718750 General Use 333 771.078125 771.08125 771.08750 General Use 1293 801.0781250 801.08125 801.08750 General Use	330	771.059375			General Use		1290	801.0593750			General Use
333 771.078125 771.08125 771.08750 General Use 1293 801.0781250 801.08125 801.08750 General Use	331	771.065625	771.06875		General Use		1291	801.0656250	801.06875		General Use
	332	771.071875			General Use		1292	801.0718750			General Use
334 771.084375 General Use 1294 801.0843750 General Use	333	771.078125	771.08125	771.08750	General Use		1293	801.0781250	801.08125	801.08750	General Use
	334	771.084375			General Use		1294	801.0843750			General Use

1296 801.090025 801.103175 Central Use 1296 801.090025 801.1025 Central Use 1297 801.103125 801.1025 801.11250 Central Use 1297 801.1031250 801.1025 801.11250 Central Use 1298 801.1031250 801.1025 801.11250 Central Use 1298 801.1031250 801.1025 801.11250 Central Use 1299 801.1136250 801.11250 Central Use 1299 801.1136250 801.11250 801.11270 Central Use 1299 801.1136250 801.11270 Central Use 1300 801.1218750 Central Use 1300 801.1406250 801.13175 Central Use 1300 801.1406250 801.13175 Central Use 1300 801.1468750 Central Use 1300 801.1468750 Central Use 1300 801.16850 801.16250 Rental Use 1300 801.16850 Rental Use 1300 80	005	774 000005	774 00075			1005	004 0000050	004 00075		
1297 801.103125 801.10625 801.1052	335	771.090625	771.09375		General Use	1295	801.0906250	801.09375		General Use
1298 801.109375 Ceneral Use 1298 801.1093750 Ceneral Use 1299 801.1156250 801.11875 Ceneral Use 1290 801.128750 Ceneral Use 1290 801.128750 Ceneral Use 1290 801.128750 Ceneral Use 1290 801.1343750 Ceneral Use 1290 801.14375 Ceneral Use 1290 801.143750 Ceneral Use	336	771.096875			General Use	1296	801.0968750			General Use
1299 801.1156250 801.11875 General Use 1300 801.128750 801.13750 General Use 1300 801.128750 801.13750 General Use 1302 801.136250 801.13750 General Use 1302 801.136250 801.13750 General Use 1302 801.136250 801.13750 General Use 1303 801.1406250 801.143750 General Use 1303 801.1406250 801.143750 General Use 1304 801.1583750 801.158250 801.16250 801.1	337	771.103125	771.10625	771.11250	General Use	1297	801.1031250	801.10625	801.11250	General Use
340 771.12875 General Use 1300 801.1218750 General Use 1301 801.1281250 801.13125 801.13750 General Use 1302 801.13125 801.13125 801.13750 General Use 1303 801.1281250 801.13125 801.13750 General Use 1303 801.1406250 801.14375 General Use 1303 801.1406250 801.14375 General Use 1304 801.1486750 General Use 1305 801.1591250 801.159250 801.162	338	771.109375			General Use	1298	801.1093750			General Use
341 771.128125 771.13125 771.13750 Ceneral Use 1301 801.1281250 801.13125 801.13750 Ceneral Use 1302 801.1343750 Ceneral Use 1303 801.1406250 801.14375 Ceneral Use 1304 801.1468750 801.14375 Ceneral Use 1304 801.1468750 801.14375 Ceneral Use 1304 801.1468750 801.15625 801.16250 General Use 1305 801.1531250 801.15625 801.16250 General Use 1306 801.1593750 Ceneral Use 1306 801.1593750 Ceneral Use 1307 801.15625 801.16250 801.16250 General Use 1307 801.15625 801.16250 General Use 1307 801.15625 801.16250 General Use 1308 801.178750 Ceneral Use 1309 801.1843750 Ceneral Use 1309 801.2843750 Ceneral Use 1309 801.2863750 Cener	339	771.115625	771.11875		General Use	1299	801.1156250	801.11875		General Use
342 771.134375 General Use 1302 801.1343750 General Use 1303 801.1406250 801.14375 General Use 1304 771.146875 General Use 1306 801.1406250 801.14375 General Use 1306 801.1406250 801.14375 General Use 1307 801.1468750 General Use 1308 801.1406250 801.16250 801.16250 General Use 1306 801.1593750 General Use 1307 801.1656250 801.16250 General Use 1307 801.1656250 801.16250 General Use 1308 801.1718750 General Use 1308 801.1718750 General Use 1308 801.1718750 General Use 1309 801.1781250 801.18750 General Use 1309 801.1843750 General Use 1309 801.1843750 General Use 1310 801.1843750 General Use 1311 801.1906250 801.19375 General Use 1312 801.1966750 General Use 1314 801.2002750 801.20025 801.21250 General Use 1314 801.2003750 General Use 1314 801.2003750 General Use 1314 801.2003750 General Use 1315 801.2165250 801.21875 General Use 1316 801.2218750 General Use 1317 801.2281250 801.23125 801.23750 General Use 1318 801.2343750 General Use 1318 801.2343750 General Use 1319 801.2468750 General Use 1320 801.2468750 General Use 1320 801.266250 801.26250 801.26250 General Use 1320 801.2666250 801.26250 801.26250 General Use 1320 801.2666250 801.26250 801.26250 General Use 1320 801.2666250 801.26250 General Use 1322 801.2666250 801.26250 General Use 1324 801.278750 Gener	340	771.121875			General Use	1300	801.1218750			General Use
343 771.140625 771.14375 General Use 1303 801.1406250 801.14375 General Use 1304 801.1468750 301.16250 General Use 1305 801.1531250 801.15625 801.16250 General Use 1306 801.1531250 801.15625 801.16250 General Use 1307 801.1666250 801.16875 General Use 1307 801.1666250 801.16875 General Use 1308 801.178750 General Use 1308 801.178750 General Use 1308 801.178750 General Use 1309 801.178750 General Use 1309 801.18125 801.18125 801.18750 General Use 1310 801.1843750 General Use 1311 801.1966250 801.19375 General Use 1312 801.1966750 General Use 1314 801.2093750 General Use 1314 801.2093750 General Use 1315 801.2156250 801.21250 General Use 1316 801.2218750 General Use 1317 801.2218750 General Use 1318 801.231250 801.23125 801.23125 801.23750 General Use 1318 801.231250 801.23125 801.23750 General Use 1319 801.2468750 General Use 1320 801.2468750 General Use 1320 801.2468750 General Use 1320 801.2468750 General Use 1320 801.25625 801.26250 801.26250 General Use 1320 801.256250 801.26250 601.26250 General Use 1320 801.256250 801.26655 801.26250 General Use 1320 801.256250 801.26655 801.26655 General Use 1320 801.256250 801.26655 801.26655 General Use 1320 801.256250 801.26655 801.26655 General Use 1320 801.276750 General Use	341	771.128125	771.13125	771.13750	General Use	1301	801.1281250	801.13125	801.13750	General Use
344 771.146875 General Use 1304 801.1468750 General Use 1305 801.1531250 801.15625 801.16250 General Use 1306 801.1531250 801.15625 801.16250 General Use 1307 801.1656250 801.16875 General Use 1308 801.1731750 General Use 1308 801.1731750 General Use 1308 801.178750 General Use 1308 801.178750 General Use 1309 801.1781250 801.18125 801.181750 General Use 1309 801.18125 801.18125 801.181750 General Use 1309 801.18125 801.181750 General Use 1309 801.18125 801.181750 General Use 1309 801.18125 801.181750 General Use 1310 801.1843750 General Use 1310 801.1843750 General Use 1311 801.1906250 801.19375 General Use 1312 801.19375 General Use 1312 801.19375 General Use 1313 801.2031250 801.20625 801.21250 General Use 1314 801.2033750 General Use 1315 801.2156250 801.21250 General Use 1316 801.2218750 General Use 1316 801.2218750 General Use 1317 801.2281250 801.23125 801.23125 General Use 1318 801.2343750 General Use 1319 801.2406250 801.24375 General Use 1319 801.2406250 801.24375 General Use 1319 801.2406250 801.24375 General Use 1320 801.256250 801.26250 General Use 132	342	771.134375			General Use	1302	801.1343750			General Use
345 771.153125 771.15625 771.16250 General Use 1305 801.1531250 801.15250 801.16250 General Use 1306 801.1533750 General Use 1306 801.1533750 General Use 1307 801.1656250 801.16875 General Use 1308 801.1738750 S01.16875 General Use 1308 801.1738750 S01.16875 General Use 1308 801.1738750 S01.16875 General Use 1308 801.1738750 S01.18125 801.18125 801.18750 General Use 1309 801.1781250 801.18125 801.18750 General Use 1309 801.1781250 801.18125 801.18750 General Use 1310 801.1843750 General Use 1311 801.1906250 801.19375 General Use 1311 801.1906250 801.19375 General Use 1312 801.1968750 General Use 1313 801.2031250 801.20325 801.21250 General Use 1314 801.2033750 General Use 1315 801.2218750 General Use 1316 801.2218750 General Use 1317 801.2281250 801.23125 801.23750 General Use 1317 801.2281250 801.23125 801.23750 General Use 1318 801.2343750 General Use 1319 801.2406250 801.24375 General Use 1319 801.2406250 801.24375 General Use 1320 801.2468750 General Use 1320 801.256250 801.26875 General Use 1322 801.253750 General Use 1322 801.256250 801.26875 General Use 1322 801.253750 General Use 1322 801.253750 General Use 1323 801.2666250 801.26875 General Use 1324 801.253750 General Use 1324 801.256250	343	771.140625	771.14375		General Use	1303	801.1406250	801.14375		General Use
346 771.159375 General Use 1306 801.1593750 General Use 1307 801.1656250 801.16875 General Use 1308 801.178750 General Use 1308 801.178750 General Use 1308 801.178750 General Use 1308 801.178750 General Use 1309 801.178750 General Use 1309 801.178750 General Use 1309 801.1781250 801.18750 General Use 1310 801.1843750 General Use 1310 801.1843750 General Use 1310 801.1843750 General Use 1311 801.1906250 801.19375 General Use 1312 801.1968750 General Use 1312 801.1968750 General Use 1313 801.2031250 801.20625 801.21250 General Use 1314 801.2093750 General Use 1314 801.2093750 General Use 1315 801.2156250 801.21875 General Use 1316 801.2218750 General Use 1317 801.2281250 801.23125 801.23750 General Use 1318 801.2281250 801.23125 801.23750 General Use 1318 801.2281250 801.23125 801.23750 General Use 1319 801.2281250 801.24375 General Use 1320 801.2468750 General Use 1320 801.2468750 General Use 1320 801.266250 801.26250 801.26250 General Use 1320 801.266250 801.266250 801.266250 General Use 1320 801.266250 801.266250 G	344	771.146875			General Use	1304	801.1468750			General Use
347 771.165625 771.16875 General Use 1307 801.1656250 801.16875 General Use 348 771.178175 General Use 1308 801.1718750 General Use 349 771.178125 771.18125 771.18750 General Use 1309 801.1781250 801.18750 General Use 350 771.184375 General Use 1310 801.1843750 General Use General Use 351 771.190625 771.19375 General Use 1311 801.1906250 801.19375 General Use 352 771.196875 General Use 1312 801.1968750 General Use 353 771.203125 771.21250 General Use 1313 801.20625 801.21250 General Use 354 771.21875 General Use 1314 801.2156250 801.21875 General Use 355 771.21875 General Use 1316 801.2218750 General Use 356 771.228125 771.23750 General Use 1318 801.2248	345	771.153125	771.15625	771.16250	General Use	1305	801.1531250	801.15625	801.16250	General Use
348 771.171875 General Use 1308 801.1718750 General Use 349 771.178125 771.18750 General Use 1309 801.1781250 801.18750 General Use 350 771.184375 General Use 1310 801.1843750 General Use 351 771.196875 General Use 1311 801.1906250 801.19375 General Use 352 771.296875 General Use 1312 801.1968750 General Use 353 771.203125 771.20625 771.21250 General Use 1313 801.2031250 801.21250 General Use 354 771.203125 771.21875 General Use 1314 801.2031250 801.21250 General Use 355 771.21875 General Use 1315 801.2156250 801.21875 General Use 356 771.221875 General Use 1316 801.2218750 General Use 357 771.234375 General Use 1318 801.2243750 General Use 359	346	771.159375			General Use	1306	801.1593750			General Use
349 771.178125 771.18125 771.18750 General Use 1309 801.1781250 801.18125 801.18750 General Use 1310 801.1843750 General Use 1310 801.1843750 General Use 1310 801.1843750 General Use 1311 801.1906250 801.19375 General Use 1312 801.1968750 General Use 1312 801.2031250 801.2031250 801.21250 General Use 1313 801.2031250 801.203250 801.21250 General Use 1314 801.2031250 801.203250 801.21250 General Use 1314 801.2031250 801.21875 General Use 1315 801.2156250 801.21875 General Use 1315 801.2156250 801.21875 General Use 1316 801.2218750 General Use 1317 801.2281250 801.23125 801.23750 General Use 1318 801.2343750 General Use 1318 801.2343750 General Use 1319 801.2406250 801.24375 General Use 1320 801.2468750 General Use 1320 801.2531250 801.25625 801.26250 General Use 1320 801.2531250 801.25625 801.26250 General Use 1320 801.2531250 801.25625 801.26250 General Use 1320 801.2531250 801.26675 General Use 1320 801.2531250 801.26675 General Use 1320 801.2666250 801.26875 General Use 1320 80	347	771.165625	771.16875		General Use	1307	801.1656250	801.16875		General Use
350 771.184375 General Use 1310 801.1843750 General Use 1311 801.1906250 801.19375 General Use 1312 801.1968750 General Use 1312 801.1968750 General Use 1313 801.20625 801.21250 General Use 1314 801.20625 801.21250 General Use 1315 801.20625 801.21250 General Use 1316 801.2156250 801.21875 General Use 1316 801.2218750 General Use 1317 801.2218750 General Use 1318 801.2343750 General Use 1319 801.2468750 General Use 1320 801.2468750 General Use 1320 801.2531250 801.26250 General Use 1320 801.2531250 801.26250 General Use 1321 801.2531250 801.26250 General Use 1322 801.253750 General Use 1323 801.256250 General Use 1324 801.2531250 General Use General Use 1324 801.2718750 General Use 1324 801.2718750	348	771.171875			General Use	1308	801.1718750			General Use
351 771.190625 771.19375 General Use 1311 801.1906250 801.19375 General Use 1312 801.1968750 General Use 1313 801.2031250 801.20625 801.21250 General Use 1314 801.2031250 801.20625 801.21250 General Use 1314 801.2031250 801.20625 801.21250 General Use 1314 801.2093750 General Use 1315 801.21875 General Use 1316 801.218750 General Use 1316 801.2218750 General Use 1316 801.2218750 General Use 1317 801.2281250 801.23125 801.23750 General Use 1318 801.2343750 General Use 1318 801.2343750 General Use 1319 801.2466250 801.24375 General Use 1319 801.2466250 801.24375 General Use 1320 801.2468750 General Use 1320 801.25625 801.26525 801.26525 General Use 1320 801.2531250 801.25625 801.26250 General Use 1320 801.2531250 801.266250 General Use 1320 801.2593750 General Use 1320 801.2593750 General Use 1320 801.25625 801.266250 General Use 1320 801.256250 General Use 1320 801.266250 Repeated	349	771.178125	771.18125	771.18750	General Use	1309	801.1781250	801.18125	801.18750	General Use
1312 801.1968750 General Use 1312 801.1968750 General Use 1313 801.2031250 801.20625 801.21250 General Use 1314 801.2093750 General Use 1314 801.2093750 General Use 1315 801.2156250 801.21875 General Use 1316 801.218750 General Use 1316 801.2218750 General Use 1317 801.2218750 General Use 1318 801.231250 801.23125 801.23750 General Use 1318 801.2343750 General Use 1318 801.2343750 General Use 1319 801.2406250 801.24375 General Use 1319 801.2406250 801.24375 General Use 1320 801.2468750 General Use 1320 801.2593750 General Use 1322 801.2593750 General Use 1322 801.2593750 General Use 1324 801.2593750 General Use 1324 801.2718750 General Use 13	350	771.184375			General Use	1310	801.1843750			General Use
353 771.203125 771.20625 771.21250 General Use 1313 801.2031250 801.20625 801.21250 General Use 1314 801.2093750 General Use 1314 801.2093750 General Use 1315 801.2156250 801.21875 General Use 1316 801.2218750 General Use 1316 801.2218750 General Use 1317 801.2218750 General Use 1318 801.23125 801.23750 General Use 1318 801.2343750 General Use 1318 801.2343750 General Use 1318 801.2343750 General Use 1319 801.2406250 801.24375 General Use 1320 801.2468750 General Use 1320 801.25625 801.26250 General Use 1322 801.2593750 General Use 1322 801.2593750 General Use 1323 801.256250 801.26875 General Use 1324 801.2718750 General Use 1324 801.2718750	351	771.190625	771.19375		General Use	1311	801.1906250	801.19375		General Use
1314 801.2093750 General Use 1315 801.21875 General Use 1315 801.21875 General Use 1316 801.221875 General Use 1316 801.2218750 General Use 1317 801.2218750 General Use 1318 801.23125 801.23750 General Use 1318 801.2343750 General Use 1318 801.2343750 General Use 1319 801.2406250 801.24375 General Use 1319 801.2406250 801.24375 General Use 1319 801.2406250 801.24375 General Use 1320 801.25625 801.26250 General Use 1321 801.2531250 801.25625 801.26250 General Use 1322 801.2593750 General Use 1322 801.25625 801.26875 General Use 1324 801.2718750 General Use	352	771.196875			General Use	1312	801.1968750			General Use
355 771.215625 771.21875 General Use 1315 801.2156250 801.21875 General Use 356 771.221875 General Use 1316 801.2218750 General Use 357 771.228125 771.23125 771.23750 General Use 1317 801.2218750 801.23125 801.23750 General Use 358 771.234375 General Use 1318 801.2343750 General Use 359 771.240625 771.24375 General Use 1319 801.2406250 801.24375 General Use 360 771.246875 General Use 1320 801.2468750 General Use 361 771.253125 771.25625 771.26250 General Use 1321 801.2531250 801.26250 General Use 362 771.259375 General Use 1322 801.2593750 General Use 363 771.265625 771.26875 General Use 1324 801.2718750 General Use 364 771.271875 General Use 1324 801.27	353	771.203125	771.20625	771.21250	General Use	1313	801.2031250	801.20625	801.21250	General Use
356 771.221875 General Use 1316 801.2218750 General Use 357 771.228125 771.23125 771.23750 General Use 1317 801.2281250 801.23125 801.23750 General Use 358 771.234375 General Use 1318 801.2343750 General Use 359 771.240625 771.24375 General Use 1319 801.2406250 801.24375 General Use 360 771.246875 General Use 1320 801.2468750 General Use 361 771.253125 771.26250 General Use 1321 801.2531250 801.26250 General Use 362 771.259375 General Use 1322 801.2593750 General Use 363 771.265625 771.26875 General Use 1323 801.2656250 801.26875 General Use 364 771.271875 General Use 1324 801.2718750 General Use	354	771.209375			General Use	1314	801.2093750			General Use
357 771.228125 771.23125 771.23750 General Use 1317 801.2281250 801.23125 801.23750 General Use 358 771.234375 General Use 1318 801.2343750 General Use 359 771.240625 771.24375 General Use 1319 801.2406250 801.24375 General Use 360 771.246875 General Use 1320 801.2468750 General Use 361 771.253125 771.25625 771.26250 General Use 1321 801.2531250 801.26250 General Use 362 771.259375 General Use 1322 801.2593750 General Use 363 771.265625 771.26875 General Use 1323 801.2656250 801.26875 General Use 364 771.271875 General Use 1324 801.2718750 General Use	355	771.215625	771.21875		General Use	1315	801.2156250	801.21875		General Use
358 771.234375 General Use 1318 801.2343750 General Use 359 771.240625 771.24375 General Use 1319 801.2406250 801.24375 General Use 360 771.246875 General Use 1320 801.2468750 General Use 361 771.253125 771.25625 771.26250 General Use 1321 801.2531250 801.25625 801.26250 General Use 362 771.259375 General Use 1322 801.2593750 General Use 363 771.265625 771.26875 General Use 1323 801.2656250 801.26875 General Use 364 771.271875 General Use 1324 801.2718750 General Use	356	771.221875			General Use	1316	801.2218750			General Use
359 771.240625 771.24375 General Use 1319 801.2406250 801.24375 General Use 360 771.246875 General Use 1320 801.2468750 General Use 361 771.253125 771.25625 771.26250 General Use 1321 801.2531250 801.25625 801.26250 General Use 362 771.259375 General Use 1322 801.2593750 General Use 363 771.265625 771.26875 General Use 1323 801.2656250 801.26875 General Use 364 771.271875 General Use 1324 801.2718750 General Use	357	771.228125	771.23125	771.23750	General Use	1317	801.2281250	801.23125	801.23750	General Use
360 771.246875 General Use 1320 801.2468750 General Use 361 771.253125 771.25625 771.26250 General Use 1321 801.2531250 801.25625 801.26250 General Use 362 771.259375 General Use 1322 801.2593750 General Use 363 771.265625 771.26875 General Use 1323 801.2656250 801.26875 General Use 364 771.271875 General Use 1324 801.2718750 General Use	358	771.234375			General Use	1318	801.2343750			General Use
361 771.253125 771.25625 771.26250 General Use 1321 801.2531250 801.25625 801.26250 General Use 362 771.259375 General Use 1322 801.2593750 General Use 363 771.265625 771.26875 General Use 1323 801.2656250 801.26875 General Use 364 771.271875 General Use 1324 801.2718750 General Use	359	771.240625	771.24375		General Use	1319	801.2406250	801.24375		General Use
362 771.259375 General Use 1322 801.2593750 General Use 363 771.265625 771.26875 General Use 1323 801.2656250 801.26875 General Use 364 771.271875 General Use 1324 801.2718750 General Use	360	771.246875			General Use	1320	801.2468750			General Use
363 771.265625 771.26875 General Use 1323 801.2656250 801.26875 General Use 364 771.271875 General Use 1324 801.2718750 General Use	361	771.253125	771.25625	771.26250	General Use	1321	801.2531250	801.25625	801.26250	General Use
364 771.271875 General Use 1324 801.2718750 General Use	362	771.259375			General Use	1322	801.2593750			General Use
	363	771.265625	771.26875		General Use	1323	801.2656250	801.26875		General Use
365 771.278125 771.28125 771.28750 General Use 1325 801.2781250 801.28125 801.28750 General Use	364	771.271875			General Use	1324	801.2718750			General Use
	365	771.278125	771.28125	771.28750	General Use	1325	801.2781250	801.28125	801.28750	General Use

1366 771 284375		ı	Ī				ı			
1328 801.2988750	366	771.284375			General Use	1326	801.2843750			General Use
1329 1329 1329 1329 1329 1329 1329 1329 1320 1320 13250	367	771.290625	771.29375		General Use	1327	801.2906250	801.29375		General Use
370 771.309375 General Use 1330 801.3093750 General Use 1331 801.3166250 801.31875 General Use 1332 801.3281250 801.31875 General Use 1333 801.3281250 801.33150 General Use 1333 801.3281250 801.33150 General Use 1333 801.3281250 801.33150 General Use 1334 801.3343750 General Use 1335 801.348750 General Use 1336 801.348750 General Use 1336 801.348750 S01.34550 General Use 1337 801.3531250 801.34550 801.36550 General Use 1338 801.3593750 General Use 1338 801.3593750 General Use 1338 801.3593750 General Use 1338 801.3593750 General Use 1339 801.365620 801.36550 801.36550 General Use 1339 801.365620 801.36550 801.36550 General Use 1339 801.365620 801.384750 General Use 1340 801.3718750 General Use 1340 801.3718750 General Use 1340 801.3718750 S01.38150 801.3	368	771.296875			General Use	1328	801.2968750			General Use
371 771.316625 771.31875 General Use 1331 801.3166250 801.31875 General Use 1332 801.3218750 S01.33125 801.33750 General Use 1333 801.3218750 \$01.33125 801.33750 General Use 1333 801.3218750 \$01.33125 801.33750 General Use 1333 801.3218750 \$01.33125 801.33750 General Use 1335 801.331250 801.33125 801.33750 General Use 1335 801.331250 801.33125 801.33750 General Use 1336 801.3466250 801.34375 General Use 1336 801.3466250 801.34375 General Use 1337 801.351250 801.3525 771.36257 771.36625 771.3675 General Use 1336 801.366250 801.36625 801.36250 General Use 1338 801.366250 801.36625 801.36250 General Use 1338 801.366250 801.36625 801.36250 General Use 1338 801.366250 801.36625 801.36250 General Use 1340 801.376750 General Use 1340 801.376750 General Use 1340 801.376750 General Use 1340 801.366250 801.36655 801.3675 General Use 1340 801.366250 801.36655 801.3675 General Use 1340 801.40625 801.40625 801.41250 General Use 1340 801.40625 801.46625 801.46625 801.46625 801.46625 801.46662 80	369	771.303125	771.30625	771.31250	General Use	1329	801.3031250	801.30625	801.31250	General Use
372 771.321875	370	771.309375			General Use	1330	801.3093750			General Use
373 771.328125 771.33125 771.33750 General Use 1333 801.3281250 801.33125 801.33750 General Use 1334 801.3343750 General Use 1335 801.3406250 801.3475 General Use 1336 801.3468750 General Use 1336 801.3468750 General Use 1336 801.3468750 General Use 1337 801.3531250 801.35625 801.36250 General Use 1338 801.3468750 General Use 1338 801.3593750 General Use 1340 801.3718750 General Use 1341 801.3718750 General Use 1341 801.3718750 General Use 1341 801.3718750 General Use 1342 801.3843750 General Use 1343 801.3906250 801.38750 General Use 1343 801.3906250 801.39375 General Use 1344 801.3968750 General Use 1345 801.4968750 General Use 1346 801.406250 801.41250 801.41250 General Use 1346 801.406250 801.41250 General Use 1346 801.406250 801.41250 801.41250 General Use 1346 801.406250 801.41	371	771.315625	771.31875		General Use	1331	801.3156250	801.31875		General Use
1334 771.34375	372	771.321875			General Use	1332	801.3218750			General Use
375 771.340625 771.34375 General Use 1335 801.3406250 801.34375 General Use 1336 801.3406250 801.34375 General Use 1336 801.3406250 801.34375 General Use 1337 801.3531250 801.35625 801.36250 General Use 1338 801.3531250 801.35625 801.36250 General Use 1338 801.3593750 General Use 1338 801.3593750 General Use 1338 801.3593750 General Use 1339 801.366250 801.36875 General Use 1340 801.3718750 General Use 1341 801.3781250 801.36250 801.36875 General Use 1341 801.3781250 801.381750 General Use 1341 801.3781250 801.381750 General Use 1342 801.381750 General Use 1343 801.3906250 801.39375 General Use 1344 801.3968750 General Use 1343 801.3906250 801.39375 General Use 1344 801.3968750 General Use 1345 801.4031250 801.40625 801.41250 General Use 1346 801.4031250 801.41250 General Use 1346 801.4031250 801.41250 General Use 1348 801.4218750 General Use 1348 801.4218750 General Use 1348 801.4218750 General Use 1348 801.4218750 General Use 1348 801.431750 General Use 1348 801.4218750 General Use 1349 801.4218750 General Use 1349 801.4218750 General Use 1349 801.4218750 General Use 1349 801.4218750 General Use 1350 801.431750 General Use 1350 801.4431750 General Use 1350 801.4431750 General Use 1351 801.4468750 General Use 1351 801.4468750 General Use 1351 801.456250 801.46250 801.46250 General Use 1352 801.468750 General Use 1353 801.4531250 801.468750 General Use 1354 801.4593750 General Use 1354 801.4593750 General Use 1355 801.468750 General Use 1355 80	373	771.328125	771.33125	771.33750	General Use	1333	801.3281250	801.33125	801.33750	General Use
1336 771.346875	374	771.334375			General Use	1334	801.3343750			General Use
1377 771.353125 771.35625 771.36250 General Use 1337 801.3531250 801.35625 801.36250 General Use 1338 801.3593750 General Use 1340 801.3718750 General Use 1340 801.3718750 General Use 1341 801.3781250 801.38125 801.38750 General Use 1341 801.3781250 801.38125 801.38750 General Use 1343 801.3906250 801.39375 General Use 1343 801.3906250 801.39375 General Use 1343 801.3906250 801.39375 General Use 1344 801.3968750 General Use 1345 801.4031250 801.40250 801.41250 General Use 1346 801.4093750 General Use 1346 801.4093750 General Use 1348 801.4218750 General Use 1349 801.4218750 General Use 1349 801.4218750 General Use 1350 801.43125 801.43125 801.43125 801.43125 801.43125 801.43125 801.43125 General Use 1350 801.43125 801.43125 801.43125 801.43125 General Use 1350 801.43125 801.43125 801.43125 General Use 1350 801.4468750 General Use 1350 801.46675 801.46250 General Use 1350 801.46675 801.46250 General Use 1350 801.46875 R01.46250 R01.	375	771.340625	771.34375		General Use	1335	801.3406250	801.34375		General Use
1338 801.3593750	376	771.346875			General Use	1336	801.3468750			General Use
1339 801.365625 801.36875 General Use 1340 801.371875 General Use 1341 801.371875 801.38750 General Use 1341 801.371875 801.38750 General Use 1342 801.38750 General Use 1343 801.3906250 801.38125 801.38750 General Use 1343 801.3906250 801.38125 801.38750 General Use 1343 801.3906250 801.39375 General Use 1344 801.3906250 801.39375 General Use 1344 801.3906250 801.39375 General Use 1345 801.4031250 801.41250 General Use 1345 801.4031250 801.41250 General Use 1346 801.4093750 General Use 1346 801.4093750 General Use 1346 801.41250 801.41250 General Use 1346 801.41250 801.41250 General Use 1348 801.4218750 General Use 1348 801.4218750 General Use 1348 801.4218750 General Use 1349 801.433750 General Use 1350 801.43650 801.43750 General Use 1350 801.43650 801.43650 General Use 1350 801.43650 801.46650 General Use 1350 801.43650 801.46650 General Use 1350 801.4531250 801.46650 General Use 1350 801.4581250 801.46650 Romanum Uniterial Use Romanum Uniterial	377	771.353125	771.35625	771.36250	General Use	1337	801.3531250	801.35625	801.36250	General Use
1340 801.3718750	378	771.359375			General Use	1338	801.3593750			General Use
381 771.378125 771.38125 771.38750 General Use 1341 801.3781250 801.38125 801.38750 General Use 1342 801.3843750 General Use 1343 801.3906250 801.39375 General Use 1343 801.3906250 801.39375 General Use 1344 801.3968750 General Use 1345 801.40625 801.40625 801.41250 General Use 1346 801.4093750 General Use 1346 801.4093750 General Use 1348 801.41875 General Use 1348 801.41875 General Use 1348 801.4218750 General Use 1348 801.4218750 General Use 1348 801.4218750 General Use 1349 801.4218750 General Use 1349 801.4218750 General Use 1350 801.43125 801.43750 General Use 1350 801.43125 801.43750 General Use 1351 801.4406250 801.44375 General Use 1351 801.4406250 801.44375 General Use 1352 801.4468750 General Use 1353 801.45625 801.46675 General Use 1354 801.45625 801.46675 General Use 1355 801.46675 801.46675 General Use 1355 801.46675 Roberts	379	771.365625	771.36875		General Use	1339	801.3656250	801.36875		General Use
1342 801.384375 General Use 1342 801.3843750 General Use 1343 801.3906250 801.39375 General Use 1344 801.3968750 General Use 1344 801.3968750 General Use 1345 801.4031250 801.40625 801.41250 General Use 1346 801.4093750 General Use 1346 801.4093750 General Use 1346 801.4093750 General Use 1347 801.4156250 801.41875 General Use 1348 801.4218750 General Use 1349 801.4218750 General Use 1350 801.43125 801.43750 General Use 1350 801.430750 General Use 1350 801.450750 General Use	380	771.371875			General Use	1340	801.3718750			General Use
1343 801.390625 801.39375 General Use 1343 801.3906250 801.39375 General Use 1344 801.3968750 General Use 1345 801.40625 801.40625 801.41250 General Use 1345 801.4031250 801.40625 801.41250 General Use 1346 801.4093750 General Use 1346 801.4093750 General Use 1347 801.4156250 801.41875 General Use 1348 801.4218750 General Use 1348 801.4218750 General Use 1348 801.4218750 General Use 1348 801.4218750 General Use 1349 801.4218750 General Use 1349 801.4281250 801.43125 801.43750 General Use 1350 801.4343750 General Use 1351 801.4406250 801.44375 General Use 1351 801.4406250 801.44375 General Use 1351 801.4406250 801.45625 801.46250 General Use 1353 801.4531250 801.45625 801.46250 General Use 1353 801.4531250 801.46875 General Use 1353 801.45331250 801.46875 General Use 1355 801.4656250 801.4	381	771.378125	771.38125	771.38750	General Use	1341	801.3781250	801.38125	801.38750	General Use
384 771.396875 General Use 1344 801.3968750 General Use 1345 801.4031250 801.40625 801.41250 General Use 1346 801.4093750 General Use 1346 801.4093750 General Use 1347 801.4156250 801.41875 General Use 1348 801.4218750 General Use 1348 801.4218750 General Use 1348 801.4218750 General Use 1349 801.4218750 General Use 1350 801.43375 General Use 1351 801.4406250 801.43375 General Use 1351 801.4406250 801.43375 General Use 1351 801.4406250 801.43375 General Use 1352 801.4406250 801.450250 801.450250 General Use 1353 801.4531250 801.450250 801.450250 General Use 1353 801.4531250 801.450250 801.468750 General Use 1354 801.450250 801.450250 801.468750 General Use 1355 801.4650250 801.468750 Gener	382	771.384375			General Use	1342	801.3843750			General Use
1345 801.4031250 801.41250 General Use 1346 801.4033750 General Use 1347 801.4156250 801.41875 General Use 1348 801.4218750 General Use 1348 801.4218750 General Use 1348 801.4218750 General Use 1349 801.4281250 801.43125 801.43750 General Use 1350 801.433750 General Use 1350 801.4343750 General Use 1351 801.4406250 801.44375 General Use 1351 801.4406250 801.44375 General Use 1353 801.4531250 801.45625 801.46250 General Use 1353 801.4531250 801.45625 801.46250 General Use 1353 801.4531250 801.45625 801.46250 General Use 1354 801.4593750 General Use 1355 801.466250 801.46875 General Use 1355 801.466250 801.46875 General Use 1355 801.466250 801.46875 General Use 1355 801.4666250 801.46875 General Use 1355 801.46662	383	771.390625	771.39375		General Use	1343	801.3906250	801.39375		General Use
1346 801.4093750 General Use 1346 801.4093750 General Use 1347 801.4156250 801.41875 General Use 1348 801.4218750 General Use 1348 801.4218750 General Use 1348 801.4218750 General Use 1349 801.4281250 801.43125 801.43750 General Use 1350 801.4343750 General Use 1350 801.4343750 General Use 1351 801.4406250 801.44375 General Use 1351 801.4406250 801.44375 General Use 1352 801.4468750 General Use 1353 801.4531250 801.45625 801.466550 General Use 1353 801.4593750 General Use 1354 801.4593750 General Use 1355 801.4665250 801.46875 General Use 1355 801.46656250 801.46875 General Use	384	771.396875			General Use	1344	801.3968750			General Use
1347 801.415625 801.41875 General Use 1348 801.4218750 General Use 1348 801.4218750 General Use 1348 801.4218750 General Use 1349 801.4218750 801.43125 801.43750 General Use 1350 801.43125 801.43750 General Use 1351 801.4406250 801.4375 General Use 1351 801.4406250 801.4375 General Use 1352 801.43750 General Use 1353 801.4531250 801.45625 801.46250 General Use 1353 801.4531250 801.45625 801.46250 General Use 1354 801.4593750 General Use 1355 801.46875 General Use 1355 801.46875 General Use 1355 801.46875 General Use 1356 801.46875 General	385	771.403125	771.40625	771.41250	General Use	1345	801.4031250	801.40625	801.41250	General Use
388 771.421875 General Use 1348 801.4218750 General Use 389 771.428125 771.43125 771.43750 General Use 1349 801.4281250 801.43125 801.43750 General Use 390 771.434375 General Use 1350 801.4343750 General Use 391 771.446875 General Use 1351 801.4406250 801.44375 General Use 392 771.446875 General Use 1352 801.4468750 General Use 393 771.453125 771.45625 771.46250 General Use 1353 801.4531250 801.46250 General Use 394 771.459375 General Use 1354 801.4593750 General Use 395 771.465625 771.46875 General Use 1355 801.4656250 801.46875 General Use	386	771.409375			General Use	1346	801.4093750			General Use
389 771.428125 771.43125 771.43750 General Use 1349 801.4281250 801.43125 801.43750 General Use 390 771.434375 General Use 1350 801.4343750 General Use 391 771.440625 771.44375 General Use 1351 801.4406250 801.44375 General Use 392 771.446875 General Use 1352 801.4468750 General Use 393 771.453125 771.45625 771.46250 General Use 1353 801.4531250 801.45625 801.46250 General Use 394 771.459375 General Use 1354 801.4593750 General Use 395 771.46875 General Use 1355 801.4656250 801.46875 General Use	387	771.415625	771.41875		General Use	1347	801.4156250	801.41875		General Use
390 771.434375 General Use 1350 801.4343750 General Use 391 771.440625 771.44375 General Use 1351 801.4406250 801.44375 General Use 392 771.446875 General Use 1352 801.4468750 General Use 393 771.453125 771.45625 771.46250 General Use 1353 801.4531250 801.45625 801.46250 General Use 394 771.459375 General Use 1354 801.4593750 General Use 395 771.465625 771.46875 General Use 1355 801.4656250 801.46875 General Use	388	771.421875			General Use	1348	801.4218750			General Use
391 771.440625 771.44375 General Use 1351 801.4406250 801.44375 General Use 392 771.446875 General Use 1352 801.4468750 General Use 393 771.453125 771.45625 771.46250 General Use 1353 801.4531250 801.45625 801.46250 General Use 394 771.459375 General Use 1354 801.4593750 General Use General Use 395 771.465625 771.46875 General Use 1355 801.4656250 801.46875 General Use	389	771.428125	771.43125	771.43750	General Use	1349	801.4281250	801.43125	801.43750	General Use
392 771.446875 General Use 1352 801.4468750 General Use 393 771.453125 771.45625 771.46250 General Use 1353 801.4531250 801.45625 801.46250 General Use 394 771.459375 General Use 1354 801.4593750 General Use 395 771.465625 771.46875 General Use 1355 801.4656250 801.46875 General Use	390	771.434375			General Use	1350	801.4343750			General Use
393 771.453125 771.45625 771.46250 General Use 1353 801.4531250 801.45625 801.46250 General Use 394 771.459375 General Use 1354 801.4593750 General Use 395 771.465625 771.46875 General Use 1355 801.4656250 801.46875 General Use	391	771.440625	771.44375		General Use	1351	801.4406250	801.44375		General Use
394 771.459375 General Use 1354 801.4593750 General Use 395 771.465625 771.46875 General Use 1355 801.4656250 801.46875 General Use	392	771.446875			General Use	1352	801.4468750			General Use
395 771.465625 771.46875 General Use 1355 801.4656250 801.46875 General Use	393	771.453125	771.45625	771.46250	General Use	1353	801.4531250	801.45625	801.46250	General Use
	394	771.459375			General Use	1354	801.4593750			General Use
396 771.471875 General Use 1356 801.4718750 General Use	395	771.465625	771.46875		General Use	1355	801.4656250	801.46875		General Use
	396	771.471875			General Use	1356	801.4718750			General Use

397	771.478125	771.48125	771.48750	General Use	1357	801.4781250	801.48125	801.48750	General Use
398	771.484375			General Use	1358	801.4843750			General Use
399	771.490625	771.49375		General Use	1359	801.4906250	801.49375		General Use
400	771.496875			General Use	1360	801.4968750			General Use
401	771.503125	771.50625	771.51250	General Use	1361	801.5031250	801.50625	801.51250	General Use
402	771.509375			General Use	1362	801.5093750			General Use
403	771.515625	771.51875		General Use	1363	801.5156250	801.51875		General Use
404	771.521875			General Use	1364	801.5218750			General Use
405	771.528125	771.53125	771.53750	General Use	1365	801.5281250	801.53125	801.53750	General Use
406	771.534375			General Use	1366	801.5343750			General Use
407	771.540625	771.54375		General Use	1367	801.5406250	801.54375		General Use
408	771.546875			General Use	1368	801.5468750			General Use
409	771.553125	771.55625	771.56250	General Use	1369	801.5531250	801.55625	801.56250	General Use
410	771.559375			General Use	1370	801.5593750			General Use
411	771.565625	771.56875		General Use	1371	801.5656250	801.56875		General Use
412	771.571875			General Use	1372	801.5718750			General Use
413	771.578125	771.58125	771.58750	General Use	1373	801.5781250	801.58125	801.58750	General Use
414	771.584375			General Use	1374	801.5843750			General Use
415	771.590625	771.59375		General Use	1375	801.5906250	801.59375		General Use
416	771.596875			General Use	1376	801.5968750			General Use
417	771.603125	771.60625	771.61250	General Use	1377	801.6031250	801.60625	801.61250	General Use
418	771.609375			General Use	1378	801.6093750			General Use
419	771.615625	771.61875		General Use	1379	801.6156250	801.61875		General Use
420	771.621875			General Use	1380	801.6218750			General Use
421	771.628125	771.63125	771.63750	General Use	1381	801.6281250	801.63125	801.63750	General Use
422	771.634375			General Use	1382	801.6343750			General Use
423	771.640625	771.64375		General Use	1383	801.6406250	801.64375		General Use
424	771.646875			General Use	1384	801.6468750			General Use
425	771.653125	771.65625	771.66250	General Use	1385	801.6531250	801.65625	801.66250	General Use
426	771.659375			General Use	1386	801.6593750			General Use
427	771.665625	771.66875		General Use	1387	801.6656250	801.66875		General Use

		I	Ī	ı		Ī		1	Τ	ı	
1390 801,6843750	428	771.671875			General Use		1388	801.6718750			General Use
A31	429	771.678125	771.68125	771.68750	General Use		1389	801.6781250	801.68125	801.68750	General Use
1392 801.696875 Ceneral Use 1393 801.70825 801.71250 General Use 1393 801.712650 801.71250 General Use 1393 801.712650 801.71250 General Use 1393 801.7218750 801.73125 801.73750 General Use 1393 801.7343750 General Use 1393 801.7343750 General Use 1393 801.7343750 801.73125 801.73750 General Use 1393 801.7343750 General Use 1400 801.748750 801.74375 General Use 1400 801.748750 801.74375 General Use 1401 801.7531250 801.75625 801.76250 General Use 1402 801.758750 General Use 1403 801.758750 801.76250 General Use 1404 801.7718750 General Use 1405 801.7843750 General Use 1406 801.7843750 General Use 1407 801.780575 General Use 1408 801.7843750 General Use 1408 801.7843750 General Use 1408 801.7843750 General Use 1408 801.7843750 General Use 1409 801.803750 General Use 1410 801.8038750 General Use 1410 8	430	771.684375			General Use		1390	801.6843750			General Use
1393 1393	431	771.690625	771.69375		General Use		1391	801.6906250	801.69375		General Use
1394 801.709375 General Use 1395 801.71875 General Use 1395 801.71875 General Use 1395 801.71875 General Use 1395 801.71875 General Use 1396 801.721875 801.73125	432	771.696875			General Use		1392	801.6968750			General Use
1395 1395	433	771.703125	771.70625	771.71250	General Use		1393	801.7031250	801.70625	801.71250	General Use
1396 801.721875	434	771.709375			General Use		1394	801.7093750			General Use
1397 801.728125 801.73125 801.73750 General Use	435	771.715625	771.71875		General Use		1395	801.7156250	801.71875		General Use
1398 801.734375 Ceneral Use 1398 801.7343750 Ceneral Use 1398 801.746750 Ceneral Use 1400 801.7468750 Ceneral Use 1400 801.7468750 Ceneral Use 1400 801.75625 801.75625 801.76250 Ceneral Use 1400 801.7531250 801.75625 801.76250 Ceneral Use 1400 801.7531250 801.76625 801.76250 Ceneral Use 1400 801.7531250 801.76675 Ceneral Use 1400 801.7531250 801.76675 Ceneral Use 1400 801.7718750 Ceneral Use 1400 801.78150 801.78150 801.78150 Ceneral Use 1400 801.7906250 801.79375 Ceneral Use 1400 801.8031750 Ceneral Use 1400 801.8031750 Ceneral Use 1400 801.8031750 Ceneral Use 1400 801.8031750 Ceneral Use 1410 801.8033750 Cener	436	771.721875			General Use		1396	801.7218750			General Use
1399 801,740625 801,74375 General Use 1400 801,746875 Solition Solition	437	771.728125	771.73125	771.73750	General Use		1397	801.7281250	801.73125	801.73750	General Use
1400 801.746875 General Use 1400 801.746875 S01.7625 S01.7625 General Use 1401 801.753125 801.7625 801.7625 General Use 1402 801.759375 General Use 1402 801.759375 General Use 1403 801.765625 801.7625 801.7625 General Use 1403 801.765625 801.76875 General Use 1403 801.765625 801.76875 General Use 1404 801.771875 General Use 1405 801.771875 General Use 1405 801.771875 S01.78125 801.7875 General Use 1405 801.771875 S01.78125 801.7875 General Use 1406 801.784375 General Use 1406 801.784375 General Use 1406 801.784375 General Use 1407 801.790625 801.7875 General Use 1408 801.796875 General Use 1408 801.796875 General Use 1408 801.796875 General Use 1408 801.803125 801.8025 801.8125 General Use 1408 801.803125 801.8025 801.8125 General Use 1408 801.803125 801.8025 801.8125 General Use 1410 801.803125 801.83125 801.83125 General Use 1414 801.8343750 General Use 1414 801.8343750 General Use 1415 801.8466750 General Use 1416 801.8466750 General Use 1416 801.8466750 S01.86250 S01.86250 General Use 1417 801.8531250 801.8552 801.86250 General Use 1417 801.8531250 801.85625 801.86250 General Use 1417 801.8531250 8	438	771.734375			General Use		1398	801.7343750			General Use
A41 771.753125 771.75625 771.76250 General Use A42 771.759375 General Use A43 771.756625 771.76875 General Use A44 771.771875 General Use A45 771.78125 771.78125 771.78750 General Use A46 771.778125 771.78125 771.78750 General Use A46 771.790625 771.79375 General Use A47 771.790625 771.80625 771.80625 771.81250 General Use A48 771.796875 General Use A48 771.803125 771.80625 771.81250 General Use A48 771.803125 771.81250 General Use A48 771.803125 771.81250 General Use A49 771.803125 771.80625 771.81250 General Use A49	439	771.740625	771.74375		General Use		1399	801.7406250	801.74375		General Use
1402 801.7593750 General Use 1403 801.7686250 801.76875 General Use 1404 801.7718750 General Use 1405 801.7718750 General Use 1405 801.7718750 General Use 1405 801.7718750 General Use 1406 801.7718750 General Use 1406 801.7718750 General Use 1407 801.7908250 801.78125 801.78750 General Use 1408 801.7781250 801.78125 801.78750 General Use 1406 801.7843750 General Use 1407 801.7908250 801.79375 General Use 1408 801.7908250 801.79375 General Use 1408 801.7908250 801.80625 801.81250 General Use 1408 801.8031250 801.80625 801.81250 General Use 1410 801.8093750 General Use 1410 801.8093750 General Use 1411 801.8156250 801.81875 General Use 1412 801.8218750 General Use 1413 801.8281250 801.83125 801.83750 General Use 1414 801.8343750 General Use 1415 801.8406250 801.84375 General Use 1416 801.8406250 801.85625 801.86250 General Use 1416 801.8406250 801.85625 801.86250 General Use 1416 801.8406250 801.86250 Reneral Use Rene	440	771.746875			General Use		1400	801.7468750			General Use
1403 801.765625 801.76875 General Use 1403 801.765625 801.76875 General Use 1404 801.7718750 General Use 1405 801.778125 801.78125 801.78750 General Use 1405 801.7781250 801.78125 801.78750 General Use 1406 801.7781250 801.78125 801.78750 General Use 1406 801.7843750 General Use 1407 801.7906250 801.79375 General Use 1408 801.7968750 General Use 1408 801.7968750 General Use 1408 801.8031250 801.80625 801.81250 General Use 1409 801.8031250 801.80625 801.81250 General Use 1410 801.803750 General Use 1411 801.8156250 801.81875 General Use 1412 801.8218750 General Use 1413 801.8281250 801.83750 General Use 1414 801.8343750 General Use 1415 801.8406250 801.80525 801.86250 General Use 1415 801.8406250 801.86250 General Use 1416 801.8468750 General Use 1416 801.8468750 General Use 1416 801.8531250 801.86250 General Use 1416 801.8468750 General Use 1416 801.8468750 General Use 1417 801.8531250 801.86250 801.86250 General Use 1416 801.8468750 General Use 1417 801.8531250 801.85625 801.86250 General Use 1	441	771.753125	771.75625	771.76250	General Use		1401	801.7531250	801.75625	801.76250	General Use
444 771.771875 General Use 1404 801.7718750 General Use 445 771.778125 771.78750 General Use 1405 801.7781250 801.78125 801.78750 General Use 446 771.784375 General Use 1406 801.7843750 General Use General Use 447 771.790625 771.79375 General Use 1407 801.7906250 801.79375 General Use 448 771.796875 General Use 1408 801.7906250 801.79375 General Use 449 771.803125 771.80625 771.81250 General Use 1409 801.8031250 801.80625 801.81250 General Use 450 771.809375 General Use 1410 801.8031250 801.80625 801.81250 General Use 451 771.821875 General Use 1411 801.8166250 801.81875 General Use 452 771.821875 General Use 1412 801.8281250 801.83125 801.83750 General Use	442	771.759375			General Use		1402	801.7593750			General Use
1405 801.778125 801.78125 801.78750 General Use	443	771.765625	771.76875		General Use		1403	801.7656250	801.76875		General Use
446 771.784375 General Use 1406 801.7843750 General Use 447 771.790625 771.79375 General Use 1407 801.7906250 801.79375 General Use 448 771.790875 General Use 1408 801.7968750 General Use 449 771.803125 771.80625 771.81250 General Use 1409 801.8031250 801.80625 801.81250 General Use 450 771.809375 General Use 1410 801.8093750 General Use 451 771.815625 771.81875 General Use 1411 801.8156250 801.81875 General Use 452 771.821875 General Use 1412 801.8218750 General Use 453 771.828125 771.833125 771.83750 General Use 1413 801.8281250 801.83125 801.83750 General Use 454 771.840625 771.84375 General Use 1414 801.8343750 General Use 455 771.846875 General Use 1416 801.8468750 General Use 456 771.853125	444	771.771875			General Use		1404	801.7718750			General Use
447 771.790625 771.79375 General Use 1407 801.7906250 801.79375 General Use 448 771.796875 General Use 1408 801.7968750 General Use 449 771.803125 771.80625 771.81250 General Use 1409 801.8031250 801.80625 801.81250 General Use 450 771.809375 General Use 1410 801.8093750 General Use General Use 451 771.815625 771.81875 General Use 1411 801.8156250 801.81875 General Use 452 771.821875 General Use 1412 801.8218750 General Use 453 771.828125 771.83125 771.83750 General Use 454 771.834375 General Use 1414 801.8343750 General Use 455 771.840625 771.84375 General Use 1415 801.8406250 801.84375 General Use 456 771.846875 General Use 1416 801.8531250 801.86250 General Use 457 771.853125 771.86625 771.86250	445	771.778125	771.78125	771.78750	General Use		1405	801.7781250	801.78125	801.78750	General Use
448 771.796875 General Use 1408 801.7968750 General Use 449 771.803125 771.80625 771.81250 General Use 1409 801.8031250 801.80625 801.81250 General Use 450 771.809375 General Use 1410 801.8093750 General Use 451 771.815625 771.81875 General Use 1411 801.8156250 801.81875 General Use 452 771.821875 General Use 1412 801.8218750 General Use General Use 453 771.834375 General Use 1413 801.8281250 801.83125 801.83750 General Use 454 771.834375 General Use 1414 801.8343750 General Use 455 771.846875 General Use 1416 801.8468750 General Use 456 771.853125 771.85625 771.86250 General Use 1417 801.8531250 801.86250 801.86250 General Use	446	771.784375			General Use		1406	801.7843750			General Use
449 771.803125 771.80625 771.81250 General Use 1409 801.8031250 801.80625 801.81250 General Use 450 771.809375 General Use 1410 801.8093750 General Use 451 771.815625 771.81875 General Use 1411 801.8156250 801.81875 General Use 452 771.821875 General Use 1412 801.8218750 General Use General Use 453 771.828125 771.83125 771.83750 General Use 1413 801.8281250 801.83125 801.83750 General Use 454 771.840625 771.84375 General Use 1414 801.8343750 General Use 455 771.846875 General Use 1415 801.8406250 801.84375 General Use 456 771.846875 General Use 1416 801.8468750 General Use 457 771.853125 771.86250 General Use 1417 801.8531250 801.85625 801.86250 General Use	447	771.790625	771.79375		General Use		1407	801.7906250	801.79375		General Use
450 771.809375 General Use 1410 801.8093750 General Use 451 771.815625 771.81875 General Use 1411 801.81875 General Use 452 771.821875 General Use 1412 801.8218750 General Use 453 771.828125 771.83125 771.83750 General Use 1413 801.8281250 801.83125 801.83750 General Use 454 771.834375 General Use 1414 801.8343750 General Use 455 771.840625 771.84375 General Use 1415 801.8406250 801.84375 General Use 456 771.846875 General Use 1416 801.8468750 General Use 457 771.853125 771.86250 General Use 1417 801.8531250 801.86250 General Use	448	771.796875			General Use		1408	801.7968750			General Use
451 771.815625 771.81875 General Use 1411 801.8156250 801.81875 General Use 452 771.821875 General Use 1412 801.8218750 General Use 453 771.828125 771.83125 771.83750 General Use 1413 801.8281250 801.83125 801.83750 General Use 454 771.840625 771.84375 General Use 1414 801.8343750 General Use 455 771.840625 771.84375 General Use 1415 801.8406250 801.84375 General Use 456 771.846875 General Use 1416 801.8468750 General Use 457 771.853125 771.86250 General Use 1417 801.8531250 801.85625 801.86250 General Use	449	771.803125	771.80625	771.81250	General Use		1409	801.8031250	801.80625	801.81250	General Use
452 771.821875 General Use 1412 801.8218750 General Use 453 771.828125 771.83125 771.83750 General Use 1413 801.8281250 801.83125 801.83750 General Use 454 771.834375 General Use 1414 801.8343750 General Use 455 771.840625 771.84375 General Use 1415 801.8406250 801.84375 General Use 456 771.846875 General Use 1416 801.8468750 General Use General Use 457 771.853125 771.85625 771.86250 General Use 1417 801.8531250 801.85625 801.86250 General Use	450	771.809375			General Use		1410	801.8093750			General Use
453 771.828125 771.83125 771.83750 General Use 1413 801.8281250 801.83125 801.83750 General Use 454 771.834375 General Use 1414 801.8343750 General Use General Use 455 771.840625 771.84375 General Use 1415 801.8406250 801.84375 General Use 456 771.846875 General Use 1416 801.8468750 General Use General Use 457 771.853125 771.85625 771.86250 General Use 1417 801.8531250 801.85625 801.86250 General Use	451	771.815625	771.81875		General Use		1411	801.8156250	801.81875		General Use
454 771.834375 General Use 1414 801.8343750 General Use 455 771.840625 771.84375 General Use 1415 801.8406250 801.84375 General Use 456 771.846875 General Use 1416 801.8468750 General Use 457 771.853125 771.85625 771.86250 General Use 1417 801.8531250 801.85625 801.86250 General Use	452	771.821875			General Use		1412	801.8218750			General Use
455 771.840625 771.84375 General Use 1415 801.8406250 801.84375 General Use 456 771.846875 General Use 1416 801.8468750 General Use 457 771.853125 771.85625 771.86250 General Use 1417 801.8531250 801.85625 801.86250 General Use	453	771.828125	771.83125	771.83750	General Use		1413	801.8281250	801.83125	801.83750	General Use
456 771.846875 General Use 1416 801.8468750 General Use 457 771.853125 771.85625 771.86250 General Use 1417 801.8531250 801.85625 801.86250 General Use	454	771.834375			General Use		1414	801.8343750			General Use
457 771.853125 771.85625 771.86250 General Use 1417 801.8531250 801.85625 801.86250 General Use	455	771.840625	771.84375		General Use		1415	801.8406250	801.84375		General Use
	456	771.846875			General Use		1416	801.8468750			General Use
458 771.859375 General Use 1418 801.8593750 General Use	457	771.853125	771.85625	771.86250	General Use		1417	801.8531250	801.85625	801.86250	General Use
	458	771.859375			General Use		1418	801.8593750			General Use

		T							
459	771.865625	771.86875		General Use	1419	801.8656250	801.86875		General Use
460	771.871875			General Use	1420	801.8718750			General Use
461	771.878125	771.88125	771.88750	General Use	1421	801.8781250	801.88125	801.88750	General Use
462	771.884375			General Use	1422	801.8843750			General Use
463	771.890625	771.89375		General Use	1423	801.8906250	801.89375		General Use
464	771.896875			General Use	1424	801.8968750			General Use
465	771.903125	771.90625	771.91250	General Use	1425	801.9031250	801.90625	801.91250	General Use
466	771.909375			General Use	1426	801.9093750			General Use
467	771.915625	771.91875		General Use	1427	801.9156250	801.91875		General Use
468	771.921875			General Use	1428	801.9218750			General Use
469	771.928125	771.93125	771.93750	General Use	1429	801.9281250	801.93125	801.93750	General Use
470	771.934375			General Use	1430	801.9343750			General Use
471	771.940625	771.94375		General Use	1431	801.9406250	801.94375		General Use
472	771.946875			General Use	1432	801.9468750			General Use
473	771.953125	771.95625	771.96250	General Use	1433	801.9531250	801.95625	801.96250	General Use
474	771.959375			General Use	1434	801.9593750			General Use
475	771.965625	771.96875		General Use	1435	801.9656250	801.96875		General Use
476	771.971875			General Use	1436	801.9718750			General Use
477	771.978125	771.98125	771.98750	General Use	1437	801.9781250	801.98125	801.98750	General Use
478	771.984375			General Use	1438	801.9843750			General Use
479	771.990625	771.99375		General Use	1439	801.9906250	801.99375		General Use
480	771.996875			General Use	1440	801.9968750			General Use
481	772.003125	772.00625	772.01250	General Use	1441	802.0031250	802.00625	802.01250	General Use
482	772.009375			General Use	1442	802.0093750			General Use
483	772.015625	772.01875		General Use	1443	802.0156250	802.01875		General Use
484	772.021875			General Use	1444	802.0218750			General Use
485	772.028125	772.03125	772.03750	General Use	1445	802.0281250	802.03125	802.03750	General Use
486	772.034375			General Use	1446	802.0343750			General Use
487	772.040625	772.04375		General Use	1447	802.0406250	802.04375		General Use
488	772.046875			General Use	1448	802.0468750			General Use
489	772.053125	772.05625	772.06250	General Use	1449	802.0531250	802.05625	802.06250	General Use

490 772.06975 General Use 1450 802.069375 General Use 1451 802.065625 802.06875 General Use 1452 802.071875 T72.071875 T72.08125 T72.08750 General Use 1453 802.0718750 General Use 1453 802.078126 802.08175 Record Use 1454 802.0843750 General Use 1455 802.09625 802.08175 Record Use 1455 802.09625 802.08175 Record Use 1455 802.09625 Record Use 1456 802.096875 Record Use 1457 802.096875 Record Use 1457 802.103125 802.10325 802.11250 Record Use 1457 802.103125 802.10325 802.11250 Record Use 1457 802.103125 802.10325 802.11250 Record Use 1459 802.103125 802.10325 802.11250 Record Use 1459 802.10325 802.10325 802.11250 Record Use 1459 802.10325 802.10325 802.11250 Record Use 1459 802.113525 802.10325 802.11250 Record Use 1459 802.113525 802.10325 802.11250 Record Use 1459 802.113525 802.10325 802.11250 Record Use 1460 802.113525 802.10325 802.11350 Record Use 1460 802.113575 Record Use 1460 80		T				1	1	T	T	Т	
Age	490	772.059375			General Use		1450	802.0593750			General Use
1453 802.078125 772.08125 772.08750 General Use 1454 802.0843750 General Use 1454 802.0843750 General Use 1455 802.09375 General Use 1456 802.09375 General Use 1456 802.09375 General Use 1457 802.1031250 802.10525 802.11250 General Use 1458 802.103750 General Use 1459 802.113750 General Use 1459 802.13475 General Use 1459 802.134750 General Use 1469 802.234750 General Use 1469 802.234750 General Use 1470 802.236750 General Use 1470 802.236750 General	491	772.065625	772.06875		General Use		1451	802.0656250	802.06875		General Use
1454 802.084375 General Use 1454 802.0843750 General Use 1455 802.0906250 802.09375 General Use 1456 802.0906250 802.09375 General Use 1456 802.0906250 802.09375 General Use 1457 802.1031250 802.10625 802.11250 General Use 1457 802.1031250 802.10625 802.11250 General Use 1458 802.1033750 General Use 1458 802.1033750 General Use 1459 802.1156250 802.11250 General Use 1459 802.1156250 802.11875 General Use 1459 802.1156250 802.11875 General Use 1460 802.1218750 General Use 1461 802.1281250 802.13125 802.13750 General Use 1462 802.134375 General Use 1462 802.134375 General Use 1463 802.1406250 802.14375 General Use 1464 802.1466250 802.14375 General Use 1464 802.1466250 802.14375 General Use 1465 802.1533750 General Use 1466 802.1593750 General Use 1466 802.1593750 General Use 1466 802.1593750 General Use 1466 802.1593750 General Use 1467 802.166250 802.16250 General Use 1467 802.166250 802.16875 General Use 1467 802.166250 802.16875 General Use 1467 802.166250 802.16875 General Use 1467 802.166250 802.16750 General Use 1470 802.166250 802.16750 General Use 1470 802.166250 802.16750 General Use 1471 802.2993750 General Use 1471 802.2993750 General Use 1471 802.2993750 General Use 1471 802.2993750 General Use 1472 802.2993750 General Use 1473 802.293750 General Use 1474 802.2993750 General Use 1476 802.293750 General Use 1476 802.2343750 General Use 1476 802.2406250 802.24375 General Use 147	492	772.071875			General Use		1452	802.0718750			General Use
A95 T72.090625 T72.09375 General Use 1455 802.0906250 802.09375 General Use 496 T72.096875 T72.10625 T72.11250 General Use 1457 802.103125 802.10625 802.11250 General Use 497 T72.103125 T72.10825 T72.11250 General Use 1458 802.0968750 General Use 498 T72.09375 General Use 1458 802.1093750 General Use 499 T72.11875 General Use 1459 802.112625 802.11875 General Use 500 T72.128125 T72.13125 T72.13750 General Use 1460 802.1281250 802.13125 802.13750 General Use 502 T72.134375 General Use 1461 802.1281250 802.13125 802.13750 General Use 503 T72.140626 T72.14375 General Use 1462 802.1343750 General Use 504 T72.153125 T72.13125 T72.13125 General Use 1463 802.1406250 802.14375 General Use 506 T72.153125 T72.156525 T72.16250 General Use 1468 802.1531250 802.16250 General Use 506 T72.159375 General Use 1466 802.1531250 802.16250 General Use 508 T72.178125 T72.184375 General Use 1468 802.1781250 802.184375 General Use 509 T72.178125 T72.1825 T72.18250 General Use 1468 802.1781250 802.184375 General Use 509 T72.178125 T72.1825 T72.18750 General Use 1469 802.1781250 802.18125 802.18750 General Use 510 T72.184375 General Use 510 T72.184375 General Use 511 T72.190625 T72.215025 T72.21250 General Use 514 T72.203375 General Use 514 T72.203375 General Use 515 T72.216625 T72.21875 General Use 516 T72.21875 General Use 516 T72.22875 T72.23750 General Use 517 T72.23875 General Use 517 T72.23875 General Use 518 T72.234375 General Use 514	493	772.078125	772.08125	772.08750	General Use		1453	802.0781250	802.08125	802.08750	General Use
A96 772.096875 General Use 1456 802.0968750 General Use 1457 802.1031250 802.11250 General Use 1457 802.1031250 802.10625 802.11250 General Use 1458 802.1031250 802.10625 802.11250 General Use 1458 802.1031250 802.11250 General Use 1459 802.1156250 802.11875 General Use 1459 802.1156250 802.11875 General Use 1459 802.118750 General Use 1460 802.1218750 General Use 1460 802.1218750 General Use 1460 802.1218750 General Use 1461 802.1281250 802.13125 802.13750 General Use 1462 802.1343750 General Use 1462 802.1343750 General Use 1463 802.1406250 802.13125 802.13750 General Use 1463 802.1406250 802.14375 General Use 1464 802.1468750 General Use 1465 802.1531250 802.153125 802.153125 772.153125 772.153125 772.165625 772.165625 772.165625 772.165625 772.165625 772.165625 772.165625 772.165625 772.165625 772.165625 772.165625 772.165625 772.165625 772.165625 772.16750 General Use 1468 802.1781750 General Use 1468 802.1781750 General Use 1468 802.1781750 General Use 1468 802.1781750 General Use 1469 802.166625 802.16750 General Use 1470 802.1843750 General Use 1470 802.1843750 General Use 1472 802.1965750 General Use 1472 802.1965750 General Use 1472 802.2033750 General Use 1474 802.2033750 General Use 1474 802.2033750 General Use 1474 802.2033750 General Use 1474 802.2033750 General Use 1475 802.2166250 802.21875 General Use 1476 802.218750 General Use 1476 802.243750 General Use 1476 802.243750 General Use 1476 802.243750 General Use 1476 802.243750 Gene	494	772.084375			General Use		1454	802.0843750			General Use
497 772.103125 772.10625 772.11250 General Use 1457 802.1031250 802.10625 802.11250 General Use 1458 802.1093750 General Use 1458 802.1093750 General Use 1458 802.1093750 General Use 1459 802.1166250 802.11875 General Use 1460 802.1218750 General Use 1460 802.1218750 General Use 1460 802.1218750 General Use 1461 802.1281250 802.13125 802.13750 General Use 1462 802.1343750 General Use 1462 802.1343750 General Use 1463 802.1408250 802.14375 General Use 1464 802.1468750 General Use 1465 802.1531250 802.16250 General Use 1466 802.1531250 802.16250 General Use 1467 802.1666250 802.16250 General Use 1467 802.1666250 802.16875 General Use 1468 802.1781250 802.18125 802.18750 General Use 1467 802.1666250 802.16875 General Use 1468 802.1781250 802.18125 802.18750 General Use 1467 802.1666250 802.16875 General Use 1468 802.1781250 802.18125 802.18750 General Use 1468 802.1781250 802.18125 802.18750 General Use 1469 802.1781250 802.18125 802.18750 General Use 1469 802.1843750 General Use 1469 802.1843750 General Use 1470 802.1963750 General Use 1470 802.2993750 General Use 1470 802.2993750 General Use 1470 802.2993750 General Use 1470 802.2993750 General Use 1470 802.2218750 General Use 1470 802.2406250 802.23750 General Use 1470 802.2406250 802.23750	495	772.090625	772.09375		General Use		1455	802.0906250	802.09375		General Use
Age	496	772.096875			General Use		1456	802.0968750			General Use
1459 802.115625 802.11875 General Use 1460 802.121875 General Use 1460 802.121875 802.13125 802.13750 General Use 1461 802.1281250 802.13125 802.13750 General Use 1462 802.134375 General Use 1462 802.134375 General Use 1463 802.148750 General Use 1464 802.146875 General Use 1465 802.153125 802.1375 General Use 1465 802.1531250 802.16250 General Use 1465 802.1531250 802.16250 General Use 1466 802.1531250 802.16250 General Use 1466 802.1531250 802.16250 General Use 1466 802.1531250 802.16250 General Use 1467 802.1665250 802.16250 General Use 1468 802.178750 General Use 1469 802.178750 General Use 1469 802.178750 General Use 1469 802.181250 802.18125 802.18750 General Use 1469 802.178750 General Use 1470 802.1843750 General Use 1470 802.2843750 General Use 1470 802.281250 802.21250 General Use 1470 802.281250 802.23750 General Use 1470 802.281250	497	772.103125	772.10625	772.11250	General Use		1457	802.1031250	802.10625	802.11250	General Use
T72.121875 General Use 1460 802.1218750 General Use 1461 802.1218750 S02.13750 General Use 1462 802.13125 802.13125 802.13750 General Use 1462 802.1343750 General Use 1462 802.1343750 General Use 1463 802.1406250 802.14375 General Use 1464 802.1406250 802.14375 General Use 1465 802.153125 772.153125 772.156525 772.165625 772.165625 772.165625 772.165625 772.165625 772.16875 General Use 1466 802.1593750 General Use 1467 802.1656250 802.16875 General Use 1468 802.1781250 802.18125	498	772.109375			General Use		1458	802.1093750			General Use
501 772.128125 772.13125 772.13750 General Use 1461 802.1281250 802.13125 802.13750 General Use 502 772.134375 General Use 1462 802.1343750 General Use 503 772.140625 772.14375 General Use 1463 802.1406250 802.14375 General Use 504 772.146875 General Use 1463 802.1468750 General Use 505 772.153125 772.15625 772.16250 General Use 1466 802.1531250 802.16250 General Use 506 772.159375 General Use 1466 802.1593750 General Use 508 772.178125 772.1875 General Use 1468 802.178750 General Use 509 772.178125 772.18750 General Use 1468 802.1781250 802.18750 General Use 511 772.19655 772.19375 General Use 1470 802.1843750 General Use 512 772.196675 772.29375 Genera	499	772.115625	772.11875		General Use		1459	802.1156250	802.11875		General Use
502 772.134375 General Use 1462 802.1343750 General Use 503 772.140625 772.14375 General Use 1463 802.1406250 802.14375 General Use 504 772.146875 General Use 1463 802.1468750 General Use 505 772.153125 772.15625 772.16250 General Use 1465 802.1531250 802.15625 802.16250 General Use 506 772.159375 General Use 1466 802.1593750 General Use 507 772.165625 772.16875 General Use 1467 802.1656250 802.16875 General Use 508 772.178125 772.18125 772.18750 General Use 1468 802.1781250 802.188750 General Use 510 772.184375 General Use 1468 802.1843750 General Use 1470 802.1843750 General Use 511 772.196675 General Use 1471 802.1966750 General Use General Use 513 77	500	772.121875			General Use		1460	802.1218750			General Use
503 772.140625 772.14375 General Use 1463 802.1406250 802.14375 General Use 504 772.146875 General Use 1464 802.1468750 General Use 505 772.153125 772.15625 772.16525 772.16502 General Use 1466 802.1531250 802.16250 General Use 506 772.159375 General Use 1466 802.1593750 General Use 507 772.165625 772.16875 General Use 1467 802.1656250 802.16875 General Use 508 772.17875 General Use 1468 802.1718750 General Use 509 772.178125 772.18125 772.18125 772.18125 772.18125 772.18125 General Use 510 772.19625 772.19375 General Use 1470 802.1943750 General Use 511 772.196875 General Use 1471 802.1968750 General Use 513 772.29875 General Use 1473 802.2031250 802.21	501	772.128125	772.13125	772.13750	General Use		1461	802.1281250	802.13125	802.13750	General Use
504 772.146875 General Use 1464 802.1468750 General Use 505 772.153125 772.15625 772.16250 General Use 1465 802.1531250 802.15252 802.16250 General Use 506 772.159375 General Use 1466 802.1593750 General Use 507 772.165625 772.16875 General Use 1467 802.1656250 802.16875 General Use 508 772.171875 General Use 1468 802.1718750 General Use 509 772.178125 772.18125 772.18750 General Use 1468 802.1781250 802.18125 802.18750 General Use 510 772.184375 General Use 1470 802.1843750 General Use 1470 802.1843750 General Use 511 772.196875 General Use 1471 802.196250 802.19375 General Use 513 772.203125 772.21520 General Use 1473 802.2031250 802.20525 802.21250 General Use	502	772.134375			General Use		1462	802.1343750			General Use
505 772.153125 772.15625 772.16250 General Use 1465 802.1531250 802.16250 General Use 506 772.159375 General Use 1466 802.1593750 General Use 507 772.165625 772.16875 General Use 1467 802.1656250 802.16875 General Use 508 772.171875 General Use 1468 802.1718750 General Use 509 772.178125 772.18125 772.18750 General Use 1469 802.1781250 802.18750 General Use 510 772.194375 General Use 1470 802.1843750 General Use General Use 511 772.196875 General Use 1471 802.19375 General Use 512 772.196875 General Use 1473 802.2031250 802.21250 General Use 513 772.203125 772.21250 General Use 1473 802.2031250 802.20625 802.21250 General Use 515 772.21625 772.21875 Gene	503	772.140625	772.14375		General Use		1463	802.1406250	802.14375		General Use
506 772.159375 General Use 1466 802.1593750 General Use 507 772.165625 772.16875 General Use 1467 802.1656250 802.16875 General Use 508 772.171875 General Use 1468 802.1718750 General Use 509 772.178125 772.18125 772.18750 General Use 1469 802.1781250 802.18125 802.18750 General Use 510 772.184375 General Use 1470 802.1843750 General Use 511 772.190625 772.19375 General Use 1471 802.1906250 802.19375 General Use 512 772.196875 General Use 1472 802.1968750 General Use 513 772.203125 772.20625 772.21250 General Use 1473 802.2031250 802.21250 General Use 515 772.215625 772.21875 General Use 1476 802.2218750 General Use 516 772.228125 772.23750 General Use 1	504	772.146875			General Use		1464	802.1468750			General Use
507 772.165625 772.16875 General Use 1467 802.1656250 802.16875 General Use 508 772.178175 General Use 1468 802.1718750 General Use 509 772.178125 772.18125 772.18750 General Use 1469 802.1781250 802.18125 802.18750 General Use 510 772.184375 General Use 1470 802.1843750 General Use 511 772.190625 772.19375 General Use 1471 802.19375 General Use 512 772.196875 General Use 1472 802.196250 802.19375 General Use 513 772.203125 772.20625 772.21250 General Use 1473 802.2031250 802.20625 802.21250 General Use 514 772.20375 General Use 1474 802.203750 General Use 515 772.21875 General Use 1476 802.2218750 General Use 516 772.228125 772.23750 General Use 1476 <td>505</td> <td>772.153125</td> <td>772.15625</td> <td>772.16250</td> <td>General Use</td> <td></td> <td>1465</td> <td>802.1531250</td> <td>802.15625</td> <td>802.16250</td> <td>General Use</td>	505	772.153125	772.15625	772.16250	General Use		1465	802.1531250	802.15625	802.16250	General Use
508 772.171875 General Use 1468 802.1718750 General Use 509 772.178125 772.18125 772.18750 General Use 1469 802.1781250 802.18125 802.18750 General Use 510 772.184375 General Use 1470 802.1843750 General Use 511 772.190625 772.19375 General Use 1471 802.1906250 802.19375 General Use 512 772.196875 General Use 1472 802.1968750 General Use 513 772.203125 772.21250 General Use 1473 802.2031250 802.21250 General Use 514 772.209375 General Use 1474 802.2031250 802.21250 General Use 515 772.21875 General Use 1475 802.2156250 802.21875 General Use 516 772.228125 772.23125 772.23750 General Use 1476 802.2281250 802.23125 802.23750 General Use 518 772.234375 Gene	506	772.159375			General Use		1466	802.1593750			General Use
509 772.178125 772.18125 772.18750 General Use 1469 802.1781250 802.18750 General Use 510 772.184375 General Use 1470 802.1843750 General Use 511 772.190625 772.19375 General Use 1471 802.1906250 802.19375 General Use 512 772.196875 General Use 1472 802.1968750 General Use 513 772.203125 772.21250 General Use 1473 802.2031250 802.21250 General Use 514 772.209375 General Use 1474 802.2093750 General Use 515 772.215625 772.21875 General Use 1476 802.2218750 General Use 516 772.221875 General Use 1476 802.2218750 General Use 517 772.228125 772.23750 General Use 1477 802.2281250 802.23125 802.23750 General Use 518 772.240625 772.24375 General Use 1479 802.24	507	772.165625	772.16875		General Use		1467	802.1656250	802.16875		General Use
510 772.184375 General Use 1470 802.1843750 General Use 511 772.190625 772.19375 General Use 1471 802.1906250 802.19375 General Use 512 772.196875 General Use 1472 802.1968750 General Use 513 772.203125 772.20625 772.21250 General Use 1473 802.2031250 802.20625 802.21250 General Use 514 772.209375 General Use 1474 802.2093750 General Use 515 772.215625 772.21875 General Use 1475 802.2156250 802.21875 General Use 516 772.221875 General Use 1476 802.2218750 General Use 517 772.228125 772.23750 General Use 1478 802.2343750 General Use 518 772.240625 772.24375 General Use 1478 802.2343750 General Use 519 772.240625 772.24375 General Use 1479 802.2406250 802.	508	772.171875			General Use		1468	802.1718750			General Use
511 772.190625 772.19375 General Use 1471 802.1906250 802.19375 General Use 512 772.196875 General Use 1472 802.1968750 General Use 513 772.203125 772.20625 772.21250 General Use 1473 802.2031250 802.20625 802.21250 General Use 514 772.209375 General Use 1474 802.2093750 General Use 515 772.215625 772.21875 General Use 1475 802.2156250 802.21875 General Use 516 772.221875 General Use 1476 802.2218750 General Use 517 772.228125 772.23125 772.23750 General Use 1477 802.2281250 802.23125 802.23750 General Use 518 772.234375 General Use 1478 802.2343750 General Use 519 772.240625 772.24375 General Use 1479 802.2406250 802.24375 General Use	509	772.178125	772.18125	772.18750	General Use		1469	802.1781250	802.18125	802.18750	General Use
512 772.196875 General Use 1472 802.1968750 General Use 513 772.203125 772.20625 772.21250 General Use 1473 802.2031250 802.20625 802.21250 General Use 514 772.209375 General Use 1474 802.2093750 General Use 515 772.215625 772.21875 General Use 1475 802.2156250 802.21875 General Use 516 772.221875 General Use 1476 802.2218750 General Use 517 772.228125 772.23125 772.23750 General Use 1477 802.2281250 802.23125 802.23750 General Use 518 772.234375 General Use 1478 802.2343750 General Use 519 772.240625 772.24375 General Use 1479 802.2406250 802.24375 General Use	510	772.184375			General Use		1470	802.1843750			General Use
513 772.203125 772.20625 772.21250 General Use 1473 802.2031250 802.20625 802.21250 General Use 514 772.209375 General Use 1474 802.2093750 General Use 515 772.215625 772.21875 General Use 1475 802.2156250 802.21875 General Use 516 772.221875 General Use 1476 802.2218750 General Use 517 772.228125 772.23125 772.23750 General Use 1477 802.2281250 802.23125 802.23750 General Use 518 772.234375 General Use 1478 802.2343750 General Use 519 772.240625 772.24375 General Use 1479 802.2406250 802.24375 General Use	511	772.190625	772.19375		General Use		1471	802.1906250	802.19375		General Use
514 772.209375 General Use 1474 802.2093750 General Use 515 772.215625 772.21875 General Use 1475 802.2156250 802.21875 General Use 516 772.221875 General Use 1476 802.2218750 General Use 517 772.228125 772.23750 General Use 1477 802.2281250 802.23125 802.23750 General Use 518 772.234375 General Use 1478 802.2343750 General Use 519 772.240625 772.24375 General Use 1479 802.2406250 802.24375 General Use	512	772.196875			General Use		1472	802.1968750			General Use
515 772.215625 772.21875 General Use 1475 802.2156250 802.21875 General Use 516 772.221875 General Use 1476 802.2218750 General Use 517 772.228125 772.23125 772.23750 General Use 1477 802.2281250 802.23125 802.23750 General Use 518 772.234375 General Use 1478 802.2343750 General Use 519 772.240625 772.24375 General Use 1479 802.2406250 802.24375 General Use	513	772.203125	772.20625	772.21250	General Use		1473	802.2031250	802.20625	802.21250	General Use
516 772.221875 General Use 1476 802.2218750 General Use 517 772.228125 772.23125 772.23750 General Use 1477 802.2281250 802.23125 802.23750 General Use 518 772.234375 General Use 1478 802.2343750 General Use 519 772.240625 772.24375 General Use 1479 802.2406250 802.24375 General Use	514	772.209375			General Use		1474	802.2093750			General Use
517 772.228125 772.23125 772.23750 General Use 1477 802.2281250 802.23125 802.23750 General Use 518 772.234375 General Use 1478 802.2343750 General Use 519 772.240625 772.24375 General Use 1479 802.2406250 802.24375 General Use	515	772.215625	772.21875		General Use		1475	802.2156250	802.21875		General Use
518 772.234375 General Use 1478 802.2343750 General Use 519 772.240625 772.24375 General Use 1479 802.2406250 802.24375 General Use	516	772.221875			General Use		1476	802.2218750			General Use
519 772.240625 772.24375 General Use 1479 802.2406250 802.24375 General Use	517	772.228125	772.23125	772.23750	General Use		1477	802.2281250	802.23125	802.23750	General Use
	518	772.234375			General Use		1478	802.2343750			General Use
520 772.246875 General Use 1480 802.2468750 General Use	519	772.240625	772.24375		General Use		1479	802.2406250	802.24375		General Use
	520	772.246875			General Use		1480	802.2468750			General Use

521	772.253125	772.25625	772.26250	General Use	1481	802.2531250	802.25625	802.26250	General Use
522	772.259375			General Use	1482	802.2593750			General Use
523	772.265625	772.26875		General Use	1483	802.2656250	802.26875		General Use
524	772.271875			General Use	1484	802.2718750			General Use
525	772.278125	772.28125	772.28750	General Use	1485	802.2781250	802.28125	802.28750	General Use
526	772.284375			General Use	1486	802.2843750			General Use
527	772.290625	772.29375		General Use	1487	802.2906250	802.29375		General Use
528	772.296875			General Use	1488	802.2968750			General Use
529	772.303125	772.30625	772.31250	General Use	1489	802.3031250	802.30625	802.31250	General Use
530	772.309375			General Use	1490	802.3093750			General Use
531	772.315625	772.31875		General Use	1491	802.3156250	802.31875		General Use
532	772.321875			General Use	1492	802.3218750			General Use
533	772.328125	772.33125	772.33750	General Use	1493	802.3281250	802.33125	802.33750	General Use
534	772.334375			General Use	1494	802.3343750			General Use
535	772.340625	772.34375		General Use	1495	802.3406250	802.34375		General Use
536	772.346875			General Use	1496	802.3468750			General Use
537	772.353125	772.35625	772.36250	General Use	1497	802.3531250	802.35625	802.36250	General Use
538	772.359375			General Use	1498	802.3593750			General Use
539	772.365625	772.36875		General Use	1499	802.3656250	802.36875		General Use
540	772.371875			General Use	1500	802.3718750			General Use
541	772.378125	772.38125	772.38750	General Use	1501	802.3781250	802.38125	802.38750	General Use
542	772.384375			General Use	1502	802.3843750			General Use
543	772.390625	772.39375		General Use	1503	802.3906250	802.39375		General Use
544	772.396875			General Use	1504	802.3968750			General Use
545	772.403125	772.40625	772.41250	General Use	1505	802.4031250	802.40625	802.41250	General Use
546	772.409375			General Use	1506	802.4093750			General Use
547	772.415625	772.41875		General Use	1507	802.4156250	802.41875		General Use
548	772.421875			General Use	1508	802.4218750			General Use
549	772.428125	772.43125	772.43750	General Use	1509	802.4281250	802.43125	802.43750	General Use
550	772.434375			General Use	 1510	802.4343750			General Use
551	772.440625	772.44375		General Use	1511	802.4406250	802.44375		General Use
	-								

1522 172.49675 172.49625 172.49625 172.49625 172.49625 172.49625 172.49625 172.49675 1511 1511 1502.49625 172.49675 1518 1518 1502.496250 1518 1518 1502.496250 1518 1518 1502.496250 1518 1518 1502.496250 1518 1518 1502.496250 1518 1518 1502.496250 1518 1518 1502.496250 1518 1518 1502.496250 1518 1518 1502.496250 1518 1518 1502.496250 1518 1518 1502.496250 1518 1518 1502.496250 1518 1518 1502.496250 1518 1518 1502.496250 1518	550	770 440075			0 111	4540	000 4400750			0 111
1514 802.4593750 General Use 1514 802.4593750 General Use 1515 802.4666250 802.46875 General Use 1516 802.4718750 General Use 1516 802.4718750 General Use 1517 802.4718750 Recommend Use 1517 802.4718750 Recommend Use 1517 802.4718750 Recommend Use 1518 802.4843750 General Use 1518 802.4843750 General Use 1518 802.4843750 General Use 1519 802.4906250 802.49375 General Use 1519 802.4906250 802.59375 General Us	552	772.446875			General Use	1512	802.4468750			General Use
1515 802.468625 802.46875 General Use 1516 802.4718750 General Use 1517 802.478125 802.48125 802.48750 General Use 1518 802.4718750 802.48125 802.48750 General Use 1518 802.4781250 802.48125 802.48750 General Use 1519 802.4781250 802.48125 802.48750 General Use 1519 802.4906250 802.48125 802.48750 General Use 1519 802.4906250 802.49375 General Use 1520 802.593750 General	553	772.453125	772.45625	772.46250	General Use	1513	802.4531250	802.45625	802.46250	General Use
1516 802.471875 Ceneral Use	554	772.459375			General Use	1514	802.4593750			General Use
1517 802.478125 772.48125 772.48125 772.48750 General Use 1518 802.481250 802.48125 802.48760 General Use 1518 802.4812750 802.4812750 General Use 1518 802.4812750 802.4812750 General Use 1520 802.496250 802.49375 General Use 1520 802.496250 802.49375 General Use 1520 802.496250 802.51250 General Use 1520 802.5903750 General Use 1520 802.591875 General Use 1520 802.5918750 General Use 1	555	772.465625	772.46875		General Use	1515	802.4656250	802.46875		General Use
1518 802.484375	556	772.471875			General Use	1516	802.4718750			General Use
1519 772.490625 772.49375 Ceneral Use 1519 802.4906250 802.49375 Ceneral Use 1520 802.4968750 Ceneral Use 1521 802.5908250 802.50825 802.51250 Ceneral Use 1522 802.593750 Ceneral Use 1522 802.593750 Ceneral Use 1522 802.593750 Ceneral Use 1524 802.593750 Ceneral Use 1525 802.53125 802.53125 802.53750 Ceneral Use 1526 802.533750 Ceneral Use 1526 802.533750 Ceneral Use 1526 802.534375 Ceneral Use 1527 802.5406250 802.53750 Ceneral Use 1527 802.5406250 802.53750 Ceneral Use 1528 802.531250 802.53750 Ceneral Use 1529 802.531250 802.53750 Ceneral Use 1529 802.531250 802.56625 802.56625 802.56250 Ceneral Use 1529 802.5531250 802.56625 802.56625 Ceneral Use 1529 802.5531250 802.56625 Remainded Use 1529 802.5531250 802.56625 Remainded Use 1529 802.5531250 802.56625 Remainded Use 1529 802.5531250 802.56625 802.56625 Remainded Use 1529 802.5531250 802.56625 802.56625 802.56625 Remainded Use 1529 802.5531250 802.56625 802.56625 802.56625 Remainded Use 1529 802.5531250 802.56625 802.56625 802.56625 Remainded Use 1529 802.553	557	772.478125	772.48125	772.48750	General Use	1517	802.4781250	802.48125	802.48750	General Use
Section Fig. 2	558	772.484375			General Use	1518	802.4843750			General Use
1521 802.5031250 802.51250 General Use	559	772.490625	772.49375		General Use	1519	802.4906250	802.49375		General Use
Transport Figure Figure	560	772.496875			General Use	1520	802.4968750			General Use
563 772.515625 772.51875 General Use 1523 802.5156250 802.51875 General Use 564 772.521875 General Use 1524 802.5218750 General Use General Use 565 772.528125 772.53125 772.53750 General Use 1526 802.5218750 802.53125 802.53750 General Use 566 772.534375 General Use 1527 802.5406250 802.53125 802.53750 General Use 567 772.540625 772.54375 General Use 1527 802.5406250 802.54375 General Use 568 772.540625 772.55625 772.56520 General Use 1528 802.5468750 General Use General Use 570 772.559375 General Use 1530 802.5593750 General Use General Use 571 772.57875 General Use 1531 802.566250 802.58750 General Use 573 772.57875 772.587625 772.587625 772.587625 772.587625 772.587625<	561	772.503125	772.50625	772.51250	General Use	1521	802.5031250	802.50625	802.51250	General Use
1524 802.521875 General Use 1524 802.5218750 General Use 1524 802.5218750 General Use 1525 802.53750 General Use 1526 802.53125 802.53750 General Use 1526 802.534375 General Use 1527 802.546825 802.53750 General Use 1527 802.546825 802.53750 General Use 1528 802.5406250 802.5475 General Use 1528 802.5468750 General Use 1529 802.5531250 802.56250 General Use 1530 802.5531250 802.56875 General Use 1531 802.5656250 802.56875 General Use 1532 802.5718750 General Use 1532 802.5718750 General Use 1532 802.5718750 General Use 1534 802.5718750 General Use 1534 802.5843750 General Use 1534 802.5843750 General Use 1534 802.5843750 General Use 1536 802.5843750 General Use 1536 802.596875 General Use 1536 802.693750 General Use 1536 802.693750 General Use 1537 802.6031250 802.60325 802.61250 General Use 1538 802.6031250 802.61250 General Use 1539 802.6156250 802.61875 General Use 1539 802.6156250 802.61875 General Use 1530 802.6218750 General Use 1530 802.631250 802.631250 802.63750 General Use 1530 802.6218750 General Use 153	562	772.509375			General Use	1522	802.5093750			General Use
565 772.528125 772.53125 772.53750 General Use 1525 802.5281250 802.53750 General Use 566 772.534375 General Use 1526 802.5343750 General Use 567 772.540625 772.54375 General Use 1527 802.5406250 802.54375 General Use 568 772.546875 General Use 1528 802.5406250 802.5406250 802.5406250 802.5406250 802.5406250 802.5406250 802.5406250 802.5406250 902.5406250 802.5406250 802.5406250 802.5406250 802.5406250 802.5406250 802.5406250 802.5406250 802.5406250 802.5406250 802.5406250 802.5406250 802.5406250 802.5406250 802.5406250 802.5406250 802.550625	563	772.515625	772.51875		General Use	1523	802.5156250	802.51875		General Use
566 772.534375 General Use 1526 802.5343750 General Use General Use 567 772.540625 772.54375 General Use 1527 802.5406250 802.54375 General Use 568 772.546875 General Use 1528 802.5406250 802.54375 General Use 569 772.553125 772.55625 772.56250 General Use 1529 802.5531250 802.56252 802.56250 General Use 570 772.559375 General Use 1530 802.5593750 General Use General Use 571 772.56625 772.56875 General Use 1531 802.566250 802.5875 General Use 572 772.571875 General Use 1532 802.5718750 General Use General Use 1533 802.5718750 802.58125 802.58750 General Use 573 772.58125 772.58125 772.58750 General Use 1534 802.5843750 General Use General Use 575 772.596875 General Use <td>564</td> <td>772.521875</td> <td></td> <td></td> <td>General Use</td> <td>1524</td> <td>802.5218750</td> <td></td> <td></td> <td>General Use</td>	564	772.521875			General Use	1524	802.5218750			General Use
567 772.540625 772.54375 General Use 1527 802.5406250 802.54375 General Use 568 772.546875 General Use 1528 802.5468750 General Use General Use 569 772.553125 772.55625 772.56250 General Use 1529 802.5531250 802.56250 802.56250 General Use 570 772.559375 General Use 1530 802.5593750 General Use General Use 571 772.56625 772.56875 General Use 1531 802.566250 802.56875 General Use 573 772.571875 General Use 1532 802.5718750 General Use General Use 574 772.584375 General Use 1533 802.5781250 802.58125 802.58750 General Use 575 772.590625 772.59375 General Use 1534 802.5906250 802.59375 General Use 576 772.603125 772.60625 772.61250 General Use 1536 802.693750 S02.60625	565	772.528125	772.53125	772.53750	General Use	1525	802.5281250	802.53125	802.53750	General Use
568 772.546875 General Use 1528 802.5468750 General Use General Use 569 772.553125 772.55625 772.56250 General Use 1529 802.5531250 802.55625 802.56250 General Use 570 772.559375 General Use 1530 802.5593750 General Use General Use 571 772.56625 772.56875 General Use 1531 802.5656250 802.56875 General Use 572 772.571875 General Use 1532 802.5718750 General Use General Use 573 772.578125 772.58125 772.58750 General Use 1533 802.5781250 802.58750 General Use 574 772.590625 772.59375 General Use 1534 802.5906250 802.59375 General Use 576 772.590625 772.60252 772.61250 General Use 1536 802.5906250 802.59375 General Use 577 772.603125 772.61250 General Use 1537 802.6031250	566	772.534375			General Use	1526	802.5343750			General Use
1529 802.5531250 802.56250 General Use 1530 802.556250 802.56250 General Use 1531 802.566250 802.56875 General Use 1531 802.566250 802.56875 General Use 1531 802.566250 802.56875 General Use 1532 802.5718750 General Use 1532 802.5718750 General Use 1532 802.5718750 General Use 1532 802.5718750 General Use 1533 802.5718750 General Use 1533 802.5718750 General Use 1534 802.5843750 General Use 1534 802.5843750 General Use 1534 802.5843750 General Use 1534 802.5843750 General Use 1534 802.5968750 General Use 1536 802.5968750 General Use 1536 802.5968750 General Use 1536 802.5968750 General Use 1536 802.5968750 General Use 1537 802.6031250 802.60625 802.61250 General Use 1538 802.6031250 802.60625 802.61250 General Use 1538 802.6033750 General Use 1538 802.6033750 General Use 1538 802.603750 General Use 1538 802.603750 General Use 1539 802.61875 General Use 1539 802.61875 General Use 1539 802.61875 General Use 1539 802.6218750 General Use 1539 802.631250 802.631250 802.63750 General Use 1539 802.6218750 General Use 1539 802.6218750 General Use 1539 802.631250 802.631250 802.63750 General Use 1539 802.631250 802.63750 General Use 1539 802.631250 802.63750 Ge	567	772.540625	772.54375		General Use	1527	802.5406250	802.54375		General Use
STO T72.559375 General Use 1530 802.5593750 General Use 1531 802.566250 802.56875 General Use 1531 802.5656250 802.56875 General Use 1532 802.5718750 General Use 1533 802.5718750 General Use 1533 802.5718750 General Use 1533 802.5718750 General Use 1534 802.5843750 General Use 1534 802.5843750 General Use 1534 802.5843750 General Use 1536 802.5906250 802.59375 General Use 1536 802.5906250 802.59375 General Use 1537 802.6031250 802.60625 802.61250 General Use 1537 802.6031250 802.60625 802.61250 General Use 1539 802.6156250 802.61875 General Use 1539 802.6156250 802.63125 802.63750 General Use 1540 802.6218750 General Use 1541 802.6281250 802.63125 802.63750	568	772.546875			General Use	1528	802.5468750			General Use
571 772.565625 772.56875 General Use 1531 802.5656250 802.56875 General Use 572 772.571875 General Use 1532 802.5718750 S02.58125 802.58750 General Use 573 772.58125 772.58125 772.58750 General Use 1533 802.5781250 802.58125 802.58750 General Use 574 772.584375 General Use 1534 802.5843750 General Use General Use 575 772.590625 772.59375 General Use 1535 802.5906250 802.59375 General Use 576 772.590875 General Use 1536 802.5968750 General Use General Use 577 772.603125 772.60625 772.61250 General Use 1537 802.6031250 802.60625 802.61250 General Use 579 772.615625 772.61875 General Use 1539 802.6156250 802.61875 General Use 580 772.621875 General Use 1541 802.6281250 802.63125 802.63750 General Use	569	772.553125	772.55625	772.56250	General Use	1529	802.5531250	802.55625	802.56250	General Use
572 772.571875 General Use 1532 802.5718750 General Use 573 772.578125 772.58125 772.58750 General Use 1533 802.5781250 802.58125 802.58750 General Use 574 772.584375 General Use 1534 802.5843750 General Use General Use 575 772.590625 772.59375 General Use 1535 802.5906250 802.59375 General Use 576 772.596875 General Use 1536 802.5968750 General Use 577 772.603125 772.60625 772.61250 General Use 1537 802.6031250 802.60625 802.61250 General Use 578 772.609375 General Use 1538 802.6093750 General Use General Use 579 772.615625 772.61875 General Use 1539 802.6156250 802.61875 General Use 580 772.628125 772.63125 772.63750 General Use 1541 802.6281250 802.63125 802.63750 General Use	570	772.559375			General Use	1530	802.5593750			General Use
573 772.578125 772.58125 772.58750 General Use 1533 802.5781250 802.58125 802.58750 General Use 574 772.584375 General Use 1534 802.5843750 General Use 575 772.590625 772.59375 General Use 1535 802.5906250 802.59375 General Use 576 772.696875 General Use 1536 802.5968750 General Use General Use 578 772.603125 772.60625 772.61250 General Use 1537 802.6031250 802.60625 802.61250 General Use 579 772.615625 772.61875 General Use 1538 802.6093750 General Use 580 772.621875 General Use 1539 802.61875 General Use 581 772.628125 772.63125 772.63750 General Use 1541 802.6281250 802.63125 802.63750 General Use	571	772.565625	772.56875		General Use	1531	802.5656250	802.56875		General Use
574 772.584375 General Use 1534 802.5843750 General Use 575 772.590625 772.59375 General Use 1535 802.5906250 802.59375 General Use 576 772.596875 General Use 1536 802.5968750 General Use 577 772.603125 772.60625 772.61250 General Use 1537 802.6031250 802.60625 802.61250 General Use 578 772.609375 General Use 1538 802.6093750 General Use 579 772.615625 772.61875 General Use 1539 802.6156250 802.61875 General Use 580 772.621875 General Use 1540 802.6218750 General Use 581 772.63125 772.63750 General Use 1541 802.6281250 802.63125 802.63750 General Use	572	772.571875			General Use	1532	802.5718750			General Use
575 772.590625 772.59375 General Use 1535 802.5906250 802.59375 General Use 576 772.596875 General Use 1536 802.5968750 General Use 577 772.603125 772.60625 772.61250 General Use 1537 802.6031250 802.60625 802.61250 General Use 578 772.609375 General Use 1538 802.6093750 General Use 579 772.615625 772.61875 General Use 1539 802.6156250 802.61875 General Use 580 772.621875 General Use 1540 802.6218750 General Use 581 772.63125 772.63750 General Use 1541 802.6281250 802.63750 General Use	573	772.578125	772.58125	772.58750	General Use	1533	802.5781250	802.58125	802.58750	General Use
576 772.596875 General Use 1536 802.5968750 General Use 577 772.603125 772.60625 772.61250 General Use 1537 802.6031250 802.60625 802.61250 General Use 578 772.609375 General Use 1538 802.6093750 General Use 579 772.615625 772.61875 General Use 1539 802.6156250 802.61875 General Use 580 772.621875 General Use 1540 802.6218750 General Use 581 772.63125 772.63750 General Use 1541 802.6281250 802.63125 802.63750 General Use	574	772.584375			General Use	1534	802.5843750			General Use
577 772.603125 772.60625 772.61250 General Use 1537 802.6031250 802.60625 802.61250 General Use 578 772.609375 General Use 1538 802.6093750 General Use 579 772.615625 772.61875 General Use 1539 802.6156250 802.61875 General Use 580 772.621875 General Use 1540 802.6218750 General Use General Use 581 772.63125 772.63750 General Use 1541 802.6281250 802.63125 802.63750 General Use	575	772.590625	772.59375		General Use	1535	802.5906250	802.59375		General Use
578 772.609375 General Use 1538 802.6093750 General Use 579 772.615625 772.61875 General Use 1539 802.6156250 802.61875 General Use 580 772.621875 General Use 1540 802.6218750 General Use General Use 581 772.628125 772.63125 772.63750 General Use 1541 802.6281250 802.63125 802.63750 General Use	576	772.596875	_		General Use	1536	802.5968750	_	_	General Use
579 772.615625 772.61875 General Use 1539 802.6156250 802.61875 General Use 580 772.621875 General Use 1540 802.6218750 General Use General Use 581 772.628125 772.63125 772.63750 General Use 1541 802.6281250 802.63125 802.63750 General Use	577	772.603125	772.60625	772.61250	General Use	1537	802.6031250	802.60625	802.61250	General Use
580 772.621875 General Use 1540 802.6218750 General Use General Use 581 772.628125 772.63125 772.63750 General Use 1541 802.6281250 802.63125 802.63750 General Use	578	772.609375			General Use	1538	802.6093750			General Use
581 772.628125 772.63125 772.63750 General Use 1541 802.6281250 802.63125 802.63750 General Use	579	772.615625	772.61875		General Use	1539	802.6156250	802.61875	_	General Use
	580	772.621875			General Use	1540	802.6218750			General Use
582 772.634375 General Use 1542 802.6343750 General Use	581	772.628125	772.63125	772.63750	General Use	1541	802.6281250	802.63125	802.63750	General Use
	582	772.634375			General Use	1542	802.6343750	_		General Use

1545 772.646875 772.66257 772.66250 General Use 1545 802.648750 802.68375 802.66255	500	770 040005	770 04075		Opposition	4540	000 0400050	000 04075		Occupation
See 172,653125 722,65625 722,65625 722,65625 722,65625 722,65625 722,65625 722,65625 722,66825 722,66825 722,66825 722,66825 722,66825 722,66825 722,66825 722,66825 722,66825 722,66825 722,68825 722,68825 722,68825 722,68825 722,68825 722,68825 722,68825 722,68825 722,68825 722,68825 722,68825 722,68825 722,78825 722,8825 722	583	772.640625	772.64375		General Use	1543	802.6406250	802.64375		General Use
See	584	772.646875			General Use	1544	802.6468750			General Use
1547 802.665625 802.66875 General Use	585	772.653125	772.65625	772.66250	General Use	1545	802.6531250	802.65625	802.66250	General Use
See 172.671875 Ceneral Use 1548 802.6718750 Ceneral Use 1548 802.6718750 Ceneral Use 1550 802.681250 802.68125 802.68750 Ceneral Use 1550 802.681250 802.68125 802.68750 Ceneral Use 1551 802.6906250 802.69375 Ceneral Use 1552 802.688750 Ceneral Use 1552 802.688750 Ceneral Use 1553 802.7031250 802.703125 772.70375 Ceneral Use 1553 802.7031250 802.703250 802.71250 Ceneral Use 1553 802.7031250 802.703250 802.71250 Ceneral Use 1554 802.7033750 Ceneral Use 1555 802.718750 Ceneral Use 1556 802.718750 Ceneral Use 1557 802.7281250 802.73125 80	586	772.659375			General Use	1546	802.6593750			General Use
See	587	772.665625	772.66875		General Use	1547	802.6656250	802.66875		General Use
590 772.684375	588	772.671875			General Use	1548	802.6718750			General Use
S91 772.690625 772.69375 General Use S92 772.696875 T72.70525 T72.71250 General Use S93 T72.703125 T72.70625 T72.71250 General Use S94 T72.703125 T72.70875 General Use S95 T72.71875 General Use S96 T72.721875 General Use S97 T72.728125 T72.73125 T72.73750 General Use S98 T72.734375 General Use S99 T72.740625 T72.74375 General Use S99 T72.740625 T72.74375 General Use S99 T72.740625 T72.74375 General Use S99 T72.74375 T72.740625 T72.74375 General Use S99 T72.74375 T72.74375 General Use S99 S99 T72.74375 T72.74375 General Use S90 S90	589	772.678125	772.68125	772.68750	General Use	1549	802.6781250	802.68125	802.68750	General Use
1552 1552 1552 1552 1552 1552 1552 1552 1553	590	772.684375			General Use	1550	802.6843750			General Use
T72.703125 T72.70625 T72.71250 General Use T72.706375 General Use T72.706375 General Use T72.71875 General Use T72.71875 General Use T72.73125 General Use T72.740625 T72.74375 General Use T600 T72.740625 T72.75625 T72.7650 General Use T600 T72.753125 T72.75625 T72.7650 General Use T600 T72.75625 T72.76675 General Use T600 T72.778125 T72.78125 T72.78750 General Use T600 T72.781375 T72.78125 T72.78750 General Use T600 T72.781375 T72.78125 T72.78125 T72.78125 T72.78125 T72.78125 T72.78125 T72.78125 T72.80125	591	772.690625	772.69375		General Use	1551	802.6906250	802.69375		General Use
594 772.709375 — General Use — 1554 802.7093750 — General Use 595 772.718625 772.71875 — General Use — 1555 802.7186250 802.71875 — General Use 596 772.728125 772.73125 772.73750 General Use — 1557 802.7281250 802.73125 802.73125 General Use 598 772.734375 — General Use — 1558 802.7406250 802.73125 802.73125 General Use 599 772.746875 — General Use — 1558 802.7406250 802.74375 — General Use 600 772.746875 — General Use — 1560 802.7468750 — General Use 601 772.754875 772.75625 772.7650 General Use — 1561 802.753750 802.76625 802.76250 General Use 602 772.758755 772.765625 772.76575 — General	592	772.696875			General Use	1552	802.6968750			General Use
595 772.715625 772.71875 General Use 1555 802.7156250 802.71875 General Use General Use 596 772.728125 772.73125 772.73750 General Use 1557 802.7281250 802.73125 902.73125 802.73125 802.73125 902.73125 802.73125 802.73125 902.73125 802.73125 802.73125 802.73125 802.73125 902.73125 802.73125 802.73125 902.73125	593	772.703125	772.70625	772.71250	General Use	1553	802.7031250	802.70625	802.71250	General Use
596 772.721875 General Use 1556 802.7218750 General Use 597 772.728125 772.73125 772.73750 General Use 1557 802.7281250 802.73125 802.73750 General Use 598 772.740625 772.74375 General Use 1558 802.7406250 802.74375 General Use 600 772.746875 General Use 1560 802.7466250 802.74375 General Use 601 772.753125 772.76625 772.76625 General Use 1560 802.7468750 802.76250 802.76250 General Use 602 772.753125 772.76625 772.76625 General Use 1561 802.7531250 802.76250 General Use 603 772.75375 General Use 1562 802.7531250 802.76875 General Use 604 772.778125 772.78125 772.78125 772.78750 General Use 1564 802.7718750 802.781250 802.781250 802.781250 Reneral Use 606 772.78025	594	772.709375			General Use	1554	802.7093750			General Use
597 772.728125 772.73125 772.73750 General Use 1557 802.7281250 802.73125 802.73750 General Use 598 772.734375 General Use 1558 802.7343750 General Use 699 772.746875 General Use 1559 802.7406250 802.74375 General Use 600 772.746875 General Use 1560 802.7468750 General Use 601 772.753125 772.76250 General Use 1561 802.7468750 General Use 602 772.753375 General Use 1561 802.7531250 802.76250 General Use 603 772.759375 General Use 1563 802.758250 802.76250 General Use 604 772.771875 General Use 1564 802.7718750 802.76875 General Use 605 772.78125 772.78125 772.78750 General Use 1564 802.7718750 802.78125 802.78750 General Use 606 772.784375 General Use 156	595	772.715625	772.71875		General Use	1555	802.7156250	802.71875		General Use
598 772.734375 General Use 1558 802.7343750 General Use 599 772.740625 772.74375 General Use 1559 802.7406250 802.74375 General Use 600 772.746875 General Use 1560 802.7468750 General Use General Use 601 772.753125 772.75625 772.76250 General Use 1561 802.7531250 802.76625 802.76250 General Use 602 772.759375 General Use 1562 802.7531250 802.76875 General Use 604 772.771875 General Use 1563 802.766250 802.76875 General Use 605 772.778125 772.78125 772.78750 General Use 1564 802.7781250 802.78125 802.78750 General Use 606 772.784375 General Use 1566 802.7843750 S02.78125 802.78750 General Use 607 772.790625 772.79375 General Use 1566 802.7843750 S02.79375 General Use	596	772.721875			General Use	1556	802.7218750			General Use
599 772.740625 772.74375 General Use 1559 802.7406250 802.74375 General Use 600 772.746875 General Use 1560 802.7468750 General Use General Use 601 772.753125 772.75625 772.76250 General Use 1561 802.7531250 802.76250 802.76250 General Use 602 772.759375 General Use 1562 802.7593750 General Use General Use 603 772.765625 772.76875 General Use 1563 802.766250 802.76875 General Use 604 772.771875 General Use 1564 802.7718750 General Use General Use 605 772.78125 772.78125 772.78750 General Use 1566 802.7781250 802.78125 802.780125 802.78125 802.780125 General Use 607 772.790625 772.79375 General Use 1568 802.7906250 802.79375 General Use 608 772.803125 772.80625 772.81250 <td>597</td> <td>772.728125</td> <td>772.73125</td> <td>772.73750</td> <td>General Use</td> <td>1557</td> <td>802.7281250</td> <td>802.73125</td> <td>802.73750</td> <td>General Use</td>	597	772.728125	772.73125	772.73750	General Use	1557	802.7281250	802.73125	802.73750	General Use
1560 172.746875 172.75625 172.76525 172.78750 172.76525 172.78750 172.7875	598	772.734375			General Use	1558	802.7343750			General Use
1561 802.7531250 802.756250 General Use 1562 802.756250 802.7656250 General Use 1562 802.7531250 802.756250 General Use 1563 802.7656250 802.76875 General Use 1563 802.768750 General Use 1564 802.7718750 General Use 1565 802.7781250 802.7881250 Roz.7881250	599	772.740625	772.74375		General Use	1559	802.7406250	802.74375		General Use
1562 802.759375 General Use 1563 802.7656250 802.76875 General Use 1564 802.7718750 General Use 1565 802.7781250 802.781250 Reneral Use 1566 802.7781250 Reneral Use 1567 802.7906250 802.801250 802.801250 Reneral Use 1568 802.781250 Reneral Use 1568 802.781250 Reneral Use 1567 802.801250 802.801250 Reneral Use 1568 802.801250 Reneral Use 1568 802.801250 Reneral Use 1569 802.801250 Reneral Use 1569 802.801250 Reneral Use 1569 802.801250 802.801250 Reneral Use 1569 802.801250 802.801250 Reneral Use 1569 802.801250 802.801250 Reneral Use 1560 802.801250 Reneral Use 1560 802.801250 802.801250 Reneral Use 1560 802.801250 Reneral Use 1560 802.801250 802.801250 802.801250 Reneral Use 1560 802.801250 Reneral Use 1560 802.801250 802.801250 802.801250 Reneral Use 1560 802.801250 802.801250 802.801250 Reneral Use 1560 802.801250 802.801250 802.801250 802.801250 Reneral Use 1560 802.801250 802.801250 802.801250 802.801250 802.801250 802.801250 802.801250 802.801250 802.801250 802.801250 802.801250 802.801250 802.801250 802.801250 80	600	772.746875			General Use	1560	802.7468750			General Use
1563 802.765625 802.76875 General Use 1563 802.7656250 802.76875 General Use 604 772.771875 General Use 1564 802.7718750 General Use 1565 802.7781250 802.78125 802.78750 General Use 606 772.784375 General Use 1566 802.7843750 General Use 1567 802.7906250 802.79375 General Use 1568 802.7906250 802.8031250 802.8031250 General Use 1569 802.8031250 802.80625 802.81250 General Use 1570 802.8093750 General Use 1570 802.8093750 General Use 1570 802.803155 802.81875 General Use 1572 802.818750 General Use 1572 802.8218750 Gen	601	772.753125	772.75625	772.76250	General Use	1561	802.7531250	802.75625	802.76250	General Use
604 772.771875 General Use 1564 802.7718750 General Use 605 772.778125 772.78125 772.78750 General Use 1565 802.7781250 802.78125 802.78750 General Use 606 772.784375 General Use 1566 802.7843750 General Use General Use 608 772.790625 772.79375 General Use 1567 802.7906250 802.79375 General Use 609 772.803125 772.80625 772.81250 General Use 1568 802.7968750 General Use 610 772.809375 General Use 1569 802.8031250 802.80625 802.81250 General Use 611 772.815625 772.81875 General Use 1571 802.8156250 802.81875 General Use 612 772.821875 General Use 1572 802.8218750 General Use	602	772.759375			General Use	1562	802.7593750			General Use
605 772.778125 772.78125 772.78750 General Use 1565 802.7781250 802.78125 802.78750 General Use 606 772.784375 General Use 1566 802.7843750 General Use 607 772.790625 772.79375 General Use 1567 802.7906250 802.79375 General Use 608 772.796875 General Use 1568 802.7968750 General Use 609 772.803125 772.80625 772.81250 General Use 1569 802.8031250 802.80625 802.81250 General Use 610 772.809375 General Use 1570 802.8093750 General Use 611 772.815625 772.81875 General Use 1571 802.8156250 802.81875 General Use 612 772.821875 General Use 1572 802.8218750 General Use	603	772.765625	772.76875		General Use	1563	802.7656250	802.76875		General Use
606 772.784375 General Use 1566 802.7843750 General Use 607 772.790625 772.79375 General Use 1567 802.7906250 802.79375 General Use 608 772.796875 General Use 1568 802.7968750 General Use 609 772.803125 772.80625 772.81250 General Use 1569 802.8031250 802.80625 802.81250 General Use 610 772.809375 General Use 1570 802.8093750 General Use 611 772.815625 772.81875 General Use 1571 802.8156250 802.81875 General Use 612 772.821875 General Use 1572 802.8218750 General Use	604	772.771875			General Use	1564	802.7718750			General Use
607 772.790625 772.79375 General Use 1567 802.7906250 802.79375 General Use 608 772.796875 General Use 1568 802.7968750 General Use 609 772.803125 772.80625 772.81250 General Use 1569 802.8031250 802.80625 802.81250 General Use 610 772.809375 General Use 1570 802.8093750 General Use 611 772.815625 772.81875 General Use 1571 802.8156250 802.81875 General Use 612 772.821875 General Use 1572 802.8218750 General Use	605	772.778125	772.78125	772.78750	General Use	1565	802.7781250	802.78125	802.78750	General Use
608 772.796875 General Use 1568 802.7968750 General Use 609 772.803125 772.80625 772.81250 General Use 1569 802.8031250 802.80625 802.81250 General Use 610 772.809375 General Use 1570 802.8093750 General Use General Use 611 772.815625 772.81875 General Use 1571 802.8156250 802.81875 General Use 612 772.821875 General Use 1572 802.8218750 General Use	606	772.784375			General Use	1566	802.7843750			General Use
609 772.803125 772.80625 772.81250 General Use 1569 802.8031250 802.80625 802.81250 General Use 610 772.809375 General Use 1570 802.8093750 General Use 611 772.815625 772.81875 General Use 1571 802.8156250 802.81875 General Use 612 772.821875 General Use 1572 802.8218750 General Use	607	772.790625	772.79375		General Use	1567	802.7906250	802.79375		General Use
610 772.809375 General Use 1570 802.8093750 General Use 611 772.815625 772.81875 General Use 1571 802.8156250 802.81875 General Use 612 772.821875 General Use 1572 802.8218750 General Use	608	772.796875			General Use	1568	802.7968750			General Use
611 772.815625 772.81875 General Use 1571 802.8156250 802.81875 General Use 612 772.821875 General Use 1572 802.8218750 General Use	609	772.803125	772.80625	772.81250	General Use	1569	802.8031250	802.80625	802.81250	General Use
612 772.821875 General Use 1572 802.8218750 General Use	610	772.809375			General Use	1570	802.8093750			General Use
	611	772.815625	772.81875		General Use	1571	802.8156250	802.81875		General Use
613 772.828125 772.83125 772.83750 General Use 1573 802.8281250 802.83125 802.83750 General Use	612	772.821875			General Use	1572	802.8218750			General Use
	613	772.828125	772.83125	772.83750	General Use	1573	802.8281250	802.83125	802.83750	General Use

1574 802 834375 Ceneral Use 1574 802 834375 Ceneral Use 1575 802 8408250 Received Use 1576 802 8408250 Received Use 1576 802 8468750 Received Use 1577 802 853125 Received Use 1578 802 8408250 Received Use 1577 802 853125 Received Use 1578 802 8593750 Received Use 1578 802 8593750 Received Use 1578 802 8593750 Received Use 1579 802 8568250 802 85875 Received Use 1580 802 8718750 Received Use 1580 802 9718750 R		1	1			 1	1	1		
Section Common Use 1576 802.846875 Common Use 1577 802.853125 802.8625 802.8625 Common Use 1578 802.853125 802.8625 802.8625 Common Use 1578 802.853125 802.853125 802.8625 802.8625 Common Use 1579 802.853125 802.8625 802.8625 Common Use 1579 802.853125 802.8625 802.8625 Common Use 1579 802.853125 802.8625 Recommon Use 1580	614	772.834375			General Use	1574	802.8343750			General Use
117 772,853125 772,85625 772,86250 General Use 1578 802,8531250 802,86250 802,86250 General Use 1578 802,8593750 General Use 1578 802,8593750 General Use 1578 802,8593750 General Use 1579 802,8656250 802,86875 General Use 1579 802,8656250 802,86875 General Use 1580 802,8718750 General Use 1580 802,8718750 General Use 1581 802,8781250 802,88125 802,891375 General Use 1586 802,893375 General Use 1586 802,993375 General Use 1586 802,99	615	772.840625	772.84375		General Use	1575	802.8406250	802.84375		General Use
Section Common Use 1578 802.8593750 General Use 1579 802.8666250 802.86875 General Use 1579 802.8666250 802.86875 General Use 1579 802.8666250 802.86875 General Use 1580 802.8718750 General Use 1581 802.8718750 General Use 1581 802.8718750 General Use 1581 802.8718750 General Use 1581 802.8718750 Recommondation R	616	772.846875			General Use	1576	802.8468750			General Use
159 772.865625 772.8875 General Use 1598 802.8656250 802.86875 General Use 1580 802.8718750 General Use 1580 802.8718750 General Use 1581 802.8718750 S02.88125 802.88760 General Use 1581 802.8718750 S02.88125 802.88760 General Use 1582 802.88750 General Use 1583 802.896250 802.89375 General Use 1584 802.88760 802.89375 General Use 1586 802.99375 General Use 1586 802.993750 General Use 1586 802.993750 General Use 1586 802.993750 General Use 1586 802.993750 General Use 1588 802.918750 General Use 1588 802.918750 General Use 1588 802.918750 General Use 1588 802.918750 General Use 1589 802.918750 General Use 1589 802.918750 General Use 1589 802.918750 General Use 1590 802.933750 General Use 1590 802	617	772.853125	772.85625	772.86250	General Use	1577	802.8531250	802.85625	802.86250	General Use
Common C	618	772.859375			General Use	1578	802.8593750			General Use
1581 802.8781250 802.88125 802.88750 General Use	619	772.865625	772.86875		General Use	1579	802.8656250	802.86875		General Use
Caneral Use 1582 802.8843750 Caneral Use 1582 802.89375 Caneral Use 1584 802.8968750 Caneral Use 1584 802.8968750 Caneral Use 1584 802.8968750 Caneral Use 1584 802.8968750 Caneral Use 1586 802.9031250 802.9025 802.91250 General Use 1586 802.9031250 802.9025 802.91250 General Use 1586 802.9031250 802.9025 802.91250 General Use 1586 802.9031250 802.91250 General Use 1586 802.9031250 802.91250 General Use 1586 802.9031250 802.91250 General Use 1587 802.9156250 802.91875 General Use 1588 802.9218750 Caneral Use 1588 802.9218750 Caneral Use 1588 802.9218750 Caneral Use 1588 802.9218750 Caneral Use 1589 802.931250 802.93125 802.93750 General Use 1591 802.9468750 General Use 1591 802.9468750 General Use 1591 802.9468750 General Use 1591 802.956250 802.96250 General Use 1591 802.956250 802.95625 802.96250 General Use 1591 802.956250 802.956250 802.956250 802.956250 802.956250 802.956250 802.956250 802.956250 802.956250 802.956250 802.956250 802.956250 802.956250 802.956250 802.956250 802.956250 802.956250 802.956250 80	620	772.871875			General Use	1580	802.8718750			General Use
1583 802,898675 General Use 1584 802,898675 General Use 1584 802,898675 General Use 1586 802,903125 802,90625 802,91250 General Use 1586 802,903125 802,90625 802,91250 General Use 1586 802,90375 General Use 1587 802,91875 General Use 1588 802,91875 General Use 1589 802,93125 802,93125 802,93750 General Use 1589 802,934375 General Use 1590 802,934375 General Use 1590 802,934375 General Use 1591 802,946875 General Use 1593 802,93125 802,93750 General Use 1593 802,93875 General Use 1594 802,95875 General Use 1594 802,95875 General Use 1596 802,97875 General Use 1597 802,97875 General Use 1598 802,9875 General Use	621	772.878125	772.88125	772.88750	General Use	1581	802.8781250	802.88125	802.88750	General Use
Common C	622	772.884375			General Use	1582	802.8843750			General Use
1585 802.903125 772.90625 772.91250 General Use 1586 802.9031250 802.90625 802.91250 General Use 626 772.90375 General Use 1586 802.903750 General Use 627 772.918655 772.91875 General Use 1587 802.9156250 802.91875 General Use 628 772.921875 General Use 1588 802.9218750 General Use 629 772.93125 772.93750 General Use 1589 802.9281250 802.93125 802.93750 General Use 630 772.934375 General Use 1590 802.9343750 General Use 631 772.940625 772.94375 General Use 1591 802.9406250 802.94375 General Use 632 772.946875 General Use 1592 802.9468750 General Use 634 772.956375 General Use 1594 802.9533750 General Use 634 772.965625 772.96875 General Use 1594 802.9533750 General Use 635 772.965625 772.98125 772.98750 General Use 1594 802.9565250 802.96875 General Use 636 772.971875 General Use 1596 802.9718750 General Use 637 772.978125 772.98750 General Use 1596 802.9718750 General Use 638 772.984375 General Use 1599 802.9806250 802.98125 802.98750 General Use 639 772.990625 772.99375 General Use 1599 802.9906250 802.99375 General Use 639 772.990625 772.99375 General Use 1599 802.9906250 802.99375 General Use 640 773.003125 773.00625 773.01250 Interoperability 1601 803.0031250 803.00625 803.01250 Interoperability 1604 803.0031750 Interoperability 1604 803.0031750 General Use 660 6	623	772.890625	772.89375		General Use	1583	802.8906250	802.89375		General Use
Canteral Use Canteral Use 1586 802.9033750 Canteral Use 1587 802.91875 Canteral Use 1588 802.9218750 Canteral Use 1589 802.9281250 802.93125 802.93750 Canteral Use 1590 802.9343750 Canteral Use 1591 802.9406250 802.94375 Canteral Use 1592 802.9468750 Canteral Use 1593 802.9531250 802.95625 802.96250 Canteral Use 1593 802.9531250 802.95625 802.96250 Canteral Use 1594 802.9593750 Canteral Use 1594 802.9593750 Canteral Use 1596 802.9718750 Canteral Use 1596 802.9718750 Canteral Use 1596 802.9718750 Canteral Use 1596 802.9718750 Canteral Use 1597 802.9781250 802.98750 Canteral Use 1598 802.98750 Canteral Use 1598 802.98750 Canteral Use 1599 802.9968750 Can	624	772.896875			General Use	1584	802.8968750			General Use
1587 1588 1588 1589	625	772.903125	772.90625	772.91250	General Use	1585	802.9031250	802.90625	802.91250	General Use
1588 802.9218750 General Use 1588 802.9218750 General Use 1589 802.9218750 General Use 1589 802.9218750 General Use 1589 802.93125 802.93750 General Use 1589 802.9343750 General Use 1590 802.9343750 General Use 1591 802.9406250 802.94375 General Use 1591 802.9406250 802.94375 General Use 1591 802.9406250 802.94375 General Use 1592 802.9468750 General Use 1593 802.953125 772.95625 772.96250 General Use 1593 802.9531250 802.95625 802.96250 General Use 1594 802.9593750 General Use 1594 802.9593750 General Use 1594 802.9593750 General Use 1596 802.9718750 General Use 1596 802.9718750 General Use 1596 802.9718750 General Use 1596 802.9718750 General Use 1597 802.9781250 802.98125 802.98750 General Use 1598 802.9843750 General Use 1598 802.9843750 General Use 1598 802.993750 General Use 1598 802.993750 General Use 1598 802.993750 General Use 1599 802.9906250 802.99375 General Use 1599 802.9906250 802.99375 General Use 1600 802.9968750 General Use 1600 802.99687	626	772.909375			General Use	1586	802.9093750			General Use
1589 802.9281250 802.93125 802.93750 General Use 1589 802.9281250 802.93125 802.93750 General Use 1590 802.9343750 General Use 1591 802.9406250 802.94375 General Use 1591 802.9406250 802.94375 General Use 1592 802.9468750 General Use 1593 802.95625 802.95625 802.96250 General Use 1593 802.9531250 802.95625 802.96250 General Use 1594 802.9593750 General Use 1595 802.95625 802.96875 General Use 1596 802.9718750 General Use 1597 802.9781250 802.98750 General Use 1598 802.9843750 General Use 1598 802.98675 General Use 1598 802.99675 General Use 1600 802.996875 General Use 1600 802.996875 General Use 1600 803.0031250 803.00625 803.01250 Interoperability 1601 803.0031250 803.00625 803.01250 Interoperability 1602 803.003750 General Use Floating Allotment 1604 803.0031875 General Use Floating 1604 803.0031875 General Use Flo	627	772.915625	772.91875		General Use	1587	802.9156250	802.91875		General Use
1590 802.9343750 General Use 1590 802.9343750 General Use 1591 802.9406250 802.94375 General Use 1591 802.9406250 802.94375 General Use 1592 802.9468750 General Use 1593 802.95625 802.96250 General Use 1593 802.9531250 802.95625 802.96250 General Use 1594 802.9531250 802.95625 802.96250 General Use 1594 802.9531250 802.95625 802.96250 General Use 1594 802.9593750 General Use 1596 802.9718750 General Use 1596 802.9718750 General Use 1596 802.9718750 General Use 1596 802.9718750 General Use 1597 802.9718750 General Use 1598 802.9843750 General Use 1598 802.9843750 General Use 1598 802.9843750 General Use 1598 802.9843750 General Use 1598 802.9906250 802.99375 General Use 1599 802.9906250 802.99375 General Use 1600 802.9968750 General Use 1601 803.0031250 803.00625 803.01250 Interoperability 1601 803.0031250 803.00625 803.01250 Interoperability 1602 803.0093750 Interoperability 1604 803.0031875 General Use Floating 1604 803	628	772.921875			General Use	1588	802.9218750			General Use
1591 802.9406250 802.94375 General Use 1591 802.9406250 802.94375 General Use 1592 802.9468750 General Use 1593 802.9531250 802.96250 General Use 1593 802.9531250 802.96250 General Use 1594 802.9593750 General Use 1595 802.968750 General Use 1596 802.96875 General Use 1596 802.9718750 General Use 1597 802.9718750 General Use 1597 802.9718750 General Use 1598 802.98125 802.98750 General Use 1598 802.9843750 General Use 1599 802.9906250 802.99375 General Use 1600 802.9968750 General Use 1600 802.9968750 General Use 1600 802.9968750 General Use 1600 803.0031250 803.01250 Interoperability 1602 803.003750 Interoperability 1604 803.0031550 Received Interoperability 1604 803.01875 General Use Floating Received Interoperability 1604 803.01875 General	629	772.928125	772.93125	772.93750	General Use	1589	802.9281250	802.93125	802.93750	General Use
632 772.946875 General Use 1592 802.9468750 General Use 633 772.953125 772.95625 772.96250 General Use 1593 802.9531250 802.95625 802.96250 General Use 634 772.959375 General Use 1594 802.9593750 General Use 635 772.965625 772.96875 General Use 1595 802.9656250 802.96875 General Use 636 772.971875 General Use 1596 802.9718750 General Use 637 772.978125 772.98750 General Use 1597 802.9781250 802.98125 802.98750 General Use 638 772.984375 General Use 1598 802.9843750 General Use 1598 802.9843750 General Use 640 772.996875 General Use 1599 802.9968750 General Use General Use 641 773.003125 773.01250 Interoperability 1600 802.9968750 803.01250 Interoperability 642	630	772.934375			General Use	1590	802.9343750			General Use
633 772.953125 772.95625 772.96250 General Use 1593 802.9531250 802.95625 802.96250 General Use 634 772.959375 General Use 1594 802.9593750 General Use 635 772.965625 772.96875 General Use 1595 802.9656250 802.96875 General Use 636 772.978125 772.98125 772.98750 General Use 1596 802.9781250 802.98125 802.98750 General Use 638 772.984375 General Use 1598 802.9781250 802.98750 General Use 639 772.996875 General Use 1598 802.9843750 General Use 640 772.996875 General Use 1599 802.9906250 802.99375 General Use 641 773.003125 773.01250 Interoperability 1600 802.9968750 S03.00625 803.01250 Interoperability 642 773.00375 Interoperability 1602 803.003750 S03.01250 Interoperability	631	772.940625	772.94375		General Use	1591	802.9406250	802.94375		General Use
634 772.959375 General Use 1594 802.9593750 General Use 635 772.965625 772.96875 General Use 1595 802.9656250 802.96875 General Use 636 772.978175 General Use 1596 802.9718750 General Use 637 772.978125 772.98125 772.98750 General Use 1597 802.9781250 802.98125 802.98750 General Use 638 772.984375 General Use 1598 802.9843750 General Use General Use 640 772.996875 General Use 1599 802.9906250 802.99375 General Use 641 773.003125 773.01250 Interoperability 1601 803.0031250 803.01250 Interoperability 643 773.015625 773.01875 General Use - Floating Allotment 1603 803.0156250 803.01875 General Use - Floating Allotment 644 773.021875 General Use - Floating Allotment 1604 803.0218750 General Use - Floating Allotment	632	772.946875			General Use	1592	802.9468750			General Use
635 772.965625 772.96875 General Use 1595 802.9656250 802.96875 General Use 636 772.971875 General Use 1596 802.9718750 General Use 637 772.978125 772.98125 772.98750 General Use 1597 802.9781250 802.98125 802.98750 General Use 638 772.984375 General Use 1598 802.9843750 General Use 639 772.990625 772.99375 General Use 1599 802.9906250 802.99375 General Use 640 772.996875 General Use 1600 802.9968750 General Use 641 773.003125 773.01250 Interoperability 1601 803.0031250 803.00625 803.01250 Interoperability 643 773.015625 773.01875 General Use – Floating Allotment 1603 803.01875 General Use – Floating Allotment 644 773.021875 General Use – Floating Allotment 1604 803.0218750 General Use – Floating	633	772.953125	772.95625	772.96250	General Use	1593	802.9531250	802.95625	802.96250	General Use
636 772.971875 General Use 1596 802.9718750 General Use 637 772.978125 772.98125 772.98750 General Use 1597 802.9781250 802.98125 802.98750 General Use 638 772.984375 General Use 1598 802.9843750 General Use 639 772.990625 772.99375 General Use 1599 802.9906250 802.99375 General Use 640 772.996875 General Use 1600 802.9968750 General Use 641 773.003125 773.01250 Interoperability 1601 803.0031250 803.00625 803.01250 Interoperability 643 773.015625 773.01875 General Use – Floating Allotment 1603 803.0156250 803.01875 General Use – Floating Allotment 644 773.021875 General Use – Floating 1604 803.0218750 General Use – Floating	634	772.959375			General Use	1594	802.9593750			General Use
637 772.978125 772.98125 772.98750 General Use 1597 802.9781250 802.98125 802.98750 General Use 638 772.984375 General Use 1598 802.9843750 General Use 639 772.990625 772.99375 General Use 1599 802.9906250 802.99375 General Use 640 772.996875 General Use 1600 802.9968750 General Use 641 773.003125 773.01250 Interoperability 1601 803.0031250 803.01250 Interoperability 642 773.009375 Interoperability 1602 803.0093750 Interoperability 643 773.015625 773.01875 General Use – Floating Allotment 1603 803.0156250 803.01875 General Use – Floating Allotment 644 773.021875 General Use – Floating 1604 803.0218750 General Use – Floating	635	772.965625	772.96875		General Use	1595	802.9656250	802.96875		General Use
638 772.984375 General Use 1598 802.9843750 General Use 639 772.990625 772.99375 General Use 1599 802.9906250 802.99375 General Use 640 772.996875 General Use 1600 802.9968750 General Use 641 773.003125 773.01250 Interoperability 1601 803.0031250 803.01250 Interoperability 642 773.009375 Interoperability 1602 803.0093750 Interoperability 643 773.015625 773.01875 General Use – Floating Allotment 1603 803.0156250 803.01875 General Use – Floating Allotment 644 773.021875 General Use – Floating Allotment 1604 803.0218750 General Use – Floating Allotment	636	772.971875			General Use	1596	802.9718750			General Use
639 772.990625 772.99375 General Use 1599 802.9906250 802.99375 General Use 640 772.996875 General Use 1600 802.9968750 General Use 641 773.003125 773.01250 Interoperability 1601 803.0031250 803.00625 803.01250 Interoperability 642 773.009375 Interoperability 1602 803.0093750 Interoperability 643 773.015625 773.01875 General Use – Floating Allotment 1603 803.0156250 803.01875 General Use – Floating Allotment 644 773.021875 General Use – Floating 1604 803.0218750 General Use – Floating	637	772.978125	772.98125	772.98750	General Use	 1597	802.9781250	802.98125	802.98750	General Use
640 772.996875 General Use 1600 802.9968750 General Use 641 773.003125 773.01250 Interoperability 1601 803.0031250 803.00625 803.01250 Interoperability 642 773.009375 Interoperability 1602 803.0093750 Interoperability 643 773.015625 773.01875 General Use – Floating Allotment 1603 803.0156250 803.01875 General Use – Floating Allotment 644 773.021875 General Use – Floating 1604 803.0218750 General Use – Floating	638	772.984375			General Use	1598	802.9843750			General Use
641 773.003125 773.00625 773.01250 Interoperability 1601 803.0031250 803.00625 803.01250 Interoperability 642 773.009375 Interoperability 1602 803.0093750 Interoperability 643 773.015625 773.01875 General Use – Floating Allotment 1603 803.0156250 803.01875 General Use – Floating Allotment 644 773.021875 General Use – Floating 1604 803.0218750 General Use – Floating	639	772.990625	772.99375		General Use	1599	802.9906250	802.99375		General Use
642 773.009375 Interoperability 1602 803.0093750 Interoperability 643 773.015625 773.01875 General Use – Floating Allotment 1603 803.0156250 803.01875 General Use – Floating Allotment 644 773.021875 General Use – Floating 1604 803.0218750 General Use – Floating	640	772.996875			General Use	 1600	802.9968750			General Use
643 773.015625 773.01875 General Use – Floating Allotment 1603 803.0156250 803.01875 General Use – Floating Allotment 1604 803.0218750 General Use – Floating Ge	641	773.003125	773.00625	773.01250	Interoperability	1601	803.0031250	803.00625	803.01250	Interoperability
644 773.013025 773.01875 Allotment 1003 803.0130250 803.01875 Allotment General Use – Floating 1604 803.0130250 General Use – Floating	642	773.009375			Interoperability	1602	803.0093750			Interoperability
	643	773.015625	773.01875			 1603	803.0156250	803.01875		
Auditorit	644	773.021875			General Use – Floating Allotment	1604	803.0218750			General Use – Floating Allotment

645	773.028125	773.03125	773.03750	State license	1605	803.0281250	803.03125	803.03750	State license
646	773.034375			State license	1606	803.0343750			State license
647	773.040625	773.04375		State license	1607	803.0406250	803.04375		State license
648	773.046875			State license	1608	803.0468750			State license
649	773.053125	773.05625	773.06250	State license	1609	803.0531250	803.05625	803.06250	State license
650	773.059375			State license	1610	803.0593750			State license
651	773.065625	773.06875		State license	1611	803.0656250	803.06875		State license
652	773.071875			State license	1612	803.0718750			State license
653	773.078125	773.08125	773.08750	State license	1613	803.0781250	803.08125	803.08750	State license
654	773.084375			State license	1614	803.0843750			State license
655	773.090625	773.09375		State license	1615	803.0906250	803.09375		State license
656	773.096875			State license	1616	803.0968750			State license
657	773.103125	773.10625	773.11250	Interoperability	1617	803.1031250	803.10625	803.11250	Interoperability
658	773.109375			Interoperability	1618	803.1093750			Interoperability
659	773.115625	773.11875		Air-Ground	1619	803.1156250	803.11875		Air-Ground
660	773.121875			Air-Ground	1620	803.1218750			Air-Ground
661	773.128125	773.13125	773.13750	General Use	1621	803.1281250	803.13125	803.13750	General Use
662	773.134375			General Use	1622	803.1343750			General Use
663	773.140625	773.14375		General Use	1623	803.1406250	803.14375		General Use
664	773.146875			General Use	1624	803.1468750			General Use
665	773.153125	773.15625	773.16250	General Use	1625	803.1531250	803.15625	803.16250	General Use
666	773.159375			General Use	1626	803.1593750			General Use
667	773.165625	773.16875		General Use	1627	803.1656250	803.16875		General Use
668	773.171875			General Use	1628	803.1718750			General Use
669	773.178125	773.18125	773.18750	General Use	1629	803.1781250	803.18125	803.18750	General Use
670	773.184375			General Use	1630	803.1843750			General Use
671	773.190625	773.19375		General Use	1631	803.1906250	803.19375		General Use
672	773.196875			General Use	1632	803.1968750			General Use
673	773.203125	773.20625	773.21250	General Use	1633	803.2031250	803.20625	803.21250	General Use
674	773.209375			General Use	1634	803.2093750			General Use
675	773.215625	773.21875		General Use	1635	803.2156250	803.21875		General Use
_					 _				

17.3 17.3 221675 77.3 23125 23125	070	770 004075					4000	000 0040750			2
1638 803.244375 Ceneral Use Ceneral Use 1639 803.244375 Ceneral Use 1640 803.244375 Ceneral Use 1640 803.244675 Ceneral Use 1640 803.246675 Record Use Re	676	773.221875			General Use		1636	803.2218750			General Use
1639 173,240625 173,24375 General Use	677	773.228125	773.23125	773.23750	General Use		1637	803.2281250	803.23125	803.23750	General Use
Record Use Rec	678	773.234375			General Use		1638	803.2343750			General Use
1641 1642 1642 1643 1644 1645	679	773.240625	773.24375		General Use		1639	803.2406250	803.24375		General Use
	680	773.246875			General Use		1640	803.2468750			General Use
	681	773.253125	773.25625	773.26250	I/O Nationwide Ca	=	1641	803.2531250	803.25625	803.26250	I/O Nationwide Call
1645 173,271875	682	773.259375			I/O Nationwide Ca	II	1642	803.2593750			I/O Nationwide Call
1644 173.2716175 173.28125 173.28125 173.28125 173.28125 173.28125 173.28125 173.28125 173.28125 173.28125 173.28125 173.28125 173.28125 173.28125 173.28125 173.29375 1648 16	683	773.265625	773.26875				1643	803.2656250	803.26875		<u> </u>
State license 1646 803.2843750 State license 1647 803.2906250 803.29375 State license 1648 803.2968750 State license 1649 803.3031250 803.30625 803.31250 State license 1650 803.3093750 State license 1650 803.3093750 State license 1651 803.3165250 803.31250 State license 1652 803.3218750 State license 1652 803.3218750 State license 1653 803.3281250 803.31250 State license 1653 803.3281250 803.31250 State license 1652 803.3218750 State license 1653 803.3281250 803.33125 803.33750 State license 1654 803.3281250 803.33125 803.33750 State license 1655 803.3406250 803.34175 State license 1656 803.3406250 803.34175 State license 1656 803.3406250 803.34175 State license 1657 803.3406250 803.34175 State license 1658 803.3406250 803.34175 State license 1658 803.3593750 State license 1659 803.366250 803.36875 State license	684	773.271875			0		1644	803.2718750			
687 773.290625 773.29375 State license 1647 803.2906250 803.29375 State license 688 773.296875 State license 1648 803.2968750 State license State license 689 773.30125 773.31250 State license 1649 803.3031250 803.31250 813 tate license 690 773.315625 773.31875 State license 1651 803.3165250 803.31875 State license 692 773.321875 State license 1652 803.3218750 803.33125 State license 693 773.328125 773.33125 773.33750 State license 1653 803.3281250 803.33125 803.33750 State license 694 773.346625 773.34375 State license 1654 803.343750 803.34375 State license 695 773.346675 State license 1655 803.3406250 803.34375 State license 697 773.353125 773.36250 773.36250 Interoperability 1656 803.34	685	773.278125	773.28125	773.28750	State license		1645	803.2781250	803.28125	803.28750	State license
1688 773,296875 773,30625 773,31250 State license 1648 803,2968750 803,31250 State license 1650 803,3031250 803,31250 State license 1651 803,303750 State license 1651 803,31875 State license 1651 803,31875 State license 1652 803,3218750 State license 1653 803,3218750 State license 1653 803,3218750 State license 1653 803,3218750 State license 1653 803,321250 803,331250 803,331250 State license 1653 803,3218750 State license 1654 803,3218750 State license 1655 803,3218750 State license 1655 803,3218750 State license 1656 803,3343750 State license 1656 803,3468750 State license 1656 803,3718750 State license 1656 803,3718750 State license 1656 803,3718750 State license 1656 803,3718750 State license 1656 803,3468750 State license 1656 803,3718750 State license 1656 803,37187	686	773.284375			State license		1646	803.2843750			State license
1649 803.303125 803.31250 State license 1650 803.3031250 803.31250 State license 1650 803.3031250 803.31250 State license 1651 803.3156250 803.31250 State license 1651 803.3156250 803.31250 State license 1652 803.31875 State license 1653 803.3281250 803.31250 State license 1653 803.3281250 803.31250 State license 1653 803.3281250 803.31250 State license 1653 803.3281250 803.33125 803.33750 State license 1653 803.3281250 803.33125 803.33750 State license 1654 803.3281250 803.33125 803.33750 State license 1655 803.3468750 State license 1656 803.3468750 State license 1656 803.3468750 State license 1658 803.3531250 803.3525 803.36250 Interoperability 1658 803.3531250 803.36250 Interoperability 1658 803.3531250 803.36250 Interoperability 1659 803.366250 803.38750 State license 1660 803.3718750 State license	687	773.290625	773.29375		State license		1647	803.2906250	803.29375		State license
1650 803.3093750 State license 1651 803.3156250 803.31875 State license 1652 803.31875 State license 1653 803.321875 State license 1653 803.321875 State license 1653 803.321875 State license 1653 803.321875 State license 1654 803.321875 803.33125 803.33750 State license 1653 803.3218750 State license 1654 803.3218750 State license 1654 803.33125 803.33125 803.33750 State license 1655 803.340750 State license 1656 803.340750 State license 1656 803.3408750 State license 1657 803.353125 803.3525 803.36250 Interoperability 1657 803.3531250 803.35625 803.36250 Interoperability 1658 803.3593750 Interoperability 1659 803.366525 803.36250 Recoperability 1659 803.366525 803.36875 General Use - Floating Allotment 1660 803.3718750 Record Use 1660 803.3718750 General Use 1660 803.3718750 General Use 1660 803.3718750 General Use 1660 803.3718750 General Use 1660 803.3906250 803.390750 General Use 1660 803.3906250 803.390750 General Use 1660 803.3908750 General Use 1660 803.4031250 803.40625 803.41250 General Us	688	773.296875			State license		1648	803.2968750			State license
1651 803.315625 803.31875 State license 1652 803.321875 State license 1652 803.321875 State license 1653 803.321875 803.33750 State license 1653 803.32125 803.33125 803.33750 State license 1654 803.328125 803.33125 803.33750 State license 1655 803.340625 803.34375 State license 1655 803.340625 803.34375 State license 1656 803.3468750 State license 1656 803.3468750 State license 1656 803.3468750 State license 1657 803.35125 803.35625 803.36250 Interoperability 1658 803.3593750 Interoperability 1658 803.3593750 Interoperability 1658 803.378125 803.36625 803.36875 State license 1656 803.378125 803.36625 803.36875 State license 1658 803.378125 803.36625 803.36875 State license 1658 803.378125 803.38675 State license 1658 803.378125 803.38625 803.3662	689	773.303125	773.30625	773.31250	State license		1649	803.3031250	803.30625	803.31250	State license
1652 803.321875 State license 1653 803.321875 803.33125 803.3375 State license 1654 803.321875 803.33125 803.3375 State license 1655 803.34375 State license 1656 803.340625 803.340625 803.36250 Interoperability 1657 803.353125 803.35625 803.36250 Interoperability 1658 803.359375 State license 1656 803.359375 State license 1657 803.353125 803.35625 803.36250 Interoperability 1658 803.359375 State license 1659 803.35625 803.36250 Interoperability 1658 803.359375 State license 1660 803.371875 State licen	690	773.309375			State license		1650	803.3093750			State license
1653 803.328125 803.33750 State license 1654 803.334375 State license 1655 803.3406250 803.34375 State license 1655 803.3406250 803.34375 State license 1656 803.3406250 803.35025 803.36250 State license 1657 803.3531250 803.35025 803.36250 Interoperability 1658 803.3593750 Interoperability 1658 803.3593750 Interoperability 1659 803.366250 8	691	773.315625	773.31875		State license		1651	803.3156250	803.31875		State license
State license 1654 803.334375 State license 1655 803.3406250 803.34375 State license 1656 803.3406250 803.3406250 803.36250 State license 1656 803.3406250 803.3531250 803.3531250 803.3531250 803.3531250 803.35625 803.36250 Interoperability 1658 803.3531250 803.3531250 803.35625 803.36250 Interoperability 1658 803.3531250 803.3531250 803.365250 Interoperability 1658 803.3531250 803.366250 803.366250 803.366250 803.366250 803.366250 803.3666250 803	692	773.321875			State license		1652	803.3218750			State license
1655 803.340625 803.34375 State license 1656 803.340625 803.34375 State license 1656 803.340625 803.34375 State license 1656 803.346875 State license 1657 803.353125 803.35525 803.3625 803.3625 Interoperability 1658 803.359375 State license 1658 803.359375 State license 1656 803.346875 803.35525 803.3625 803.3625 Interoperability 1658 803.359375 State license 1658 803.359375 State license 1658 803.359375 State license 1658 803.359375 803.35525 803.3625 803.3	693	773.328125	773.33125	773.33750	State license		1653	803.3281250	803.33125	803.33750	State license
1656 803.346875 State license 1656 803.346875 State license 1656 803.346875 State license 1657 803.353125 803.35625 803.3625 803.3625 Interoperability 1658 803.359375 Interoperability 1659 803.365625 803.36875 General Use — Floating Allotment 1660 803.371875 General Use — Floating Allotment 1660 803.371875 Solution 1661 803.378125 803.38125 803.3875 General Use 1661 803.378125 803.3875 General Use 1662 803.384375 General Use 1663 803.390625 803.39375 General Use 1664 803.396875 General Use 1664 803.396875 General Use 1665 803.403125 803.40625 803.41250 General Use 1665 803.403125 803.40625 803.40625 803.41250 General Use 1665 803.403125 803.40625 803.41250 General Use 1665 803.403125 803.40625 803.40625 803.40625 803.40625 803.40625 803.40625 803.40625 803.40625 803.40625 803.40625 803.40625 803.40625 803.40	694	773.334375			State license		1654	803.3343750			State license
1657 1658 1659	695	773.340625	773.34375		State license		1655	803.3406250	803.34375		State license
698 773.359375 Interoperability 1658 803.3593750 Interoperability 699 773.365625 773.36875 General Use – Floating Allotment 1659 803.3656250 803.36875 General Use – Floating Allotment 700 773.371875 General Use – Floating Allotment 1660 803.3718750 General Use – Floating Allotment 701 773.384375 General Use 1661 803.3781250 803.38750 General Use 703 773.390625 773.39375 General Use 1662 803.3843750 General Use 704 773.396875 General Use 1664 803.3906250 803.39375 General Use 705 773.403125 773.40625 773.41250 General Use 1665 803.4031250 803.40625 803.41250 General Use	696	773.346875			State license		1656	803.3468750			State license
699 773.365625 773.36875 General Use – Floating Allotment 1659 803.3656250 803.36875 General Use – Floating Allotment 700 773.371875 General Use – Floating Allotment 1660 803.3718750 General Use – Floating Allotment 701 773.378125 773.38125 773.38750 General Use 1661 803.3781250 803.38125 803.38750 General Use 702 773.384375 General Use 1662 803.3843750 General Use General Use 703 773.390625 773.39375 General Use 1663 803.3906250 803.39375 General Use 704 773.3906875 General Use 1664 803.3906250 803.40625 803.41250 General Use 705 773.403125 773.40625 773.41250 General Use 1665 803.4031250 803.40625 803.41250 General Use	697	773.353125	773.35625	773.36250	Interoperability		1657	803.3531250	803.35625	803.36250	Interoperability
699 773.360525 773.36675 Allotment 1659 803.360525 803.36075 Allotment 700 773.371875 General Use – Floating Allotment 1660 803.3718750 General Use – Floating Allotment 701 773.378125 773.38125 773.38750 General Use 1661 803.3781250 803.38125 803.38750 General Use 702 773.390625 773.39375 General Use 1662 803.3906250 803.39375 General Use 704 773.396875 General Use 1664 803.3968750 General Use 705 773.403125 773.41250 General Use 1665 803.4031250 803.41250 General Use	698	773.359375			Interoperability		1658	803.3593750			Interoperability
700 773.371673 Allotment 1660 803.3716750 Allotment 701 773.378125 773.38125 773.38750 General Use 1661 803.3781250 803.38125 803.38750 General Use 702 773.384375 General Use 1662 803.3843750 General Use General Use 704 773.396875 General Use 1664 803.3968750 General Use 705 773.403125 773.40625 773.41250 General Use 1665 803.4031250 803.40625 803.41250 General Use	699	773.365625	773.36875				1659	803.3656250	803.36875		
702 773.384375 General Use 1662 803.3843750 General Use General Use 703 773.390625 773.39375 General Use 1663 803.3906250 803.39375 General Use 704 773.396875 General Use 1664 803.3968750 General Use 705 773.403125 773.40625 773.41250 General Use 1665 803.4031250 803.40625 803.41250 General Use	700	773.371875					1660	803.3718750			General Use – Floating Allotment
703 773.390625 773.39375 General Use 1663 803.3906250 803.39375 General Use 704 773.396875 General Use 1664 803.3968750 General Use 705 773.403125 773.40625 773.41250 General Use 1665 803.4031250 803.40625 803.41250 General Use	701	773.378125	773.38125	773.38750	General Use		1661	803.3781250	803.38125	803.38750	General Use
704 773.396875 General Use 1664 803.3968750 General Use General Use 705 773.403125 773.40625 773.41250 General Use 1665 803.4031250 803.40625 803.41250 General Use	702	773.384375			General Use		1662	803.3843750			General Use
705 773.403125 773.40625 773.41250 General Use 1665 803.4031250 803.40625 803.41250 General Use	703	773.390625	773.39375		General Use		1663	803.3906250	803.39375		General Use
	704	773.396875			General Use		1664	803.3968750			General Use
706 773.409375 General Use 1666 803.4093750 General Use	705	773.403125	773.40625	773.41250	General Use		1665	803.4031250	803.40625	803.41250	General Use
	706	773.409375			General Use		1666	803.4093750			General Use

707	773.415625	773.41875		General Use		1667	803.4156250	803.41875		General Use
708	773.421875			General Use		1668	803.4218750			General Use
709	773.428125	773.43125	773.43750	General Use		1669	803.4281250	803.43125	803.43750	General Use
710	773.434375			General Use		1670	803.4343750			General Use
711	773.440625	773.44375		General Use		1671	803.4406250	803.44375		General Use
712	773.446875			General Use		1672	803.4468750			General Use
713	773.453125	773.45625	773.46250	General Use		1673	803.4531250	803.45625	803.46250	General Use
714	773.459375			General Use		1674	803.4593750			General Use
715	773.465625	773.46875		General Use		1675	803.4656250	803.46875		General Use
716	773.471875			General Use		1676	803.4718750			General Use
717	773.478125	773.48125	773.48750	General Use		1677	803.4781250	803.48125	803.48750	General Use
718	773.484375			General Use		1678	803.4843750			General Use
719	773.490625	773.49375		General Use		1679	803.4906250	803.49375		General Use
720	773.496875			General Use		1680	803.4968750			General Use
721	773.503125	773.50625	773.51250	Interoperability		1681	803.5031250	803.50625	803.51250	Interoperability
722	773.509375			Interoperability		1682	803.5093750			Interoperability
723	773.515625	773.51875		General Use – Floating Allotment		1683	803.5156250	803.51875		General Use – Floating Allotment
724	773.521875			General Use – Floating Allotment		1684	803.5218750			General Use – Floating Allotment
725	773.528125	773.53125	773.53750	State license		1685	803.5281250	803.53125	803.53750	State license
726	773.534375			State license		1686	803.5343750			State license
727	773.540625	773.54375		State license		1687	803.5406250	803.54375		State license
728	773.546875			State license		1688	803.5468750			State license
729	773.553125	773.55625	773.56250	State license		1689	803.5531250	803.55625	803.56250	State license
730	773.559375			State license		1690	803.5593750			State license
731	773.565625	773.56875		State license		1691	803.5656250	803.56875		State license
732	773.571875			State license		1692	803.5718750			State license
733	773.578125	773.58125	773.58750	State license		1693	803.5781250	803.58125	803.58750	State license
734	773.584375			State license		1694	803.5843750			State license
735	773.590625	773.59375		State license		1695	803.5906250	803.59375		State license
736	773.596875			State license		1696	803.5968750			State license
737	773.603125	773.60625	773.61250	Interoperability		1697	803.6031250	803.60625	803.61250	Interoperability
					_					

738	773.609375			Interoperability	1698	803.6093750			Interoperability
739	773.615625	773.61875		Air-Ground	1699	803.6156250	803.61875		Air-Ground
740	773.621875			Air-Ground	1700	803.6218750			Air-Ground
741	773.628125	773.63125	773.63750	General Use	1701	803.6281250	803.63125	803.63750	General Use
742	773.634375			General Use	1702	803.6343750			General Use
743	773.640625	773.64375		General Use	1703	803.6406250	803.64375		General Use
744	773.646875			General Use	1704	803.6468750			General Use
745	773.653125	773.65625	773.66250	General Use	1705	803.6531250	803.65625	803.66250	General Use
746	773.659375			General Use	1706	803.6593750			General Use
747	773.665625	773.66875		General Use	1707	803.6656250	803.66875		General Use
748	773.671875			General Use	1708	803.6718750			General Use
749	773.678125	773.68125	773.68750	General Use	1709	803.6781250	803.68125	803.68750	General Use
750	773.684375			General Use	1710	803.6843750			General Use
751	773.690625	773.69375		General Use	1711	803.6906250	803.69375		General Use
752	773.696875			General Use	1712	803.6968750			General Use
753	773.703125	773.70625	773.71250	General Use	1713	803.7031250	803.70625	803.71250	General Use
754	773.709375			General Use	1714	803.7093750			General Use
755	773.715625	773.71875		General Use	1715	803.7156250	803.71875		General Use
756	773.721875			General Use	1716	803.7218750			General Use
757	773.728125	773.73125	773.73750	General Use	1717	803.7281250	803.73125	803.73750	General Use
758	773.734375			General Use	1718	803.7343750			General Use
759	773.740625	773.74375		General Use	1719	803.7406250	803.74375		General Use
760	773.746875			General Use	1720	803.7468750			General Use
761	773.753125	773.75625	773.76250	Interoperability	1721	803.7531250	803.75625	803.76250	Interoperability
762	773.759375			Interoperability	1722	803.7593750			Interoperability
763	773.765625	773.76875		General Use – Floating Allotment	1723	803.7656250	803.76875		General Use – Floating Allotment
764	773.771875			General Use – Floating Allotment	1724	803.7718750			General Use – Floating Allotment
765	773.778125	773.78125	773.78750	State license	1725	803.7781250	803.78125	803.78750	State license
766	773.784375			State license	1726	803.7843750			State license
767	773.790625	773.79375		State license	1727	803.7906250	803.79375		State license
768	773.796875			State license	1728	803.7968750			State license

769	773.803125	773.80625	773.81250	State license	1729	803.8031250	803.80625	803.81250	State license
770	773.809375			State license	1730	803.8093750			State license
771	773.815625	773.81875		State license	1731	803.8156250	803.81875		State license
772	773.821875			State license	1732	803.8218750			State license
773	773.828125	773.83125	773.83750	State license	1733	803.8281250	803.83125	803.83750	State license
774	773.834375			State license	1734	803.8343750			State license
775	773.840625	773.84375		State license	1735	803.8406250	803.84375		State license
776	773.846875			State license	1736	803.8468750			State license
777	773.853125	773.85625	773.86250	Interoperability	1737	803.8531250	803.85625	803.86250	Interoperability
778	773.859375			Interoperability	1738	803.8593750			Interoperability
779	773.865625	773.86875		General Use – Floating Allotment	1739	803.8656250	803.86875		General Use – Floating Allotment
780	773.871875			General Use – Floating Allotment	1740	803.8718750			General Use – Floating Allotment
781	773.878125	773.88125	773.88750	General Use	1741	803.8781250	803.88125	803.88750	General Use
782	773.884375			General Use	1742	803.8843750			General Use
783	773.890625	773.89375		General Use	1743	803.8906250	803.89375		General Use
784	773.896875			General Use	1744	803.8968750			General Use
785	773.903125	773.90625	773.91250	General Use	1745	803.9031250	803.90625	803.91250	General Use
786	773.909375			General Use	1746	803.9093750			General Use
787	773.915625	773.91875		General Use	1747	803.9156250	803.91875		General Use
788	773.921875			General Use	1748	803.9218750			General Use
789	773.928125	773.93125	773.93750	General Use	1749	803.9281250	803.93125	803.93750	General Use
790	773.934375			General Use	1750	803.9343750			General Use
791	773.940625	773.94375		General Use	1751	803.9406250	803.94375		General Use
792	773.946875			General Use	1752	803.9468750			General Use
793	773.953125	773.95625	773.96250	General Use	1753	803.9531250	803.95625	803.96250	General Use
794	773.959375			General Use	1754	803.9593750			General Use
795	773.965625	773.96875		General Use	1755	803.9656250	803.96875		General Use
796	773.971875			General Use	1756	803.9718750			General Use
797	773.978125	773.98125	773.98750	General Use	1757	803.9781250	803.98125	803.98750	General Use
798	773.984375			General Use	1758	803.9843750			General Use
799	773.990625	773.99375		General Use	1759	803.9906250	803.99375		General Use

800	773.996875			General Use	1760	803.9968750			General Use
801	774.003125	774.00625	774.01250	Interoperability	1761	804.0031250	804.00625	804.01250	Interoperability
802	774.009375			Interoperability	1762	804.0093750			Interoperability
803	774.015625	774.01875		General Use – Floating Allotment	1763	804.0156250	804.01875		General Use – Floating Allotment
804	774.021875			General Use – Floating Allotment	1764	804.0218750			General Use – Floating Allotment
805	774.028125	774.03125	774.03750	State license	1765	804.0281250	804.03125	804.03750	State license
806	774.034375			State license	1766	804.0343750			State license
807	774.040625	774.04375		State license	1767	804.0406250	804.04375		State license
808	774.046875			State license	1768	804.0468750			State license
809	774.053125	774.05625	774.06250	State license	1769	804.0531250	804.05625	804.06250	State license
810	774.059375			State license	1770	804.0593750			State license
811	774.065625	774.06875		State license	1771	804.0656250	804.06875		State license
812	774.071875			State license	1772	804.0718750			State license
813	774.078125	774.08125	774.08750	State license	1773	804.0781250	804.08125	804.08750	State license
814	774.084375			State license	1774	804.0843750			State license
815	774.090625	774.09375		State license	1775	804.0906250	804.09375		State license
816	774.096875			State license	1776	804.0968750			State license
817	774.103125	774.10625	774.11250	Interoperability	1777	804.1031250	804.10625	804.11250	Interoperability
818	774.109375			Interoperability	1778	804.1093750			Interoperability
819	774.115625	774.11875		Air-Ground	1779	804.1156250	804.11875		Air-Ground
820	774.121875			Air-Ground	1780	804.1218750			Air-Ground
821	774.128125	774.13125	774.13750	General Use	1781	804.1281250	804.13125	804.13750	General Use
822	774.134375			General Use	1782	804.1343750			General Use
823	774.140625	774.14375		General Use	1783	804.1406250	804.14375		General Use
824	774.146875			General Use	1784	804.1468750			General Use
825	774.153125	774.15625	774.16250	General Use	1785	804.1531250	804.15625	804.16250	General Use
826	774.159375			General Use	1786	804.1593750			General Use
827	774.165625	774.16875		General Use	1787	804.1656250	804.16875		General Use
828	774.171875			General Use	1788	804.1718750			General Use
829	774.178125	774.18125	774.18750	General Use	1789	804.1781250	804.18125	804.18750	General Use
830	774.184375			General Use	1790	804.1843750			General Use

831	774.190625	774.19375		General Use		1791	804.1906250	804.19375		General Use
832	774.196875			General Use		1792	804.1968750			General Use
833	774.203125	774.20625	774.21250	General Use		1793	804.2031250	804.20625	804.21250	General Use
834	774.209375			General Use		1794	804.2093750			General Use
835	774.215625	774.21875		General Use		1795	804.2156250	804.21875		General Use
836	774.221875			General Use		1796	804.2218750			General Use
837	774.228125	774.23125	774.23750	General Use		1797	804.2281250	804.23125	804.23750	General Use
838	774.234375			General Use		1798	804.2343750			General Use
839	774.240625	774.24375		General Use		1799	804.2406250	804.24375		General Use
840	774.246875			General Use		1800	804.2468750			General Use
841	774.253125	774.25625	774.26250	Interoperability		1801	804.2531250	804.25625	804.26250	Interoperability
842	774.259375			Interoperability		1802	804.2593750			Interoperability
843	774.265625	774.26875		General Use – Floating Allotment		1803	804.2656250	804.26875		General Use – Floating Allotment
844	774.271875			General Use – Floating Allotment		1804	804.2718750			General Use – Floating Allotment
845	774.278125	774.28125	774.28750	State license		1805	804.2781250	804.28125	804.28750	State license
846	774.284375			State license		1806	804.2843750			State license
847	774.290625	774.29375		State license		1807	804.2906250	804.29375		State license
848	774.296875			State license		1808	804.2968750			State license
849	774.303125	774.30625	774.31250	State license		1809	804.3031250	804.30625	804.31250	State license
850	774.309375			State license		1810	804.3093750			State license
851	774.315625	774.31875		State license		1811	804.3156250	804.31875		State license
852	774.321875			State license		1812	804.3218750			State license
853	774.328125	774.33125	774.33750	State license		1813	804.3281250	804.33125	804.33750	State license
854	774.334375			State license		1814	804.3343750			State license
855	774.340625	774.34375		State license		1815	804.3406250	804.34375		State license
856	774.346875			State license		1816	804.3468750			State license
857	774.353125	774.35625	774.36250	Interoperability		1817	804.3531250	804.35625	804.36250	Interoperability
858	774.359375			Interoperability		1818	804.3593750			Interoperability
859	774.365625	774.36875		General Use – Floating Allotment		1819	804.3656250	804.36875		General Use – Floating Allotment
860	774.371875			General Use – Floating Allotment		1820	804.3718750			General Use – Floating Allotment
861	774.378125	774.38125	774.38750	General Use		1821	804.3781250	804.38125	804.38750	General Use
					_					

						.				
862	774.384375			General Use		1822	804.3843750			General Use
863	774.390625	774.39375		General Use		1823	804.3906250	804.39375		General Use
864	774.396875			General Use		1824	804.3968750			General Use
865	774.403125	774.40625	774.41250	General Use		1825	804.4031250	804.40625	804.41250	General Use
866	774.409375			General Use		1826	804.4093750			General Use
867	774.415625	774.41875		General Use		1827	804.4156250	804.41875		General Use
868	774.421875			General Use		1828	804.4218750			General Use
869	774.428125	774.43125	774.43750	General Use		1829	804.4281250	804.43125	804.43750	General Use
870	774.434375			General Use		1830	804.4343750			General Use
871	774.440625	774.44375		General Use		1831	804.4406250	804.44375		General Use
872	774.446875			General Use		1832	804.4468750			General Use
873	774.453125	774.45625	774.46250	General Use		1833	804.4531250	804.45625	804.46250	General Use
874	774.459375			General Use		1834	804.4593750			General Use
875	774.465625	774.46875		General Use		1835	804.4656250	804.46875		General Use
876	774.471875			General Use		1836	804.4718750			General Use
877	774.478125	774.48125	774.48750	General Use		1837	804.4781250	804.48125	804.48750	General Use
878	774.484375			General Use		1838	804.4843750			General Use
879	774.490625	774.49375		General Use		1839	804.4906250	804.49375		General Use
880	774.496875			General Use		1840	804.4968750			General Use
881	774.503125	774.50625	774.51250	Interoperability		1841	804.5031250	804.50625	804.51250	Interoperability
882	774.509375			Interoperability		1842	804.5093750			Interoperability
883	774.515625	774.51875		General Use – Floating Allotment		1843	804.5156250	804.51875		General Use – Floating Allotment
884	774.521875			General Use – Floating Allotment		1844	804.5218750			General Use – Floating Allotment
885	774.528125	774.53125	774.53750	State license		1845	804.5281250	804.53125	804.53750	State license
886	774.534375			State license		1846	804.5343750			State license
887	774.540625	774.54375		State license		1847	804.5406250	804.54375		State license
888	774.546875			State license		1848	804.5468750			State license
889	774.553125	774.55625	774.56250	State license		1849	804.5531250	804.55625	804.56250	State license
890	774.559375			State license		1850	804.5593750			State license
891	774.565625	774.56875		State license		1851	804.5656250	804.56875		State license
892	774.571875			State license		1852	804.5718750			State license
					_					

893	774.578125	774.58125	774.58750	State license		1853	804.5781250	804.58125	804.58750	State license
894	774.584375			State license		1854	804.5843750			State license
895	774.590625	774.59375		State license		1855	804.5906250	804.59375		State license
896	774.596875			State license		1856	804.5968750			State license
897	774.603125	774.60625	774.61250	Interoperability		1857	804.6031250	804.60625	804.61250	Interoperability
898	774.609375			Interoperability		1858	804.6093750			Interoperability
899	774.615625	774.61875		Air-Ground		1859	804.6156250	804.61875		Air-Ground
900	774.621875			Air-Ground		1860	804.6218750			Air-Ground
901	774.628125	774.63125	774.63750	General Use		1861	804.6281250	804.63125	804.63750	General Use
902	774.634375			General Use		1862	804.6343750			General Use
903	774.640625	774.64375		General Use		1863	804.6406250	804.64375		General Use
904	774.646875			General Use		1864	804.6468750			General Use
905	774.653125	774.65625	774.66250	General Use		1865	804.6531250	804.65625	804.66250	General Use
906	774.659375			General Use		1866	804.6593750			General Use
907	774.665625	774.66875		General Use		1867	804.6656250	804.66875		General Use
908	774.671875			General Use		1868	804.6718750			General Use
909	774.678125	774.68125	774.68750	General Use		1869	804.6781250	804.68125	804.68750	General Use
910	774.684375			General Use		1870	804.6843750			General Use
911	774.690625	774.69375		General Use		1871	804.6906250	804.69375		General Use
912	774.696875			General Use		1872	804.6968750			General Use
913	774.703125	774.70625	774.71250	General Use		1873	804.7031250	804.70625	804.71250	General Use
914	774.709375			General Use		1874	804.7093750			General Use
915	774.715625	774.71875		General Use		1875	804.7156250	804.71875		General Use
916	774.721875			General Use		1876	804.7218750			General Use
917	774.728125	774.73125	774.73750	General Use		1877	804.7281250	804.73125	804.73750	General Use
918	774.734375			General Use		1878	804.7343750			General Use
919	774.740625	774.74375		General Use		1879	804.7406250	804.74375		General Use
920	774.746875			General Use		1880	804.7468750			General Use
921	774.753125	774.75625	774.76250	I/O low speed data	a	1881	804.7531250	804.75625	804.76250	I/O low speed data
922	774.759375			I/O low speed data	a	1882	804.7593750			I/O low speed data
923	774.765625	774.76875		General Use – Floating Allotment		1883	804.7656250	804.76875		General Use – Floating Allotment

924 774.771875 774.78125 774.78125 774.78125 774.78125 774.78125 774.78125 774.78125 774.78125 774.78125 774.78125 774.78125 774.87375 Sale iscrees 1888 804.78125 804.88125 804.78125 804.78125 804.88125 804.78125 804.88125 804.88125 804.78125 804.88125										
1886 804.784375 State licenses 1888 804.79375 State licenses 1887 804.796250 804.79375 State licenses 1888 804.7968750 State licenses 1888 804.7968750 State licenses 1888 804.806250 804.81250 State licenses 1889 804.8031250 804.80265 804.81250 State licenses 1890 804.803750 State licenses 1890 804.803750 State licenses 1890 804.803750 State licenses 1890 804.81875 State licenses 1890 804.81875 State licenses 1890 804.81875 State licenses 1893 804.8218750 State licenses 1893 804.8281250 804.83125 804.83750 State licenses 1893 804.8281250 804.82852 804	924	774.771875			•	1884	804.7718750			
1887 1897	925	774.778125	774.78125	774.78750	State license	1885	804.7781250	804.78125	804.78750	State license
1888 804.796875 State license 1889 804.8031250 804.81250 State license 1889 804.8031250 804.81250 State license 1889 804.8031250 804.81250 State license 1889 804.8031250 804.81655 804.81250 State license 1889 804.8031250 804.81655 804.81675 State license 1889 804.8031750 State license 1889 804.8031750 State license 1889 804.8031250 804.81675 State license 1889 804.8031250 804.81675 State license 1889 804.8281250 804.81675 State license 1889 804.8281250 804.83750 State license 1889 804.8281250 804.85625 804.86250 Interspeability 1889 804.8381250 804.86250 Material License 1889 804.8281250 804.86250 Material License 1889 804.8281250 804.88750 State license 1889 804.8281250 804.86250 Material License 1889 804.8281250 804.86250 804.86250 Mat	926	774.784375			State license	1886	804.7843750			State license
1889 204.803125 274.80625 274.81250 State license 1899 804.8031250 804.80625 804.81250 State license 1890 804.803750 State license 1891 804.806250 804.81875 State license 1892 804.821250 804.81875 State license 1892 804.821250 804.83125 804.83750 State license 1893 804.821250 804.83125 804.83750 State license 1893 804.821250 804.83125 804.83750 State license 1893 804.821250 804.83125 804.83750 State license 1894 804.8343750 State license 1895 804.83125 804.83750 State license 1896 804.8468750 State license 1896 804.8468750 State license 1896 804.853125 804.83750 State license 1896 804.866250 804.8	927	774.790625	774.79375		State license	1887	804.7906250	804.79375		State license
1890 374.803375 State license 1890 304.8033750 State license 1891 304.8033750 State license 1892 304.81875 State license 1892 304.81875 State license 1893 304.8218750 State license 1894 304.834750 State license 1894 304.834750 State license 1895 304.834750 State license 1896 304.8406250 304.83750 State license 1896 304.8406250 304.83750 State license 1896 304.8406250 304.84375 State license 1896 304.8406250 304.84375 State license 1896 304.8406250 304.84375 State license 1896 304.8406250 304.866250 304.8625	928	774.796875			State license	1888	804.7968750			State license
1891 304.816625 774.81875 State license 1891 304.816625 804.81875 State license 1892 304.821875 State license 1893 304.821875 State license 1894 304.821875 304.8312	929	774.803125	774.80625	774.81250	State license	1889	804.8031250	804.80625	804.81250	State license
1892 804.821875	930	774.809375			State license	1890	804.8093750			State license
1893 804.828125 804.8375 State license 1894 804.834375 State license 1895 804.834375 State license 1896 804.846250 804.8475 State license 1896 804.846875 State license 1896 804.86625 804.8625	931	774.815625	774.81875		State license	1891	804.8156250	804.81875		State license
1894 804.834375 State license 1894 804.8343750 State license 1895 804.8406250 804.84375 State license 1896 804.8406250 804.84375 State license 1896 804.8406250 804.84375 State license 1896 804.8468750 State license 1896 804.8468750 State license 1896 804.8468750 State license 1897 804.8531250 804.85625 804.86250 Interoperability 1897 804.8531250 804.85625 804.86250 Interoperability 1898 804.8531250 804.85625 804.86250 Interoperability 1899 804.85631250 804.86875 State license 1896 804.8531250 804.85625 804.86250 Interoperability 1899 804.8531250 804.85625 804.86250 Interoperability 1899 804.856250 804.86875 State license 1890 804.8531250 804.85625 804.86250 Interoperability 1899 804.8531250 804.86875 State license 1896 804.8531250 804.85625 804.86250 Interoperability 1899 804.8531250 804.85625 804.86250 Interoperability 1899 804.856250 804.86875 State license 1890 804.8531250 804.865625 804.86250 Interoperability 1899 804.856250 804.86675 State license 1890 804.8531250 804.86250 Interoperability 1899 804.8531250 804.86675 State license 1890 804.8531250 804.86250 Interoperability 1899 804.8531250 804.86675 State license 1890 804.8531250 804.86675 State license 1890 804.8531250 804.86675 State license 1890 804.866250 804.86675 State license 1890 804.866250 804.86675 Interoperability 1899 804.866250 804.86675 State license 1890 804.8666250 804.86675 State license 1890 804.8666250 804.86675 State license 1890 804.8	932	774.821875			State license	1892	804.8218750			State license
1895 804.8406250 804.84375 State license 1895 804.8406250 804.84375 State license 1896 804.8468750 State license 1896 804.8468750 State license 1896 804.8468750 State license 1896 804.8468750 State license 1897 804.8668750 State license 1897 804.868750 State license 1898 804.85625 804.86250 Interoperability 1898 804.8593750 Interoperability 1898 804.8593750 State license 1899 804.866625 804.86250 Interoperability 1898 804.8593750 State license 1899 804.865625 804.86875 State license 1899 804.866625 804.86250 Interoperability 1898 804.8593750 State license 1899 804.8666250 804.86250 Interoperability 1898 804.8593750 State license 1899 804.8666250 804.86250 Interoperability 1898 804.8593750 State license 1899 804.8666250 804.86250 Interoperability 1898 804.8593750 State license 1899 804.866250 804.86250 Interoperability 1898 804.8593750 State license 1899 804.866250 804.86250 Interoperability 1898 804.866250 804.86250 Interoperability 1898 804.866250 804.86250 Interoperability 1898 804.8693750 State license 1899 804.866250 804.86250 Interoperability 1898 804.866250 Interoperability 1898 804.866250 804.86250 Interoperability 1898 804.866250 Interoperability 1898 804.866250 804.86250 Inter	933	774.828125	774.83125	774.83750	State license	1893	804.8281250	804.83125	804.83750	State license
1896 804.8468750 State license 1896 804.8468750 State license 1896 804.8468750 State license 1897 774.853125 774.853125 774.85625 774.86525 774.86525 774.86525 774.86525 774.86525 774.866875 Interoperability 1898 804.8593750 Interoperability 1898 804.8656250 804.86875 General Use - Floating Allotment 1900 804.8718750 General Use - Floating Allotment 1900 804.8718750 General Use - Floating Allotment 1900 804.8718750 General Use - Floating Allotment 1901 804.8781250 804.88125 804.88750 General Use 1901 804.8781250 804.88750 General Use 1902 804.8843750 General Use 1902 804.8843750 General Use 1903 804.8906250 804.99375 General Use 1904 804.8968750 General Use 1904 804.8968750 General Use 1905 804.9031250 804.91250 General Use 1906 804.9031250 804.91250 General Use 1906 804.903750 General Use 1906 804.903750 General Use 1908 804.9218750 General U	934	774.834375			State license	1894	804.8343750			State license
937 774.853125 774.85625 774.86250 Interoperability 1897 804.8531250 804.85625 804.86250 Interoperability 1898 804.8531250 804.85625 804.86250 Interoperability 1898 804.8593750 Interoperability 1899 804.856250 804.86875 General Use - Floating Allotment 1899 804.856250 804.86875 General Use - Floating Allotment 1899 804.856250 804.86875 General Use - Floating Allotment 1900 804.8718750 General Use - Floating Allotment 1900 804.9006250 804.9006250 804.91250 General Use - Floating Allotment 1900 804.9006250 804.9006250 804.91250 General Use 1900 804.9006250 804.9006250 804.91250 General Use 1900 804.9006250 804.918750 General Use 1900 804.9218750 General Us	935	774.840625	774.84375		State license	1895	804.8406250	804.84375		State license
1898 804.8593750	936	774.846875			State license	1896	804.8468750			State license
939 774.865625 774.86875 General Use - Floating Allotment 1899 804.8656250 804.86875 General Use - Floating Allotment 1900 804.8718750 General Use - Floating Allotment 1900 804.8718750 General Use - Floating Allotment 1901 804.8718750 General Use - Floating Allotment 1901 804.8718750 General Use 1901 804.8781250 804.88125 804.88750 General Use 1902 804.8843750 General Use 1903 804.8906250 804.89375 General Use 1904 804.8968750 General Use 1904 804.8968750 General Use 1904 804.906250 804.90625 804.91250 General Use 1905 804.903750 General Use 1906 804.903750 General Use 1907 804.9156250 804.91875 General Use 1908 804.9218750 General Use 1908 804.9218750 General Use 1909 804.9218750 General Use 1909 804.9218750 General Use 1909 804.9218750 General Use 1909 804.9343750 Iow power 1910 804.9343750 Iow power 1911 804.9468750 Iow power 1912 804.9468750 Iow power 1912 804.9468750 Iow power 1913 804.9531250 804.96250 804.96250 Iow power 1913 804.9531250 804.95625 804.96250 Iow power 1915 804.9531250 804.95625 804.96250 Iow power 1915 804.9531250 804.95625 804.96250 Iow power 1915 804.9531250 804.956250 Iow power 1915 804.95501250 Iow power 1915 804.95501250 Iow power 1	937	774.853125	774.85625	774.86250	Interoperability	1897	804.8531250	804.85625	804.86250	Interoperability
1999 174.080625 174.98075 Allotment 1899 804.8036250 804.80875 General Use Floating Allotment 1900 804.8718750 General Use Floating Allotment 1901 804.8781250 804.88125 804.88750 General Use Floating Allotment 1901 804.8781250 804.88125 804.88750 General Use Floating Allotment 1902 804.88125 804.88125 804.88750 General Use Floating Allotment 1902 804.88125 804.88125 804.88750 General Use Floating Allotment 1902 804.8843750 General Use Floating Allotment 1903 804.8906250 804.88125 804.88750 General Use Floating Allotment 1904 804.8968750 General Use Floating Allotment 1905 804.89375 General Use Floating Allotment 1906 804.9031250 804.90625 804.91250 General Use Floating Allotment 1906 804.9031250 804.90625 804.91250 General Use Floating Allotment 1907 804.9166250 804.91250 General Use Floating Allotment 1908 804.91875 General Use Floating Allotment 1908 1908 1908	938	774.859375			Interoperability	1898	804.8593750			Interoperability
1900 174.871675 1900 1901 1902 1902 1902 1902 1902 1902 1902 1902 1902 1903 1904.89125 1903 1904.89125 1903 1904.89125 1903 1904.89125 1903 1904.89125 1904.99125 1904.89125 1904.99125 1904.89125 1904.99125 1	939	774.865625	774.86875		•	1899	804.8656250	804.86875		
942 774.884375 General Use 1902 804.8843750 General Use 943 774.890625 774.89375 General Use 1903 804.8906250 804.89375 General Use 944 774.896875 General Use 1904 804.8968750 General Use 945 774.903125 774.91250 General Use 1905 804.9031250 804.91250 General Use 946 774.909375 General Use 1906 804.903750 General Use 947 774.915625 774.91875 General Use 1907 804.9156250 804.91875 General Use 948 774.921875 General Use 1908 804.9218750 General Use 949 774.928125 774.93750 low power 1909 804.9281250 804.93750 low power 950 774.934375 low power 1910 804.9343750 low power 951 774.940625 774.94375 low power 1911 804.9468750 low power 953 77	940	774.871875			•	1900	804.8718750			
943 774.890625 774.89375 General Use 1903 804.8906250 804.89375 General Use 944 774.896875 General Use 1904 804.8968750 General Use 945 774.903125 774.91250 General Use 1905 804.9031250 804.91250 General Use 946 774.909375 General Use 1906 804.9093750 General Use 947 774.915625 774.91875 General Use 1907 804.9156250 804.91875 General Use 948 774.921875 General Use 1908 804.9218750 General Use 949 774.928125 774.93750 low power 1909 804.9218750 804.93750 low power 950 774.934375 low power 1910 804.9343750 low power low power 951 774.940625 774.94375 low power 1911 804.9468750 low power 952 774.946875 low power 1912 804.9468750 low power <td< td=""><td>941</td><td>774.878125</td><td>774.88125</td><td>774.88750</td><td>General Use</td><td>1901</td><td>804.8781250</td><td>804.88125</td><td>804.88750</td><td>General Use</td></td<>	941	774.878125	774.88125	774.88750	General Use	1901	804.8781250	804.88125	804.88750	General Use
944 774.896875 General Use 1904 804.8968750 General Use 945 774.903125 774.90625 774.91250 General Use 1905 804.9031250 804.91250 General Use 946 774.909375 General Use 1906 804.9093750 General Use 947 774.915625 774.91875 General Use 1907 804.9156250 804.91875 General Use 948 774.921875 General Use 1908 804.9218750 General Use 949 774.928125 774.93125 774.93750 low power 1909 804.9281250 804.93125 804.93750 low power 950 774.934375 low power 1910 804.9343750 low power low power 952 774.946875 low power 1912 804.9468750 low power 953 774.95625 774.96250 low power 1913 804.9531250 804.96250 low power	942	774.884375			General Use	1902	804.8843750			General Use
945 774.903125 774.90625 774.91250 General Use 1905 804.9031250 804.90625 804.91250 General Use 946 774.909375 General Use 1906 804.9093750 General Use 947 774.915625 774.91875 General Use 1907 804.9156250 804.91875 General Use 948 774.921875 General Use 1908 804.9218750 General Use 949 774.928125 774.93750 low power 1909 804.9281250 804.93125 804.93750 low power 950 774.934375 low power 1910 804.9343750 low power low power 951 774.946875 low power 1911 804.9468750 low power 952 774.946875 low power 1912 804.9468750 low power 953 774.95625 774.96250 low power 1913 804.95625 804.96250 low power	943	774.890625	774.89375		General Use	1903	804.8906250	804.89375		General Use
946 774.909375 General Use 1906 804.9093750 General Use 947 774.915625 774.91875 General Use 1907 804.9156250 804.91875 General Use 948 774.921875 General Use 1908 804.9218750 General Use 949 774.928125 774.93125 774.93750 Iow power 1909 804.9281250 804.93125 804.93750 Iow power 950 774.934375 Iow power 1910 804.9343750 Iow power Iow power 951 774.940625 774.94375 Iow power 1911 804.9468750 804.94375 Iow power 952 774.946875 Iow power 1912 804.9468750 Iow power 953 774.95625 774.96250 Iow power 1913 804.9531250 804.95625 804.96250 Iow power	944	774.896875			General Use	1904	804.8968750			General Use
947 774.915625 774.91875 General Use 1907 804.9156250 804.91875 General Use 948 774.921875 General Use 1908 804.9218750 General Use 949 774.928125 774.93125 774.93750 low power 1909 804.9281250 804.93125 804.93750 low power 950 774.934375 low power 1910 804.9343750 low power low power 951 774.940625 774.94375 low power 1911 804.9406250 804.94375 low power 952 774.946875 low power 1912 804.9468750 low power 953 774.95625 774.96250 low power 1913 804.9531250 804.95625 804.96250 low power	945	774.903125	774.90625	774.91250	General Use	1905	804.9031250	804.90625	804.91250	General Use
948 774.921875 General Use 1908 804.9218750 General Use 949 774.928125 774.93125 774.93750 low power 1909 804.9281250 804.93125 804.93750 low power 950 774.934375 low power 1910 804.9343750 low power low power 951 774.940625 774.94375 low power 1911 804.9406250 804.94375 low power 952 774.946875 low power 1912 804.9468750 low power 953 774.95625 774.96250 low power 1913 804.9531250 804.95625 804.96250 low power	946	774.909375			General Use	1906	804.9093750			General Use
949 774.928125 774.93125 774.93750 low power 1909 804.9281250 804.93125 804.93750 low power 950 774.934375 low power 1910 804.9343750 low power low power 951 774.940625 774.94375 low power 1911 804.9406250 804.94375 low power 952 774.946875 low power 1912 804.9468750 low power 953 774.953125 774.95625 774.96250 low power 1913 804.9531250 804.95625 804.96250 low power	947	774.915625	774.91875		General Use	1907	804.9156250	804.91875		General Use
950 774.934375 low power 1910 804.9343750 low power 951 774.940625 774.94375 low power 1911 804.9406250 804.94375 low power 952 774.946875 low power 1912 804.9468750 low power 953 774.953125 774.95625 774.96250 low power 1913 804.9531250 804.95625 804.96250 low power	948	774.921875			General Use	1908	804.9218750			General Use
951 774.940625 774.94375 low power 1911 804.9406250 804.94375 low power 952 774.946875 low power 1912 804.9468750 low power 953 774.953125 774.95625 774.96250 low power 1913 804.9531250 804.95625 804.96250 low power	949	774.928125	774.93125	774.93750	low power	1909	804.9281250	804.93125	804.93750	low power
952 774.946875 low power 1912 804.9468750 low power 953 774.953125 774.95625 774.96250 low power 1913 804.9531250 804.95625 804.96250 low power	950	774.934375			low power	1910	804.9343750			low power
953 774.953125 774.95625 774.96250 low power 1913 804.9531250 804.95625 804.96250 low power	951	774.940625	774.94375		low power	1911	804.9406250	804.94375		low power
	952	774.946875			low power	1912	804.9468750			low power
954 774.959375 low power 1914 804.9593750 low power	953	774.953125	774.95625	774.96250	low power	1913	804.9531250	804.95625	804.96250	low power
	954	774.959375			low power	1914	804.9593750			low power

955	774.965625	774.96875		low power	1915	804.9656250	804.96875		low power
956	774.971875			low power	1916	804.9718750			low power
957	774.978125	774.98125	774.98750	low power	1917	804.9781250	804.98125	804.98750	low power
958	774.984375			low power	1918	804.9843750			low power
959	774.990625	774.99375		low power	1919	804.9906250	804.99375		low power
960	774.996875			low power	1920	804.9968750			low power